### www.meniteringtimes.cem

Scanning - Shortwave - Ham Radio - Equipment Internet Streaming - Computers - Antique Radio



0 9 9 5 H

Blue Angels

S Ja

Volume 32, No. 3 March 2013 U.S. \$6.95 Can. \$6.95 Printed in the United States



### In this issue:

- Tune in to Air Show Action
- ATC Radio: Untangling the Mysteries

U.S.NAVY

U.S.NAVY

• Riding a Stratotanker with the Blue Angels



### Your Source for Radio Scanners, **Receivers**, Accessories, and Publications

Grove means service. You won't find better customer service anywhere. BUY TODAY!

Established in 1979 by well-known communications expert Bob Grove, Grove Enterprises has become a world leader in radio monitoring equipment, accessories, and publications.

If you decide you don't like a product, Grove Enterprises doesn't penalize you for it. There is NO restocking fee so long as you call our toll free number for a return authorization within fifteen days of shipment and the item is returned in new condition. Once the item is received we will give you credit toward another item or issue a full refund (less shipping charges). Software cannot be returned if opened.

That's it! No hassle! No negotiations! Just call 1-800-438-8155 and our friendly staff will assist you with a return authorization number.



Shipping/H Charges (UP	_
Total	Shipping
Order	Charges
\$1-\$19.99	\$7.95
\$20-\$99.99	\$17.95
\$100-\$399.99	\$19.95
\$400-\$899.99	\$22.95
\$900-\$1499.99	\$25.95
\$1500-\$1999.99	\$26.95
\$2000-\$2499.99	\$28.95
\$2500+	\$32.95



Grove Enterprises, Inc. - www.grove-ent.com (800) 438-8155; (828) 837-9200; fax: (828) 837-2216 7540 Hwy 64 W; Brasstown, NC 28902 - email: order@grove-ent.com

ALINCO DJ-X7T DJ-X11T	SCN 3 SCN24	\$179.95 \$319.95	
<b>GRE</b> PSR-100 PSR-120	SCN16 SCN25	\$79.95 \$89.95	
UNIDEN BC125AT BCT15X BCD996XT BCD396XT BCD346XT HomePatrol-1 BC355N BC95XLT	SCN58 SCN31 SCN21 SCN53 SCN45 SCN55 DS-BC355 DS-BC95XLT	\$129.95 \$209.95 \$449.95 \$449.95 \$199.95 \$489.95 \$99.95 \$99.95	
ICOM R6 R20	SCN54 SCN 20	\$199.95 \$539.95	
AOR AR8200111B	SCN51 \$72	9.95	
RAMSEY ABM1 Air	Band Monitor	SCN05 \$149.95	
ANTENNAS & C/ AOR DA3000 Wideband Diamond D3000N Wide AOR DA5000 UHF Disco Grove Hidden Flex-tenno	Discone band Discone ne	ANT11 \$119.95 ANT70 \$119.95 ANT72 \$389.95 ANT49 \$19.95	

	AOR DA3000 Wideband Discone	ANIII	\$119.95	
	Diamond D3000N Wideband Discone	ANT70	\$119.95	
	AOR DA5000 UHF Discone	ANT72	\$389.95	
	Grove Hidden Flex-tenna	ANT49	\$19.95	
	Austin Condor	ANT 14	\$34.95	
	Grove Scanner Beam III	ANT 03	\$69.95	
	Procomm CD144M/BN mag mount antenna	ANT50	\$19.95	
	OMNI II Scanner	ANT 5	\$29.95	
	WiNRADiO AX-71C Discone	ANT01	\$89.95	
	WiNRADiO AX-37A Wide-band Log Periodic	ANT28	\$389.95	
	WiNRADiO AX-37AM Wide-band Log Periodic	ANT29	\$499.95	
	WiNRADIO AX-07B flexible VHF/UHF	ANT47	\$27.95	
	WiNRADiO AX-91M magnetic antenna base	ANT48	\$27.95	
	Icom AH-8000 Wide-coverage Discone	ANT54	\$269.95	
	Grove Flex-tenna HVU	ANT45	\$14.95	
	Grove Flex-tenna VU	ANT46	\$9.95	
	Professional Wideband Discone	ANT 9	\$99.95	
	Scantenna + 50' coax	ANT 7	\$49.95	
	Super-M Ultra Base Station	ANT61MBS	\$189.95	
	Super-M Ultra Mobile antenna w/NMO mount	ANT61NMO	\$109.95	
	Super-M Ultra Mobile mag mount	ANT61	\$124.95	
	Super-M Multiband base antenna	ANT10MBS	\$99.95	
	Super-M Mobile antennna w/ NMO mount	ANT10NMO	\$79.95	
	AOR DA3200 ultra wideband discone antenna	ANT 62	\$209.95	
	AOR MA500 Wide Range	ANT 12	\$119.95	
	AOR SA7000 super-wide receiving	ANT 39	\$269.95	
	WiNRADiO WR-AX-31C Log-Periodic Antenna	ANT 58	\$189.95	
	WiNRADiO AX-24B discone antenna	ANT 63	\$319.95	
	Grove Universal Telescoping Whip	ANT 6	\$14.95	
	Diamond HT/Receiving & Scanner antenna	ANT 64	\$21.95	
	Super-M Superior Mobile Antenna	ANT 10	\$94.95	
	Create CLP51301N Log-Periodic Antenna	ANT 16	\$469.95	
	Create CLP51302N Log-Periodic Antenna	ANT 17	\$339.95	
	Diamond SRH77CA HT/Receiving & Scanner Ant	ANT67	\$21.95	
	25' of RG-6U cable	CBL25	\$14.95	
	50' of RG-6U cable	CBL 50	\$19.95	
	100' of RG-6U cable	CBL 100	\$24.95	
1	AISCELLANEOUS ACCESSORII	2		
	UNIDEN UA-72 DC CORD	DCC 19	\$19.95	
	Universal Cigarette Adaptor	DCC 3	\$12.95	
	Ramsey Broadband Preamp	PRE 2	\$59.95	
	Scancat-Lite Plus	SFT 19	\$29.95	
	PAR VHF Intermod Filter 152MHz	FTR 152DS	\$69.95	
	PAR VHF Intermod Filter 152/012	FTR 158DS	\$69.95	
	PAR VHF Intermod Filter 462MHz	FTR 462DS	\$69.95	
	FM Trap Filter 88-108MHz	FTR-FMDS	\$69.95 \$69.95	
	PAR NOAA Weather Filter 162 MHz		307.70 \$60.05	

PAR NOAA Weather Filter 162 MHz

Noise Cancelling Mobile Speaker DC Cord for Uniden Hp1

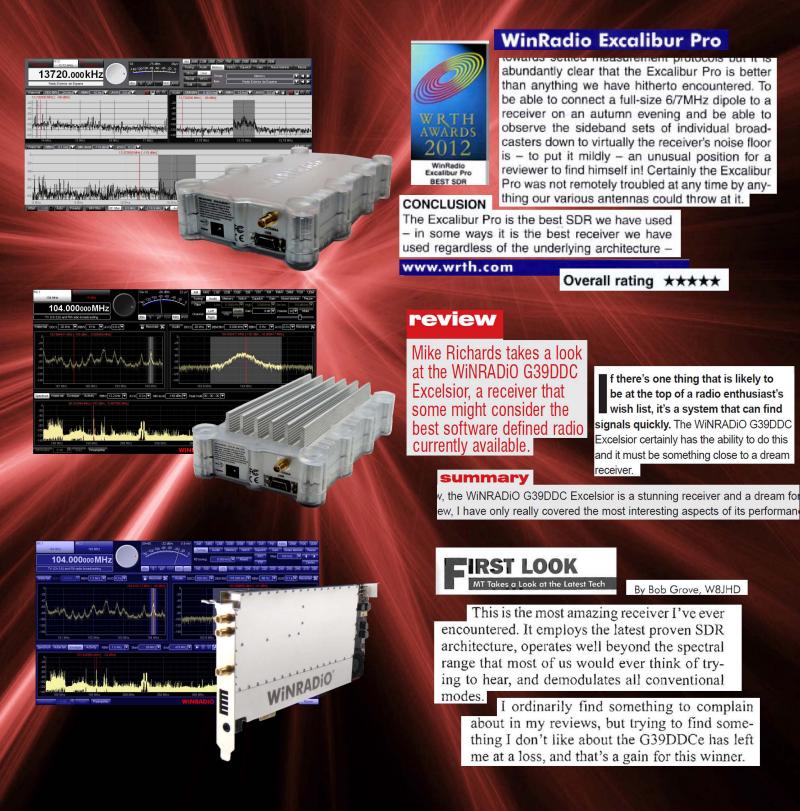
**GRE** Superamplifier

**FTR 162DS** 

PRE 1

SPK 7 DCC09

# With a WiNRADiO receiver you are always onto a winner. And now you can also win\* one.



\* Yes, this does mean get one for free. Go to this web page for details:

## www.winradio.com/mt

WiNRADiO by RADIXON : Great receivers ahead of their time.™





### 2013 Air Show Guide.. 8 **By Larry Van Horn N5FPW MT** Assistant Editor and **Milcom Specialist**

Every year, from March through November, millions of people hit the road to watch the excitement and thrills as military and civilian aero teams put their high performance aircraft through their paces to entertain the crowds and perform at air shows all over the world.

Anyone who has attended one of these events will tell you it is thrilling to watch the closequarter flying of the Blue Angels delta formation or the hair-splitting maneuvers of the Thunderbird opposing solos. But, you can add to the visual experience by monitoring the performing teams' radio communications. With a radio scanner in hand you will experience a whole new perspective of the show that few attendees will ever experience - pilot audio from the aircraft cockpit.

To indulge in monitoring the air show experience you need a current and well researched list of frequencies that the various performers may use during their performance. That requirement is the reason this feature is presented every year in March in the pages of Monitoring Times.

#### On Our Cover

Kevin Burke took this month's cover photo somewhere over the U.S. East Coast through the window of a KC-135 Stratotanker. He used a Canon 60D camera with a Canon 55-250 mm telephoto zoom lens, a 1/200 shutter speed and f8 aperture.

### Riding a Stratotanker with the Blue Angels......10

**Bv Kevin Burke** 

Last year Kevin Burke caught a ride with a Thunderbirds mid-air re-fueling mission. This year he hitches a ride on a New Hampshire Air National Guard KC-135 Stratotanker for a rendezvous with the Navy's Blue Angels over the skies of Charleston, South Carolina. The famed air demonstration team is on their way from their base at Naval Air Station Pensacola



to the annual Boston-Portsmouth Air Show in Massachusetts.

Kevin makes great use of the opportunity and takes some superb photos, one of which is on this month's cover. Kevin also tells how you can monitor air show participants enroute and how he takes those great photos from the ground and in the air.

### New York Air Show 2013.....

By Brian and Jo Marie Topolski

Two air show and air monitor veterans Brian and Jo Marie Topolski detail their activities at two of the most popular air shows in the U.S. right on the doorstep of the Big Apple. They tell you where to listen and where to set up your listening post for maximum monitoring and photo opportunities. They also had the chance to photograph a bird seldom found in captivity, let alone in the air: the



Photo by Brian and Jo Marie Topolsk

restored B-29 Superfortress bomber "FiFi" during a rare air show visit.

### Air Traffic Control – Untangling the Mysteries..... 14

By Buddy Sohl KC4WQ

Having spent 25 years in the tower as an Air Traffic Controller, Buddy knows the ins and outs of ATC radio communications. There's an art to issuing concise directions to aircraft coming and going through the airspace of any good sized airport. These comms can sound a bit mysterious to the casual listener. In this article Buddy explains the roles of the many voices you'll hear when you monitor the Air Band where you live.



### S

### WiNRADiO G33EM Marine Receiver .....

**Bv Bob Grove W8JHD** 

Bob takes a close look at a specialty receiver from WiNRADiO, the G33EM marine receiver, designed for marine monitoring applications and loaded with extras, such as factory installed presets for DSC (Digital Selective Calling), NAVTEX, HF FAX, TELEX, and marine distress frequencies that may be modified by the user as desired.



As with other WiNRADiO products, this receiver also features a spectrum analyzer and versatile built-in digital recorder.

# AR6000 Professional Grade 40 kHz ~ 6 GHz Wide Range Receiver

# Continuous Coverage <u> That Goes Far Beyond!</u>



**The AR6000** delivers continuous tuning from 40 kilohertz to 6 gigahertz in a wide variety of modes for professional monitoring performance that's nothing short of amazing in terms of accuracy, sensitivity and speed. Standard modes include AM, FM, WFM, FM Stereo, USB, LSB and CW. An optional module can add the capability to receive APCO25 digital communications plus an optional I/Q output can be added to capture up to one megahertz of bandwidth onto a storage device for later listening or signal analysis.

Designed for the monitoring or technical service professional, there are no interruptions in the AR6000's tuning range. With exceptional tuning accuracy and sensitivity throughout its tuning range, the AR6000 begins at the floor of the radio spectrum and continues up through microwave frequencies so it can be used for land-based or satellite communications. It works as a measuring receiver for those seeking a reliable frequency and signal strength standard. To support its broad spectrum, the AR6000 has two antenna ports, with the added capability of an optional remote antenna selector from the front panel of the receiver.

With its popular analog signal strength meter and large easy-to-read digital spectrum display, the AR6000 is destined to become the new choice of federal, state and local law enforcement agencies, the military, emergency managers, diplomatic service, lab technicians, news-gathering operations and security professionals.



The Serious Choice in Advanced Technology Receivers **AOR U.S.A., Inc.** 20655 S. Western Ave., Suite 112 Torrance, CA 90501, USA Tel: 310-787-8615 Fax: 310-787-8619 info@aorusa.com • www.aorusa.com



Continuously amazing, the AR6000 professional grade receiver features:

Now tunes

to 6 GHz

- 40 kHz ~ 6 GHz coverage with no interruptions
- Multimode AM, FM, WFM, FM Stereo, USB, LSB and CW
- Tuning steps of 1 Hz up to 3.15 GHz; 2 Hz from 3.15 ~ 6 GHz
- Receiver is programmable and manageable through a USB computer interface
- Up to 2,000 alphanumeric memory channels
- Analog S-meter, large tuning dial, front panel power, volume & squelch controls
- Direct frequency input
- Fast Fourier Transform algorithms
- An SD memory card port can be used to store recorded audio
- Two selectable antenna input ports plus optional remote antenna selector

# Add to the capabilities of the AR6000 with:

- Optional APCO-25 decoder
- Optional interface unit enables remote control via the internet
- Optional I/Q output port allows capture of up to 1 MHz onto a computer hard drive or external storage device

Available in the US only to qualified purchasers with documentation. Specifications subject to change without notice or obligation.



MONITORING TIMES (ISSN: 0889-5341; Publishers Mail Agreement #1253492) is published monthly by Grove Enterprises, Inc., Brasstown, North Carolina, USA.

Copyright © 2013 Grove Enterprises, Inc. Periodicals postage paid at Brasstown, NC, and additional mailing offices. Short excerpts may be reprinted with appropriate credit. Complete articles may not be reproduced without permission.

Address:	7540 Highway 64 West,
	Brasstown, NC 28902-0098
Telephone:	(828) 837-9200
Fax:	(828) 837-2216 (24 hours)
Internet Address:	www.grove-ent.com or
	www.monitoringtimes.com
Editorial e-mail:	editor@monitoringtimes.com
Subscriptions:	order@grove-ent.com

Subscription Rates: \$19.95 MTXpress; \$32.95 in US; \$42.95 Canada; and \$58.95 foreign elsewhere, US funds. Label indicates number of issues left. Renewal notice is cover sheet 3 months before expiration. Subscribe at **www.monitoringtimes.com**.

### WRITE FOR MONITORING TIMES:

Learn how at www.monitoringtimes.com/ html/write\_for\_mt.html or write to editor@monitoringtimes.com

Postmaster:

Send address changes to *Monitoring Times*, 7540 Highway 64 West, Brasstown, NC 28902-0098.

### Disclaimer:

While *Monitoring Times* makes an effort to ensure the information it publishes is accurate, it cannot be held liable for the contents. The reader assumes any risk for performing modification or construction projects published in *Monitoring Times*. Opinion or conclusions expressed are not necessarily the view of *Monitoring Times* or Grove Enterprises. Unsolicited manuscripts are accepted. SASE if material is to be returned.

Subscription Questions? belinda@grove-ent.com

> Owners Bob and Judy Grove judy@grove-ent.com

**Publisher** Bob Grove, W8JHD bobgrove@monitoringtimes.com

Managing Editor Ken Reitz, KS4ZR editor@monitoringtimes.com

Assistant and Reviews Editor Larry Van Horn, N5FPW larryvanhorn@monitoringtimes.com

> Editor Emeritus Rachel Baughn, KE4OPD

> > Art Director Bill Grove

Advertising Services Larry Van Horn, N5FPW (828) 837-9200 advertising@monitoringtimes.com

### TABLE OF CONTENTS

### 

Tracking RF Radiation; Better audio for your smartphone; Basket weave antenna dimensions; UE Smart Radio vs Sangean WFR-28; Who Cares?

Communications ......7

Radio Liberty in Turmoil; ARRL approves 5 school grants; FCC: Telcos to blame for Derecho storm 911 outages; 5 GHz to be new home for WiFi; Battle of OTA-TV numbers; Pirate radio station jams car locks

### Scanning Report ......16 By Dan Veeneman

Monitoring Southeast Louisiana

Why have a 1:1 balun?; Beverage antenna and noise; How fast do electrons flow in a wire?; A cure for 800 MHz signal flutter; LF/HF longwire; Are D-STAR and WIRES the same?; Lead-acid battery resistance; Expensive vs inexpensive discone antenna; VG-2 and VG-3 undetectability in auto radar detectors.

Utility World ......20 By Hugh Stegman NV6H In the Air Means On the Air

Digital Digest......23 By Mike Chace Another Mystery ALE Network

. .. . .

On the Ham Bands......24 By Kirk Kleinschmidt NT0Z Hilltopping: Outdoor DX Fun at "Towering" Heights!

**QSL Report .....29** By Gayle Van Horn W4GVH Why use a Prepared QSL Card ?

# 

Radio Restorations50
By Marc Ellis N9EWJ
The S-38D Alignment Hits a Snag
Antenna Topics

By Dan Farber ACOLW Getting Carried Array: How Multiple Elements Pump Up the Volume

Amateur Radio Astronomy ......54 By Stan Nelson KB5VL Join the FUNcube fun!

Globalnet ......58 By Loyd Van Horn W4LVH Puerto Rico: A State of Streaming

2013 World Radio TV Handbook; CD "2013 Super Frequency List"; Sangean stereo headphone; Etón Solarlink FR600B; Icom R-2500 Dual Watch, Digital Mode, Diversity Black Box Receiver; Book, "The Care and Feeding of Transmission Lines"; Book, "Antenna Modeling for Beginners."

You may contact any *MT* staff writer by email by combining their **first and last name** @ **monitoringtimes.com.** By postal mail, you may write them in care of *MT* Headquarters in Brasstown. Please enclose a self-adressed, stamped envelope if you wish the columnist to reply.

# **FULL COLOR!**



Every issue is delivered right to your computer every month. No need to wait for the Post Office any longer!

**AST DELIVERY** 

If you want a hard copy of any or all of the issue, you can print it in high-resolution right to your own printer. It's even in full-color! (if you have a color-capable printer)

### EORD/

**INSTANT SEARCHES THROUGH THE ENTIRE MAGAZINE!** 

Monitoring

Only **\$19.95** per year or only **\$11** in addition to our print subscription.

Every month Monitoring Times brings you informative articles written by experienced hams and other radio experts to help you sharpen your listening skills - The latest frequency information, loggings of activity, in-depth reviews of radio equipment and accessories, background stories and schedules of international radio broadcasters, internet radio, amateur radio, and even antique radio.

Jully digital

ENTIRE LIBRARY

**ON ONE DEVICE!** 

ratio entire other

**6** Month Subscription **US 2nd Class: \$17.95 US 1st Class: \$32.95** Canada Air: \$35.95

**1 Year Subscription US 2nd Class: \$32.95 US 1st Class: \$59.95** Canada Air: \$69.95

2 Year Subscription **US 2nd Class: \$59.95** US 1st Class: \$119.00 Canada Air: \$125.95

**3 Year Subscription** US 2nd Class: \$89.95 US 1st Class: \$179.95 Canada Air: \$189.95

Canada Surface: \$22.95 Canada Surface: \$42.95 Canada Surface: \$79.95 Canada Surface: \$119.95

# www.arove-ent.com 800-438-8155 order@arove-ent.com

Mention code MTMAR13 and as a thank you, you will get 15 ISSUES of MTXpress or 13 issues of MT Print Edition for the same price as a one-year subscription!



### to the editors editor@monitoringtimes.com

### **Tracking RF Radiation**

Richard Johnson K1YZY, Harwich, Massachusetts writes:

"I wish to thank you for the article 'Tracking RF Radiation' (January 2013). I think it was a very fair treatment of the subject. We all need to keep aware of the latest research and findings. Keep up the good work. P.S. I shall stay with 100 watts maximum power on my ham rigs...and keep that cell phone somewhere else."

### Better Audio for your Smartphone. And, it's Portable!

Longtime reader Donald Strumpf, who lives near Philadelphia, Pennsylvania, responds to Ken Reitz's *Beginner's Corner* column in the January issue of *MT* regarding "Wireless Scanning" which looks at various ways to listen to scanners via an off-the-shelf portable/wireless arrangement. Donald found an inexpensive way to listen to better Internet radio audio from his smartphone.

"I already had an Android® smartphone and could listen to Internet radio on it via the TuneIn app (http://tunein.com/mobile/android). But the speaker in the smartphone is tiny and sounds tinny. I particularly like classical music and you need a good speaker for listening to that genre. To the rescue was a Memorex MW550 wireless speaker. It works with Bluetooth® as does my smartphone. After pairing the two (real easy), I can listen to the Internet radio stations on the Memorex speaker system and it sounds quite good.

"It works with AC and/or batteries so it's quite portable, and you can use the smartphone like a remote. To save airtime costs, I usually run it on WiFi at home and at my office. Oh, did I forget to mention that I picked up the Memorex off the clearance table at Staples for \$48? It's listed on the Internet for more but with a little looking around I'm sure it can be picked up for less than the listed price (\$70). See link below for details on the Memorex. www.staples.com/Memorex-MW550-Wireless-Speaker/product\_954181

"My desktop didn't have Bluetooth capability so I picked up a small USB device that gave my desktop that ability (\$15 at Micro Center which I got on clearance for \$12). It's an IoGear brand and works well on Microsoft XP. Now I can run the Memorex from the desktop up to 30 feet away



Memorex MW550 Bluetooth wireless speaker. (Courtesy: Staples.com)

from each other.

"The main advantage is that I can get more Internet stations on the desktop than I can on the smartphone. The main disadvantage is that I have to walk 30 feet to the desktop to change stations. Again, the smartphone works as a remote and it is usually in my pocket so I can change stations easily with it. By the way, the TuneIn app picks up my local HD stations (as well as great U.S. and international broadcast stations). It's hard to find an inexpensive radio to use at home that picks up HD. TuneIn does include some government frequencies so you can use this combo as a scanner (though very limited). P.S. I liked the Memorex so much that I went back to Staples and got the last one on clearance sale for \$48. Now I have one for my home and one for my office."

### **Basket Weave Antenna Dimensions**

Roger Bury KC7OM from Lebanon, Oregon writes to VHF/UHF Antenna columnist Kent Britain WA5VJB:

"Do you have the dimensions of the Basket Weave Antenna you mentioned in your *Antenna Topics* article in the January 2013 issue of *Monitoring Times?* I would like to try and build one for an old AM receiver I have."



Vintage basket weave antenna. (Courtesy: Kent Britain)

### Kent Britain replies:

I've been looking for one to photograph for well over a year and saw that one at a flea market near Austin, Texas. The owner was kind enough to let me take photos. As with most of these radios, the back was compressed sawdust, so about 12 x 6 inches. I think the politically correct term is now Engineered Lumber. Looks like about 50 turns. About the only way to properly tune it will be to build one and tune in a good strong local station. If the station at 1000 kHz comes out 900 kHz, add a few more turns. If it comes out 1100 kHz or higher, take off some turns. Good luck with your project!

### **UE Smart Radio vs Sangean WFR-28**

James writes to Ken Reitz via email:

I read your *Beginner's Corner* article in the January issue of *Monitoring Times* titled, "Product Recommendations Update," and I am trying to decide between buying a Logitech UE Smart Radio and a Sangean WFR-28 Wi-Fi Radio. I was leaning towards the Sangean because it takes regular batteries. Which one would you suggest and why? This column is open to your considered comments. Opinions expressed here are not necessarily those of Monitoring Times. Your letters may be edited or shortened for clarity and length. Please mail to Letters to the Editor, 7540 Hwy 64 West, Brasstown, NC 28902 or email editor@monitoringtimes.com

Happy monitoring! Ken Reitz, Editor

Of course the Sangean model gets the nod on price, but let's look at the features a little closer. The Smart Radio has a built-in charger and includes a battery pack which is good for hundreds of charges, the Sangean has you buying batteries and managing them with a separate charger or using non-reusable batteries: extra expenses not in the purchase price. Even on Amazon the Sangean price is \$120 but with batteries it soars to \$147, just \$33 less than the Smart Radio which includes its own battery pack. Then there's shipping. Unless you're an Amazon Prime customer that'll be extra. No shipping charge for the Smart Radio direct from Logitech. Edge here to the Smart Radio.

The Sangean screen is monochrome LCD multi-line text, the Smart Radio has a full color display which can show album art, etc. Edge here to the Smart Radio. Audio is a subjective issue. The Sangean has a single 3 inch speaker, the Smart Radio uses a 3/4" high-definition soft-dome tweeter and 3 inch high-power long-throw, woofer/ midrange speaker. The edge here is to the Smart Radio. You'll be surprised at the audio quality. I like that Logitech seems devoted to Squeezebox buyers even though the product is no longer made. That gives me confidence they'll do the same for Smart Radio customers in the future. – Editor

### Who Cares?

David Librizzi K4IZZ from Piedmont, South Carolina writes:

"I enjoyed the *Beginner's Corner* column in the February *Monitoring Times*. At risk of being 'the grammar police,' I am going to nit-pick on something in the article. On page 27 (under the sub-heading, 'Disappearance of OTA-TV'), there is a paragraph where the author wrote, 'The essential problem is that, by some estimates, only 11 percent of us watch OTA-TV exclusively. That means that 89 percent of Americans **could care less** about whether or not channel 6 teams up with channels 8 and 12 to transmit from one tower.' [my emphasis added]

"I hear that phrase 'could care less' all the time and wonder if those who say it realize that it means exactly the opposite of what they usually intend. If someone 'could care less,' it means that they *do* care, because they could still care less.

"The correct phrase is 'I couldn't care less,' meaning I could not care any less because my level of caring is already at rock bottom. Anyway, yes, I have a degree of OCD [Obsessive Compulsive Disorder] and too much time on my hands. I'm sure I have set myself up for your obvious reply to my nit-picking... that you really couldn't care less!"

As someone who spends his days reading and correcting the grammar and punctuation of others until my eyes are weary, I couldn't care more! No wait, I could care more! I'm thrilled that MT readers read what we write so carefully and care enough to write to us about it. I could care less, if you know what I mean, that you're one up on our normally crack proofreading crew, both of whom missed the error. – Editor



# COMMUNICATIONS

by Ken Reitz KS4ZR

Communications is compiled and edited by Ken Reitz KS4ZR (kenreitz@monitoringtimes.com) based on clippings and links provided by our readers. Many thanks to this month's fine reporters: Anonymous, Bob Grove, Norm Hill, Lynn Kelly, Steve Karnes, and Larry Van Horn.

### **RADIO LIBERTY IN TURMOIL**

An article in the Washington Post January 3 detailed the controversy around Radio Liberty, the independently operated radio voice active in eastern Europe since the Cold War which is funded through a federal grant overseen by the Broadcasting Board of Governors (BBG). According to the article, Radio Liberty opened a bureau in Moscow after the collapse of the Soviet Union and by 1992 obtained a medium wave license to operate in Moscow. By 2004 it had garnered more than 30 affiliated radio stations across the country which gave it access to Russia's biggest media markets. Thanks to a new Russian law prohibiting foreign ownership of such stations, which went into effect late last year, Radio Liberty was forced to downsize its Russian-based operations.

According to the article, Radio Liberty CEO Steven Korn, who had spent less than eighteen months in that job, resigned effective January 25.

Part of the controversy stems from the fact that some of the reporters fired in November of last year have since set up a web site critical of the changes at Radio Liberty (www. usgbroadcasts.com/bbgwatch). The group has asked for a congressional investigation into the closure of the station. Another part of the controversy stems from

BBG policy of switching funding to online programming and closing actual broadcast outlets.

### **ARRL APPROVES 5 SCHOOL GRANTS**

In early January the executive committee of the ARRL's Education and Technology Program (ETP) approved applications from five schools for grants totalling nearly \$7,000.

The schools include **Taft Middle School** (Cedar Rapids, Iowa) which will receive a basic VHF station for its high-altitude balloon program and participation in ARISS (Amateur Radio aboard the International Space

Station). Roosevelt Junior High School (Roosevelt, Utah) will also receive ARISS equipment. Mill Springs Academy (Alpharetta, Georgia) will use funds to promote student licensing and ARISS participation. Curtis

**A. Strange Elementary** (Kenosha, Wisconsin) will help students learn about basic electronics, microcontroller programming and the science of radio. At **Delcastle Technical High School** (Wilmington, Delaware) students will learn circuit board soldering and the science of radio.

The League's ETP has helped more than 500 schools and 600 teachers around the U.S. receive support in the form of grants for equipment, curriculum and resources, as well as teacher in-service training through the Teachers Institute on Wireless Technology. Applications for equipment and resource grants are accepted twice each year: May 1 and November 1. For more information and to find out how your local club can participate go here: www.arrl.org/ teachers-institute-on-wireless-technology.

### FCC: TELCOS TO BLAME FOR 911 DERECHO OUTAGES

In January the FCC released a comprehensive study of the derecho storm that hit Midwest and mid-Atlantic states last July killing 22 people and causing power outages for millions in the affected areas and resulting in 3.6 million people in six states losing partial or complete access to 911 services, some for a period of several days. The scathing report termed the outages "unacceptable" and noted, "The Bureau found that above and beyond any physical destruction by the derecho, 911 communications were disrupted in large part because of avoidable planning and system failures, including the lack of functional backup power, notably in central offices. Monitoring systems also failed, depriving communications providers of visibility into critical network functions. In most cases, the 911 and other problems could and would have been avoided if providers had followed industry best practices and available guidance.'

### **5 GHZ TO BE NEW HOME FOR WIFI**

FCC chairman Julius Genachowski thrilled the annual Geek-a-Thon, the January Consumer Electronics Show (CES) in Las Vegas, by announcing that their worries were over with the freeing up of 195 MHz of bandwidth in the 5 GHz band which could provide faster WiFi connectivity. Goofy-haircut hipsters might have been seen dancing with tassel-loafered sales execs while virtual cash registers rang like the trumpets of a new dawn, or at least a new dotcom bubble. Like all FCC proposals, the plan is fraught with issues; not the least of which is that the proposed bandwidth is already in use by federal and non-federal users.

The CES FCC press release noted, "In 2010, the Commission provided for operation of unlicensed devices in the unused spectrum between broadcast TV channels, called white spaces. Unlocking this valuable spectrum is opening the doors for new industries to arise, creating American jobs, and fueling new invest-

ment and innovation. In addition, as part of the effort to implement the world's first incentive auction, the FCC proposed to ensure that a significant amount of low-band unlicensed spectrum recovered from TV broadcasters will be available on a consistent, nationwide basis for the first time." We'll see.

### **BATTLE OF OTA-TV NUMBERS**

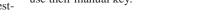
The TV ratings company Nielson, in an article in *TV Technology* online in early January, stated that Over-the-Air TV-only households were now down to nine percent of the total U.S. TV-watching universe. Down, they said, from 16 percent in 2003. But, the number conflicts with data from the National Association of Broadcasters (NAB), the nation's biggest broadcast lobby group, which six months earlier released its own survey showing the OTA-TV-only homes were at almost 18 percent, up nearly 3 percent from the previous year.

Bolstering the NAB survey is an article in the *Wall Street Journal* from one year ago titled, "OTA TV Catches Second Wind, Aided by Web." In that story OTA-TV antenna manufacturer Antennas Direct noted that their sales were soaring; expecting to double their sales from the previous year. The company reported selling 70,000 such antennas in January of last year alone. The WSJ article explained that "cord-cutting" households were saving an average of \$48 per month by switching to OTA-TV and signing up for Netflix.

### **PIRATE RADIO STATION JAMS CAR LOCKS**

A story that found its way into many news outlets, including the Florida *Sun-Sentinel*, on a slow news day in late December, detailed the distress suffered by jammed key-fob operated door locks on cars, particularly certain Lexus, BMW, Mercedes and Toyota models. Befuddled car owners, who had their cars towed to the dealer found that, once at the dealer, there was no problem. This had gone on for months and south Florida police were stumped.

It turns out that a pirate radio station operating on 104.7 MHz, and playing Caribbean music around the clock, had been installed on the roof of an eight-story bank building in the neighborhood where the jammed locks were occurring, one block from a local police station. Detectives, aided by field agents of the local FCC office in Miami, found the transmitter and antenna concealed under an air conditioning unit. During the four months of the lock jamming mystery, owners of affected vehicles were forced to read their owner's manual and learn how to (gasp!) use their manual key.





# A How-to Guide to Monitoring Air Shows 14th Annual MT Air Show Guide

By Larry Van Horn N5FPW, MT Assistant Editor and Milcom Specialist

very year, from March through November, millions of people hit the road to watch the excitement and thrills as military and civilian aero teams put their high performance aircraft through their paces to entertain the crowds and perform at air shows all over the world. Anyone who has attended one of these events will tell you it is thrilling to watch the close quarter flying of the Blue Angels delta formation or the hair splitting maneuvers of the Thunderbird opposing solos. But there is a way you can add to the visual experience: monitoring the performing teams' radio communications. With a radio scanner in hand you will experience a whole new perspective of the show that few attendees will ever experience pilot audio from the aircraft cockpit.

To indulge in monitoring the air show experience you need a current and well researched list of frequencies that the various performers may use during their performance. That requirement is the reason this feature is presented every year in the March issue of *Monitoring Times*.

So, here we are again, at the start of another air show season. It's time to pack up those radio wagons, charge up the scanner batteries, and get ready for a new season of thrills on your scanner. *Monitoring Times* proudly presents our *14th annual Air Show Guide*.

# Where do you Hear the Action?

From time to time, frequencies for air show teams do change, by design or need, so it's important to know where to search for potential new frequencies.

You should be able to locate most air show activity at the event you are attending by searching in the frequency bands below. If you have a scanner that has Close Call® or Signal Stalker ® functions, that will help speed up the process of determining the active frequencies in use during the show.

118.000-137.000	25 kHz search steps (AM)
122.700-123.575	25.0 kHz search steps (AM)
138.000-144.000	12.5 kHz search steps (AM/Nar-
	rowband FM aka NBFM)
148.000-150.800	12.5 kHz search steps (AM/NBFM)
162.000-174.000	12.5 kHz search steps (NBFM)
225.000-380.000	25.0 kHz search steps (AM)
380.000-400.000	12.5 kHz search steps (NBFM and
	AM)
406.100-420.000	12.5 kHz search steps (NBFM)



Note: All frequencies in this article are in Megahertz (MHz) and the mode is AM unless otherwise indicated.

### **U.S. Navy Blue Angels**

The premier U.S. Navy/Marine Corps military flight demonstration team on the air show circuit is the Blue Angels flying the F/A-18 Hornet aircraft.

The team is based at Forrest Sherman Field, Naval Air Station Pensacola, Florida. However, the squadron does spend January through March each year training pilots and new team members at the Naval Air Facility in El Centro, California.

The other major piece of flying hardware in the squadron is their C-130T Hercules transport aircraft, affectionately known as "Fat Albert Airlines."

### Blue Angel Aero Frequencies

- 237.800 Solos outside the show box (Solo #2) and cross country air/air [Channel 8]
- 251.600 Air/Air nationwide and at NAS Pensacola Start and taxi
- 255.200 Circle/arrivals discrete and cross country air/ air [Channel 17]
- 265.000 Diamond formation secondary
- 275.350 Diamond formation outside the show box, cross country air/air and their Pensacola squadron common [Channel 9]
   284.250 Show box (center) for diamond, solos, delta
- 284.250 Show box (center) for diamond, solos, delta and cross country air/air [Channel 16]
- 289.800 305.500 Air refueling during cross country trips Fat Albert "Bert" primary, solo aircraft (west coast) and maintenance officer [Channel 10]
- coast) and maintenance officer [Channel 10] 305.900 Fat Albert "Bert" and solos/"Ernie Demo" Blue
- Angel 9 333.300 Diamond formation/Delta show box (Fleet Week in San Francisco)
- 346.500 "Checklist Freq" Pre-show checklist, ground start/roll out and maintenance [Channel 18]

The Blue Angel ground maintenance crews have their own set of communication frequencies in support of their mission. They carry with them a communications cart (comcart) for their ground maintenance net. The two confirmed frequencies used by this cart include:

- 139.8125 Ground maintenance crews/equipment checks NBFM 67.0 Hz PL tone
- 141.6125 Ground maintenance crews/equipment checks NBFM 67.0 Hz PL tone
- 142.6125 Tower Observer NBFM 67.0 Hz PL tone

We have now had several reports that the Blue Angels have the capability to operate on 380-400 MHz Navy trunk radio systems. In the Southeast Region, the ground maintenance team (aircraft ground handlers) and tower-tocomcart communications have used talk group 29529. Talk group 29530 has been used when the team conducts comm checks and at the start of their performance.

If you attend an air show this year at a base that has one of these new DoD 380-400 MHz trunk radio systems, be sure to program these systems in your scanner. You might be treated to some interesting ground communications on talk groups 29529 and 29530.

Photo by Kevin Burke

### U.S. Air Force Thunderbirds

The U.S. Air Force has a flight demonstration team of their own known as the Thunderbirds, based out of Nellis AFB, Virginia, and flying the F-16 Block 52 aircraft during their performances. The U.S. Air Force Thunderbird Air Demonstration Squadron is an Air Combat Command unit.

### U.S. Air Force Thunderbird Aero Frequencies

### VHF High Diamond formation [Victor #]

139.225 139.800 140.700 141.075 141.175 (new in 2012)

Other possible frequencies to monitor that may pop up include:

138.250	138.4375	138.550	138.600	138.625
138.750	138.950	139.000	139.600	139.900
140.200	140.500	141.150	141.400	142.600
142.700	142.800	142.900	143.000	143.200
143.250	143.725	43.750		

### Frequency Usage

235.250	Pre-engine start/solo aircraft on/off show
	center/linked to PA system [Uniform 1]
235 350	Thunderbirds solo aircraft (5-6) air/air

- 318.850 Thunderbirds air/ground and air/air training
- at Nellis AFB
- 322.950 Engine starts/solo aircraft (5-6) air/air [Uniform 2]

#### Thunderbird Maintenance/Ground Teams Frequencies (Mode NBFM)

- 216.725 Announce PA feed Music and show narration [Channel 55]
- 216.775 Announce PA feed Music and show narration [Channel 56]
- 216.975 Team air show frequency feeds/mix air/air simulcast [Channel 60]
- 413.275 Ground maintenance Analog (PL tone 141.3 Hz/DCS 431/P25 NAC293)
- 413.325 Ground maintenance Analog (DCS 503) 413.375 Ground maintenance – Analog (monitored in
  - Hawaii)
- 901.500 Comcart headset 905.350 Comcart headset



One question that pops up from time-to-time is, "Who is using the Thunderbird 14 call sign?" This is normally used by an Air Mobility Command transport aircraft carrying the team maintenance/ground crew personnel and their equipment to the various shows. Typically this is one of the huge C-17 transport aircraft operated by the U.S. Air Force Air Mobility Command.

### Military Parachute **Demonstration Teams**

One of the fan favorites on the air show circuit is the U.S. Army Golden Knights based out of Fort Bragg, North Carolina. Look for their communications on 122.775, 123.150, 123.400, 123.475 or 123.500 MHz. The team aircraft used during air shows is either the C-31A Friendship or UV-18A Twin Otter.

The Golden Knights are not the only parachute teams that perform around the country. The U.S. Army Special Operations Command has a parachute team known as the Black Daggers. Frequencies uncovered for them during the last few seasons include 123.150, 123.450, 123.475, 136.000 and 136.500 MHz.

Another performing U.S. Army parachute team is the Silver Wings based out of Fort Benning, Georgia. They were recently heard using 34.650 and 44.900 MHz (NBFM). However, both these frequencies were common landing zone frequencies in the area in which they were performing.

In addition to the VHF low band frequencies mentioned above, ground and safety personnel associated with this team have also been heard using 467.6125 MHz (FRS Channel 10/GMRS NBFM) for communications. There was also one report that the team was even using an Intra Squad UHF radio frequency of 397.500 MHz.

The famed 101st Airborne Division has a parachute demonstration team known as the Screaming Eagles. They are based out of Fort Campbell, Kentucky, and have reportedly been using 44.200 (NBFM) and 123.450 MHz.

The U.S. Special Operations Command has a parachute demonstration team based out of MacDill AFB in Florida. They have been heard using 122.450 and 123.450 MHz. They have also been heard on V/U LMR frequencies 151.625 and 462.550 MHz (NBFM).

The U.S. Air Force Academy has a parachute team called the Wings of Blue and it is based at the Air Force Academy in Colorado. Two frequencies that are reportedly used for air-to-ground jump coordination are 121.950 and 407.500 MHz (NBFM).

And last, but certainly not least, the colorful U.S. Navy Seal Parachute Team, known as the Leap Frogs, are frequent visitors around the country at various sporting/civic events and air shows. This team has been regularly reported on 123.150, 270.000, 407.500, and 461.0375 MHz (NBFM 131.8-Hz PL tone) over the last several years.

### Other U.S. DoD Military **Flight Demo Teams**

There are other teams of aircraft from DoD that regularly perform at air shows. Some of these and their frequencies are listed below.

#### Air Force ACC A-10 Thunderbolt Demonstration Teams: East Coast Demo Team - 23 Wing based at Moody AFB, Georgia

122.475 1	36.575 138.	150 138.2	75 138.425	5 138.875	1
	139.700				
141.650	142.600	143.000	143.150	143.600	2
	226.100				
233.475	234.025	240.100	242.150	251.200	_
251.975	268.100	271.100	275.650	275.900	1
283.700	289.300	292.100	295.000	327.300	1
371.200	375.650 37	79.500 37	6.025 384.	550	2

#### West Coast Demo Team - 355 Wing based at Davis Monthan AFB, Arizona

136.575 139.2875 139.600 139.625 139.700 139.725 141.050 141.775 143.550 229.050 233.475 238.500 283.700 326.775 327.700 372.175 384.550

#### Air Force ACC F-15E Strike Eagle Demonstration Team: East Coast Demo Team - 4 FW Seymour-Johnson AFB, North Carolina

370.025 375.925 376.025 (Demo to Safety) 376.100 377.850 384.550

### Air Force ACC F-16CJ Viper Demonstration Teams:

East Coast Demo Team - 20 FW Shaw AFB, South Carolina 123.150 136.475 136.575 136.675 138.150 138.950 139.825 139.900 140.200 140.275 140.375 141.025 141.150 141.175 141.550 141.650 141.675 141.900 141.950 142.225 141.700 142.400 149.875 252.100 273.700 311.200 376.025 384.550

#### West Coast Demo Team - 388 FW Hill AFB, Utah (Callsigns: Viper 1/Viper 2)

136,475 136,575 136,675 138,150 138,4375 138,750 138.950 139.1125 140.450 141.150 141.650 141.950 142.1125 142.600 142.700 142.900 142.9625 143.250 143.625 143.700 252.100 369.000 376.025 376.100 384.550

### Air Force ACC F-22A Raptor Flight Demonstration Team:

East Coast Demo Team - 1 FW Langley AFB, Virginia 233.225 236.550 252.775 292.700 308.600 375.925 376.025 384.550

Air Force ACC Heritage Flight (F-16D/P-51D Callsign -Heritage Flight):

122.475 123.150 123.475 136.475 136.575 136.675 375.925 376.025 384.550

Air Force AFRC C-130 Dobbins AFB, Georgia - Air Drop Demonstration 239,975 379,525

Air Force AMC C-17/C-47 Heritage Flight 123.150

Air Force B-2 Bomber Flyover/Static Displays: 509 BW Whiteman AFB, Missouri (Reaper Callsign)

136.975 233.025 257.100 260.250 265.825 267.000 320.525 354.350 375.925 376.025 388.850

Air Force B-52 Bomber Flyovers 376 025

- Air Force Combat Search and Rescue (SAR) Demonstrations 236.000 [SAR Bravo] 251.900 [SAR Alpha] 282.800
- Army Sky Soldiers Demonstration Team (Army Aviation Heritage Foundation)
- N149HF (CV-2B Caribou) N599HF (AH-1P) N737HF (AH-1G) N992CH (OH-6A)

123.025 123.450 234.500 242.400

#### Coast Guard Aircraft/SAR Demonstrations (Air frequencies) 237.900 282.800 326.150 345.000 379.050

#### Coast Guard Aircraft/SAR Demonstrations (VHF marine frequencies, NBFM mode)

- 157.050 Show Control/Show Center Boats [Channel 21]
- 157.075 Search and Rescue Demo/Command Post [Channel 811
- Show Warning Broadcast [Channel 22] 157.100
- 157.125
- Unknown usage [Channel 82] Show Control/Show Center Boats/HITRON Drug 157.150 Interdiction Demonstration [Channel 23]
- 157.175 Boats to Show Center [Channel 83]



Maine Corps AV-8B II/MV-22 Flight Demonstration Teams (MV-22 Callsign - Team Osprey):

East Coast - MCAS Cherry Point, North Carolina 357.000 363.300

West Coast - MCAS Yuma, Arizona Frequency information is needed

Marine Corps Helicopter Demonstrations 315.375 315.400

Navy F/A-18C Hornet and Navy F/A-18F Super Hornet Flight Demonstration Teams - F/A-18F Rhino ## callsign): East Coast - VFA-106 NAS Oceana, Virginia 237.800 349.900

West Coast - NAS Lemoore, California Frequency information is needed

### In Closing

It is always difficult to predict what changes a new air show season will bring, so I strongly encourage readers to watch my Milcom blog and Twitter feed (MilcomMP) for any late breaking news or frequency information during the 2013 air show season.

Before I close, I would like to publicly thank the real heroes of this annual air show guide – the hundreds of radio monitors who took the time to share with me what they have heard at the air shows. Without these caring radio hobbyists. there would be no guide. So to each of you, I want to dedicate this latest edition of MT's Air Show Guide

If you would like to help, and you have found this guide useful, how about taking a minute or two and pass along what you are hearing this next season? Even if it is already on our list, pass it along anyway. It all goes in the mix and helps us to compile our next annual guide. You can reach me via my snail mail address at MT Milcom, 7540 Highway 64 West, Brasstown, NC 28902 or via e-mail at larryvanhorn@monitoringtimes.com.

So, now it is time once again to break out your scanners, plug in your air show frequencies, crank that volume up, and get ready for the ride of a lifetime. It is an experience you will never forget when you can listen to the sounds from the cockpit at the air show!

# **Riding a Stratotanker with the Blue Angels**

By Kevin Burke

(All photos, unless otherwise noted, are by the author)

n 2012, I was once again offered the incredible experience of photographing the headlining act for the Boston Portsmouth air show, the United States Navy Blue Angels, aboard a New Hampshire Air National Guard KC-135 Stratotanker.\* The Public relations company hired to promote the Air Show held at the Portsmouth International Tradeport, the Herb Gillen Agency, worked in conjunction with the New Hampshire Air National Guard to organize this opportunity.

As I expected from my refueling flights in the past, there were two KC-135s standing by with the necessary hose and drogue baskets already attached to the refueling booms, a procedure that takes about 15 minutes per tanker. This attachment is necessary to refuel United States Navy aircraft. The rate of flow that fuel can be pumped through this hose assembly is a little less then what can be pumped through the refueling boom itself when refueling an Air Force aircraft.

After all passengers were checked for proper identification and our bags were checked, we were shown the mandatory KC-135 safety procedure video. This video is shown because we will be well above 10,000 feet. If pressurization of the aircraft is compromised we will not have enough oxygen to breathe until we descend to around 10,000 feet. Therefore we need to carry an emergency bottle at all times. We were then given a quick briefing of the flight plan which was that all show sponsors would be on one tanker and the media would be on another tanker.

We planned to fly to the Charleston,



This photo, taken through one of the tanker's two side windows, shows what must be fuel venting from the tail of Number 5. I noticed differences in these two airframes, mainly the antennas on the bottom. Number 4 is an F/A 18 C model and Number 5 is an F/A 18 A model. I found it amazing that the Blue Angel squadron actually flies a mix of different model numbers. I found by looking through my photos that 1 and 4 are the same (C), 2 and 3 are the same (A) and 5 and 6 are the same (A). (Shutter speed 1/200 at f8 aperture)

South Carolina area at a predetermined time, location, and altitude. The Blue Angels, taking off from their home base, Naval Air Station Pensacola in the Florida Panhandle, would fly to this rendezvous point allowing enough fuel in their jets to get to an emergency landing airfield if something happened to our tankers and we were not able to meet them.

We were told that each tanker will actually carry enough fuel to feed all six jets in case one tanker had any kind of problem that prevented

it from taking off in

the first place or from

transferring fuel once we got to the refueling areas. Once I absorbed all of this information.

I wanted to share what I had learned so that others could be on the lookout for the action on their scanners as the flight was passing through their area. I sent a text message to the one person I knew who would respond right away and help me pass along the information to a few people along our planned flight path. I knew he would be at home in upstate New York about 100 miles away, probably with his scanners on, so I wanted him to know about the



Taken from the right side of the boom operator, you can see the 'catcher's mitt.' It's hard to see but there is a flexible hose between the basket and the solid, straight boom. I chose the right position for this shot. People that were on the left side of the boom operator had a different angle; the tanker's boom blocks the cockpit. (Shutter speed 1/200 at f10 aperture)



OK, this is the shot that someone could make a credit card commercial out of, where years and years of taking photos at air shows is mentioned, then experiencing what the military does every day, getting a FREE flight up and down the East Coast, culminating in one of the greatest and most memorable photographs I've ever taken. To me, it's PRICELESS! (Shutter speed 1/200 at f10 aperture)

### HOW TO GET THOSE GREAT AIR SHOW SHOTS

In the spring of 2012 I decided to invest in a new Digital Single-Lens Reflex (DSLR) camera. My reliable Canon Rebel XTi had served me well, but I felt I needed to buy a newer camera with new features that the XTi doesn't have. The camera I chose was the Canon 60D. This camera captures images at 18 megapixels compared to 10 with the XTi. This increase in megapixels will allow me to crop my photos a bit more and still maintain image quality.

Once I decided on the 60D, I looked online for the best deal and found one that included a medium range zoom lens, the Canon 55-250 mm with image stabilization for only \$75 more than the cost of the camera after an instant rebate. This lens sells for over \$150. At the time I didn't see myself needing this lens but I didn't want to pass up a great deal on a lens.

I planned to have this lens and the XTi in my camera bag as a back up system. At the Quonset Point, Rhode Island air show I had my



ten year-old son Nick with me. I thought of that back up system just sitting in my bag unused and said to Nick, "I have another camera in my bag, do you want me to set it up for you so you can try to take some

pictures?" I was pleasantly surprised when he replied, "Yeah, sure!"

I set the camera on the SPORTS or FAST ACTION mode where the camera makes all the decisions of aperture and a fast shutter speed for correct exposure. I don't usually use this mode myself but for this situation I wanted to just set the camera and let him go. I showed him how to zoom and told him to focus on something far away before trying to focus on planes approaching. I showed him how the shutter button, when pressed half way down, starts the focusing and told him, "When the planes are getting close to what you think is a good picture, just start firing away."

Nick had never used my DSLR before that air show. The pictures he took completely amazed me. His photos are proof that anyone can take great photographs at an air show, with hand-me-down gear on their first try.

flight also. Sure enough, right away he replied with, "Will do buddy! Have fun, take care."

After we boarded the aircraft, I went to the boom operators station to decide on which side of the boom operator I wanted to position myself. I know the view is best from the right side of the boom operator, but I needed to lay down in each position to visualize which side will offer the best view, taking into consideration that, with the hose and drogue attachment, the F-18's will not be directly underneath us as it would be with an F-16.

I also had to consider the refueling probe that extends off to the right of an F-18 cockpit when refueling. I decided that I would pass on the opportunity to photograph from the boom operator's left hand side and focus on getting a shot from the right hand side.

The slower fuel pumping rate with the hose and drogue basket attached, combined with the way Navy aircraft connect with a KC-135, worked in favor of the twenty or so people who were waiting for their turn to view this speeding gas station in the air.

With Air Force aircraft, whether a B-1B, C-5 or F-16, the receiver flies up close to the rear of the tanker. The boom operator flies the boom with a joystick and moves it right into the receiver's receptacle. Up to four fuel pumps can be used and fuel can be pumped at up to 4,000 pounds per minute.

With Navy aircraft, the pilot of the receiving aircraft has to fly his jet with what looks like the butt end of a baseball bat that mechanically extends from its hidden location along the right side of the fuselage. When ready to refuel, this baseball bat is now parallel with and a few feet away from the fuselage. The pilot has to fly that jet so that the butt end goes into the sweet spot of a large catcher's mitt that is at the end of a 10 to 15 foot long hose while both aircraft are traveling at over 200 miles an hour. It took much longer to top off an F-18 Hornet with that slower pumping rate than it would an Air Force F-16 Fighting Falcon, for example. The upside was that we all got plenty of time to photograph from the boom operator's station.

I wasn't able to get my ideal shot of a Blue Angel jet without the boom attached or in the way of the shot, but we did luck out and had all six Blue Angels form underneath us with their white smoke billowing out the back of each jet. The crew on the tanker kept calling out and counting down the remaining time that the Delta formation would continue to stay in that formation. When I was stepping down to get into position for the shot, a crew member said, "30 seconds!" I laid down, took a few

### **AIR SHOW MONITORING FROM AFAR**

Can't make it to your local air show? You can still catch some action on the radio. For us air show/scanner buffs we all need to be aware of the schedules of the Thunderbirds and Blue Angels. Any show site that puts you in the path of the jets getting to the show, or even returning home from the show afterward, is an opportunity for you to catch some communications.

When the Thunderbirds flew to Brunswick Maine this year for



their air show I was prepared to try to monitor them from my workplace in northeastern Massachusetts. I was outside operating a Bobcat skid steer loader. I had my handheld pro-97 scanner with a diamond RH77CA antenna and headphones. The machine itself is quite noisy but I managed to hear the Thunderbirds talk about visual landmarks. I was also able to catch one of the Thunderbirds call ahead to the number 7 Thunderbird who was already on the ground at Brunswick and give him a new frequency the team will be using on arrival.

I always keep the first few channels in each scanner bank un-programmed just for moments like this. I quickly entered the new frequency 141.175 into the first channel of the bank I was listening to. I could tell by the way it was read out very slowly that this frequency was brand new. I could also tell it was new to me because my scanner would have indicated if this new frequency was already entered in my scanner.

A couple days later I was at the Brunswick airport standing next to the Thunderbirds comm cart as a Thunderbird team member came over to the comm cart and said," VICTOR 1 needs to be reprogrammed to 141.175." I considered that to be double confirmation that this was going to be a Thunderbird frequency for a long time. I emailed Larry Van Horn and explained the confirmation. The Thunderbirds used this new frequency all weekend and longer I believe.

> shots, and was back up and out of the way so the next person could get down there and get their shot; there was still another 15 seconds left.

> When it was obvious that the refueling and photo opportunity was finished, no one was disappointed, there were smiles all around. You couldn't tell if this was a plane full of *very* satisfied photographers, who had been invited to witness up-close and personal what the New Hampshire Air National Guard does every day, or if it was a plane full of people who had just hit the lottery!

> Just a few days after this tanker flight I learned that the friend I had texted to share information about the flight, Don Edwards, had passed away. I had thought of him because he was a true friend who would not only pass the info along, but share in my excitement at that very moment, as only a friend equally enthusiastic about the combination of military aircraft, photography, and scanners would.

> As I was flying high on that flight, little did I know that Don would soon be on his own flight to an even greater altitude.

\*See "My Ride on a T-Bird Refueling Mission" by Kevin Burke (pages 17 and 18, *MT* March 2012)

# Air Show 2013

### By Brian and Jo Marie Topolski (All photos by the authors)

Intruder thunders into the sky

elcome air show enthusiasts! I hope everyone had a good winter and, now that temperatures are heating up, let's gear up for some air show fun! First stop: New York City and "Fleet Week" celebration. Fleet Week is a combined United States Navy, Marine Corps and Coast Guard tradition. This annual week-long extravaganza takes place during the days preceding Memorial Day weekend and continues through to the following Thursday.

and don't forget the flying sightseers, just passing through to get a look-see at the festivities via their civilian aircraft.

This area now becomes one extremely busy and hazardous travel corridor for the next several hours! Be careful not to fall off the edge of your seat and have your cameras and scanners at the ready as you listen to the traffic controllers do their best in juggling all air, land and sea activities! Listening to 118.4500 AM mode in 2012, I heard what

sounded like the Air Boss sending out a very strong voice signal. Make sure to have the following programmed in your radio: United States Air Force Thunderbirds, (they'll be close-by in Long Island for an upcoming air show). That creates the possibility of a fly-over. See Larry Van Horn's Milcom column elsewhere in this issue for the latest frequencies for all military and civilian air show teams. Also include Kennedy, LaGuardia and Newark Liberty airports, New Jersey State Police, New York State Police, NYPD, FDNY, U.S. Maritime, and U.S. Coast Guard, using both conventional and Motorola P25

22, 2013 with the opening "Parade of Ships." It begins in the morning with numerous military vessels sailing north up the Hudson River and past the *USS Intrepid* museum. This is the perfect opportunity for radio monitoring enthusiasts to tune-in! At this point, you'll witness a sight you don't often see: a recently acquired "fast response" FDNY fireboat, commissioned in 2010, spraying red, white and blue water high into the air as New York City welcomes the ships! How's that for rolling out the red carpet! In 2012, FDNY fireboat comms were up on: 486.1375 MHz NBFM.

The festival will also include various military aircraft overflying the fleet. Expect to be surprised by anything from V-22 Ospreys to F/A-18 Super Hornets! Last year, a squadron of F/A-18s flew in from NAS Oceana and made several passes up and down the river. They communicated air-to-air on 333.3000 AM mode.

I like to base my operation on the Jersey side of the river. In doing so, you are now setup for a picture postcard view of the event, featuring the "Big Apple," aka New York City, as a beautiful scenic backdrop for photography. This panoramic combination is stunning! Don't forget to keep your eyes peeled for U.S. Coast Guard and NYC police boats and helicopters as they patrol the area ensuring the safety of all involved. From this perspective you'll also see other aircraft that normally transit the air space. These include NYC news and business helicopters buzzing to and from the city. Oh, igital.

The following are very active NYC aviation frequencies; note that while monitoring, it's interesting to hear aircraft refer to the Statue of Liberty respectfully as, "The Lady." You'll want to make sure you have these "hot" frequencies tuned in all day so as not to miss any of the action (all AM mode):

121.5000/243.000 Guard/Emergency

123.1000 NYPD, Helicopters air/air

123.0750 NYPD, East River, Wall Street, East  $34^{\rm th}$ 

Geico Skytypers

- 123.0500 NYPD, Hudson River, New York Harbor, West 30<sup>th</sup>
- 123.0250 News Helicopters air/air

1

131.9750 Kearney Helicopter-stop

These next frequencies have been used for ships coordination and timing when entering the mouth and sailing up the Hudson:

- 163.0500 FM P25 digital "USCG Sector Long Island Sound"
- 277.8000 AM "Atlantic/Pacific Fleet"

The date for this year's NYC Fleet Week festival is set for Wednesday, May 22, 2013 through Thursday, May 30, 2013. For information go to: www.fleetweeknewyork.com and wwwintrepidmuseum.org.

In addition to *Monitoring Times*, check out www.radioreference.com; www.n2nov.net and www.w2lie.net/news.php, great resources to expand your listening pleasure! (Thank you for all you do!)

### **On to Jones Beach**

Next stop: Jones Beach, New York. There's nothing I enjoy more on a summer day than being outside watching and listening to my favorite aerial artists. But why do it on a hot tarmac? Jones Beach, located in southern Nassau County, Long Island, New York, is a beautiful and natural venue to see an air show. Created by Robert Moses and built during the 1920s, the park features 6.5 miles of pristine Atlantic Ocean coastline, un-accosted by the hectic pace of day-to-day living.





### FIFI....B-29 SUPERFORTRESS



### **P-51** Mustang and Corsair pass

The architecture of the buildings at this magnificent New York state park is imaginatively based on the Art Deco style of the era. This brings you back in time, thus creating a very relaxed atmosphere. It also includes a boardwalk that stretches as far as the eye can see. This is where I base my comm-cart; aka, "comfort zone." Slightly elevated well above the sandy beach, the boardwalk allows me to navigate my wagon carrying all my monitoring equipment throughout, eliminating the risk of sand getting into my sensitive electronics (flashback to Atlantic City, 2011). Photography angles abound, so stay hydrated and make yourself comfortable with the surf, sand and sky offered up by this extraordinary vista. You might even feel like going for a swim!

An impressive feature of the park, standing sentinel above the beaches, boardwalks and nature's seaside wonders, is a 231-foot water tower. This obelisk becomes show-center for the entire event. Distant, incoming pilots use it as a point of reference.

This year's show will feature the United States Air Force Thunderbirds. Make sure you have your radios programmed with these frequencies so you don't miss one exciting detail of events as they unfold! Thank you to Larry Van Horn at *MT* for providing us with the latest Thunderbirds frequencies! Participating aircraft for this venue are based at and fly-in from several locations: Republic Airport, in Farmingdale, New York; Long Island MacArthur airport in Islip, New York and the Francis S. Gabreski Airport in Westhampton, New York. For information about Jones Beach go to http://nysparks.com/parks/10/details.aspx.

An exceptionally memorable highlight for us in 2012 was the once-in-a-lifetime opportunity



This is "FiFi," a very rare B-29 Superfortress. What makes her so special is the fact that she is the only airworthy B-29 left in the world, certainly "one of a kind." This past summer we got a chance to experience living history firsthand by travelling to Bradley International Airport in Connecticut to meet this "grand old lady." What a wonderful experience this turned out to be. We felt that if we didn't see her today, we may never get another chance.

"FiFi" is owned and maintained by an organization known as the Commemorative Air Force (CAF). Before that, she served as an administrative aircraft until her retirement in 1958. She was then placed in a desert storage area located in China Lake Naval Air Weapons Station in California. There, along with 35 other B-29s, "FiFi" was used as a military gunnery target, all the while enduring years of harsh desert climate. In 1971 a CAF pilot in the National Guard reported seeing a group of what appeared to be B-29 aircraft deteriorating in the California desert. Upon further investigation, the sighting was confirmed; they were indeed B-29's! Thus began the painstaking recovery mission to save what they could of what was left.

After intense negotiation with the U.S. Air Force and Navy, CAF would become the proud, official owner of the B-29 which would later become "FiFi." After determining which one of these birds was in the best workable condition, it took nine grueling weeks of cannibalizing parts together from other B-29's in order to make the plane flyable. Once that was completed, they acquired a one-flight only permit in order to limp the aircraft safely back to the CAF home base in Midland, Texas, where she would undergo more extensive restoration.

Today, "FiFi" is a masterpiece of restorative craftsmanship and is flown all over the country appearing in numerous air shows in an effort to bring World War II history to the nation while maintaining the memory of the sacrifices of the men and women of generations past.

It takes a lot to maintain living history. "FiFi" was recently grounded because of extensive repair work needed on her number two engine. For more information on this plane and the 2013 schedule of its possible appearances this season, go to this web site: http://commemorativeairforce.org



to see the now retired NASA Space Shuttle *Enterprise* being transported to New York City and the *USS Intrepid* museum where it will permanently reside on public display. Its trip began at the Kennedy Space Center in Florida, when the shuttle was hoisted and secured to the top of a modi-

fied Boeing-747. Their combined weight was approximately 475,000 pounds. They were closely shadowed on their journey by a NASA T-38 jet with a side mounted camera so as to document this historymaking flight.

While communicating with air routing traffic

control centers, otherwise known as ARTCC and local airports, the two aircraft maintained both visual and radio contact with each other. They communicated on 235.4000 MHz AM. This enabled them to coordinate and position themselves for the very last dramatic, in-flight photos of space shuttle Enterprise against a variety of significant United States landmarks as backdrops. A salute to you, Space Shuttle Enterprise for having etched yourself into the creative hearts and minds of future explorers and thus your final resting place in world history, where the inspiration continues. Till next time, keep your head to the sky and we'll see you on the flightline or the beach! Check Six...Good Hunting!

March 2013 MONITORING TIMES 13

## **Air Traffic Control – Untangling the Mysteries**

By Buddy Sohl KC4WQ (All photos courtesy the author)

he movie "Pushing Tin," released in 1999, was based around air traffic control at the New York Common I. Billy Bob Thornton and John Cusack went head to head as maverick controllers, each trying to best the other in their own way. Air traffic controllers, in the real world, are very similar to these two characters. As a matter of fact, while I watched this movie, back in the day, I was seeing all the different personalities with which I worked daily.

Air traffic control is a very demanding occupation, it's not for the faint hearted or indecisive. It is not a job that can be performed or taught to just anyone. To reach the level of a good controller, you must be precise, flexible, obstinate, contrary, egocentric and a bit arrogant as well as polite, courteous and possess an extra dose of common sense, all at the same time.

To the outsider, air traffic control can be a puzzling mess of duties and responsibilities. There are tower controllers, terminal controllers, center controllers and some facilities that blend all three.

### **Inside the Tower**

As a tower controller you have to be a master of many skills. You have to have eagle eyes, an ability to hear three or four conversations at once, catch pilot miscues immediately and stay on top of weather changes at your field and adjacent fields. Some tower controllers have access to radar information and some do not.

The Air Traffic Control (ATC) tower is broken down into different areas of responsibilities. When your pilot wants to leave the airport he has to contact the tower starting at the ATIS (Automatic Terminal Information System). This process has become mostly automated, with a printout appearing in the cockpit or attached to the pilot's paperwork. ATIS reports are usually given a letter name from Alpha through Zulu and provide the important weather and airport information exclusive to a particular airport. Airports requiring a VFR (Visual Flight Rules) clearance to depart or if your pilot is seeking IFR (Instrument Flight Rules) clearance, you would next contact clearance delivery. On the initial contact you would inform the controller at clearance delivery of the current ATIS code and receive your clearance.

There are many locations that have automated this function as well and the FAA provides airport information via **http://aeronav.faa. gov** which will help you navigate through the air traffic system.

The next area of ATC responsibility is ground control. As the name suggests, this position is responsible

for all the movements on the ground. This is the controller that gets you to the gate after landing or to the runway from parking. He or she is listening to ensure that every clearance issued is read back correctly and the aircraft moving on the ground are doing as instructed. The ground controller's biggest responsibility is to ensure that aircraft don't wander onto runways without proper permissions.

Imagine looking out the window, 200 feet above ground level, watching a dozen or more aircraft all moving from one point to another over a four or five square mile area. Now imagine one of those aircraft doesn't do as instructed and gets in the way of other aircraft. Did you look several moves ahead to make certain you had another plan, in case "Plan A" didn't work? You can bet the ground controller did.

Once the ground controller gets the aircraft to an agreed upon location, that aircraft is switched over to the local controller. This can be done verbally or, as in a lot of airports, by signage posted around the taxiways. The local controller handles the comings and goings of the airport, landings and departures as well as the traffic flying around the airport proper. In

some of the busier facilities there could be more than one tower controller. The responsibility of the local controller is to ensure the separation of the aircraft as they come and go, keeping the transient aircraft separated from the arrivals and departures.

Some of the things local controllers consider are wake turbulence and watching for aircraft encroaching on the runways. The puzzle is always in motion. Not only is the local controller watching the same four or five square miles as the ground controller, but also the air above, north, south, east and



Buddy Sohl on the job at KSDF, Louisville International Airport, Kentucky

west of the airport. And as always, when Plan A doesn't pan out, the tower controller has to be flexible enough to go to Plan B, C or D, all on the fly.

Approach controls have the densest concentration of aircraft. Every aircraft has the same destination, the airport to which they filed a flight plan. But all cannot arrive at the same time. The old adage of two solids unable to occupy the same space comes into play. This is where the radar approach controller goes to work. Quite often these men and women occupy the same structure as the tower controllers and are likely to work upstairs as well as downstairs, in the radar room.

The radar controllers are responsible for providing radar separation to all aircraft with which they have contact. Each facility is unique in the way airspace is delegated to controllers. Some are just split in half, many are tiered and separated into arrival and departure functions but all have established procedures that expedite the movement of aircraft through the airspace.

### **Ins and Outs of ATC**


A lot of the movement through an approach control airspace seems arbitrary and mysterious to the non-controller. However, each facility works up policies and procedures to safely move the air traffic in their jurisdiction and to successfully and expeditiously move traffic into adjacent airspaces. This last part is something that even confuses a lot of pilots.

Coordination between facilities is a time consuming affair and the use of verbal communications is quite often a cause of human error, resulting in delays or occasionally loss of minimum separation. Hence, controllers use published routes and altitudes to expedite the flow of traffic to and from different facilities. A note here: the FAA has established minima for separation between different types of airspace and aircraft. Most times, even though this minimum separation was not maintained, safety was not compromised.



Final scope during the midnight inbound push at SDF





George Foster, supervisor, oversees the operation.

Sharon Ballard at the scope.

One of the most exciting approach control positions is the final controller position. This controller takes the aircraft for the last phase of flight before going to the tower controller. It was also one of the positions most portrayed in "Pushing Tin." The goal of the final controller is to get all the arrivals lined up nose to tail and minimize the amount of airspace used, considering wake turbulence and other separation criteria. For instance, it is more expeditious to put a Learjet ahead of a B-757 due to less required separation.

Some of the largest approach controls are not affiliated with a single control tower but provide approach service to several busy airports. The New York metro area is one such facility, referred to as the Common I. Busy airports such as Newark, LaGuardia, and JFK have thousands of flights daily and all of these aircraft are crisscrossing away from the airports. Controllers have developed procedures to ensure these aircraft can safely traverse this airspace with altitude crossing restrictions and routes, all under the watchful eye of a dedicated and experienced controller.

There's a big sky out there and someone has to keep those high fliers separated. Once the approach controller has completed his responsibilities to a flight, that aircraft is handed off (radar identification and communications transferred) to an enroute facility. These facilities are referred to as centers and the responsibilities of center controllers are varied as well. Some controllers handle all the low altitude traffic between approach controls. Others handle all the high altitude flights.

Controllers are responsible to ensure minimum vertical and lateral separation at speeds approaching 90% of the speed of sound and closure rates in excess of Mach 1. Some center controllers watch the 'big' picture, keeping track of volumes of traffic going in and out of the bigger airports. These men and women are flow controllers and they can make or break a center controllers day.

If a problem or congestion occurs at an airport, the flow controllers start putting restrictions in place. When a flow controller pops into a center controller's ear, things are about to get dicey. Aircraft could be re-routed to new arrival areas or around weather areas. The center controller could be asked to hold aircraft. Needless to say, you can't just ask the airplane to stop, so the pilot will need to fly circles in the air. For the center controller, this blocks up larger areas of airspace and makes the movement of other aircraft more difficult. The flow controller can even issue departure stops. These ground delays are the last step.

### **Tools of the Tower**

All of these different facilities have variations on the theme. There are some CERAP's (Center/Radar/Approach Control). There are sections of facilities dedicated to non-radar separation in oceanic sectors; it's difficult to have radar coverage over the open oceans.

There are lots of "toys" that controllers use to track aircraft. As technology improves air traffic control will follow along. The FAA moves slowly here and rightfully so. Utilizing unproven technology can result in serious consequences.

In the late 1980s the enroute centers phased out the use of broadband radar and went exclusively to networked long range radar displays. With more accurate altimeters, high altitude separation, above FL (Flight Level) 290 (29,000 feet) was reduced to 1000 foot increments, rather than the 2000 feet used for decades.

Approach controls have gone to a mosaic style of radar in the last five years. This replaced a digitally enhanced broadband and provides a source of radar coverage when the primary radar site fails or is down for maintenance.

Many VFR tower shave a radar display that allows VFR tower controllers an eye extender to help them locate aircraft more quickly. Ground control radar keeps track of vehicles as well as aircraft on the airport surface, enhancing safety three fold. This radar is even selective enough to display people walking on the movement areas.

Flow control has become a major player in air traffic control. Many facilities have a display that allows the facility to track aircraft around the world, literally. Do you want to see all aircraft inbound to your airport? Type it in and up it comes.

Air traffic radar training was at one time limited to only live traffic, real airplanes and real people. As technology gets more sophisticated so does the computerized aspect of training. There are tower mock ups that provide 360 degree real time simulations (almost as good as the real thing). Radar simulations and digitized radar scopes work hand in hand and allow true-to-life training. As an aside, after September 2001, ATC lost one of the best training aids available to controllers with the elimination of the familiarization program. This allowed controllers to jump seat on aircraft to get a pilots eye view of the air traffic system. This put all the information learned through FAA training into a complete package, teaching the controller how his or her instructions affect the operations in the cockpit. The FAA needs to reinstate this program to provide complete controller training.

There are some changes coming for ATC: more use of accurate GPS for position reporting and approaches; on board radar to facilitate separation and spacing; visual approach clearances only when aircraft are established within 30 degrees of the final approach, and faster digital communications to relay flight information between facilities, all of which will help maintain order.

My career as an air traffic controller was an exciting and satisfying 25 years. It seems like yesterday that I walked into an auditorium in Oklahoma City and began my journey through the mysterious world of ATC. I was fortunate to have the opportunity to certify in both enroute and terminal options and to work with some of the finest and most dedicated men and women in the world of aviation.

In my view, the Federal Aviation Administration does not fully appreciate the dedicated workforce that staff the scopes and towers day in and day out. Without the tireless dedication of the frontline controller, aviation in the skies of the U.S. would grind to a halt as would all the commerce that aviation brings.

By the way, back to "Pushing Tin," I always saw myself as a bit more of the John Cusack character with a touch of Billy Bob Thorton thrown in.

### **About the Author**

Buddy Sohl KC4WQ became a licensed radio amateur in 1979 and received his Extra Class license in 1981. He is active on 160 meters through 70 cm, primarily on CW and digital modes. He is a life member of ARRL, a Volunteer Examiner and past president of of the Bullitt Amateur Radio Society in Bullitt and Jefferson counties in Kentucky. His last article, "Train Your Replacement: a Decade of Amateur Radio in the Classroom," appeared in the September 2012 issue of Monitoring Times. THE WORLD ABOVE 30MHZ

# **Monitoring Southeast Louisiana**

n December, the Jefferson, St. Bernard and Plaquemines Parishes in southeastern Louisiana announced that they would begin encrypting all police radio transmissions, including routine dispatch activity, at the beginning of 2013. Expressing the now-standard argument that criminals might gain some kind of an advantage by listening in, officials justified their decision as a matter of officer safety and expected the public to be satisfied with a summary of events provided days later by public relations staff on an entry on the crime mapping web service located at **www.crimemapping. com/map/la/neworleans.** 

Local newsrooms, community anti-crime patrols and neighborhood watch groups all expressed their frustration that government officials expected them to trust the same law enforcement agencies that have proven themselves to be less than truthful in the past.

The announcement came as the New Orleans Police Department was operating under a consent decree with the U.S. Department of Justice, following numerous and continuing complaints of unconstitutional conduct, violations of federal law and use of excessive force. The decree requires the Police Department to overhaul policies and procedures for use of force, training, interrogations, searches, arrests, recruitment and supervision. City officials estimate that implementing these reforms will cost more than \$10 million a year for the next few years.

One of the primary goals of the decree is to restore public confidence in the police department. A key requirement to achieve this goal is to provide sufficient transparency that will allow the community to participate in and track the reform process. Shutting out real-time access to routine police work degrades the transparency so necessary for department accountability.

After some review, a more nuanced response emerged. According to news reports, Orleans and Jefferson Parishes will keep some radio channels "in the clear" while encrypting more sensitive information. The ten New





Orleans Police Department dispatch channels will also remain open, although other channels carrying officer discussions will be encrypted. Jefferson Parish Sheriff's Office dispatch channels will remain in the clear while Plaquemines Parish said it would encrypt all channels. The St. Bernard Sheriff's Office did not announce their policy at press time.

### Encryption

Officials stated that Motorola provided the encryption software free of charge. This implies that the particular product is called Advanced Digital Privacy (ADP), a proprietary encryption method we reviewed in the August 2012 Scanning Report. ADP is not particularly secure from a cryptographic point of view but is enough to put transmissions out of reach for most scanner listeners. More effective encryption methods are available, but Motorola typically charges a per-radio fee for them.

Despite the freebie, the use of ADP could potentially cause a problem for Louisiana. Millions of dollars in federal grant money has been used to build, repair and upgrade the radio system. There are some requirements that come with the money, including guidance to the effect that grant recipients must be compliant with Project 25 (P25) standards, which has a defined encryption protocol spelled out in an official document. That document does not include proprietary methods like ADP.

The use of ADP, since it is not compliant with P25 standards and is not available on hardware from more than one vendor, places the system in conflict with federal grant requirements.

# Louisiana Wireless Information Network

The parishes considering encryption all operate on the Louisiana Wireless Information Network (LWIN), a fully digital statewide APCO Project 25 system. In early 2004, the Louisiana State Police began an effort to achieve full interoperability for all emergency services throughout the state. This effort was named Louisiana Totally Interoperable Environment (LATIE) and was intended to replace the older 800 MHz system originally installed in 1996. That older system served about 10,000 users across 70 agencies from 46 repeater sites.

The need for interoperability was proven in the aftermath of Hurricane Katrina, when responders from all over the state and other parts of the country arrived to help but were unable to communicate over local systems, which even if undamaged were incompatible with responder's radio equipment.

After Katrina, FEMA issued a \$15.9 million purchase order to Motorola to repair and augment the infrastructure in the affected area, including the construction and upgrade of 19 repeater sites in southeast Louisiana. An additional \$5 million from FEMA has funded the purchase of 700 MHz radios for St. Bernard and Plaquemines Parishes. This represented the first phase of LATIE. The second phase covered the southwest part of the state, and the third phase brought coverage to the northern parishes. When complete, LATIE would have more than 100 repeater sites and have the capability to reconfigure coverage if one or more sites were damaged or otherwise made inoperative.

The first three sites came on line in the New Orleans area in 2005. A year later, after the complete failure of their EDACS system during Katrina, the City of New Orleans made the decision to replace the system with a 700 MHz P25 system.

In 2007, Orleans Parish and the New Orleans Police Department joined the LATIE system. By 2010 there were 88 repeater sites in operation serving nearly 50,000 users. More than 4,800 talkgroups had been established.

### **\* Frequencies**

The system, as you might expect, is quite

large. Managing frequency lists of this size is much easier and less error-prone if you use a pre-assembled file. Most modern scanners, which are necessary to scan a fully digital system like LWIN,



typically come with large municipal systems pre-loaded in memory. Check your owner's manual for instructions on how to activate the proper set of frequencies. For owners of easyto-use models like the Uniden HomePatrol-1, simply entering a zip code in the proper area is enough to get started.

If you're intent on doing it manually, you can use your scanner's "Control Channel Only" feature to cut down on the number of frequencies you need to enter. Rather than programming in every voice frequency, you can get away with just programming the control channel frequencies. Because LWIN is a "pure" digital P25 system, your scanner can figure out all of the proper voice frequencies based only on information carried in the control channel.

Jefferson Parish: 769.10625, 769.70625, 769.95625, 770.70625, 773.08125, 773.53125, 853.47500, 853.52500, 853.57500, 853.85000, 853.90000 and 860.46250 MHz.

Orleans Parish: 774.03125, 774.31875, 774.56875, 774.78125, 796.19375 and 853.80000 MHz.

### Talkgroups

There are now somewhere in the neighborhood of 50,000 talkgroups on the system. The following is a list of popular talkgroups in the parishes near New Orleans. Updated local listener reports are welcome, to let us know which talkgroups are actually encrypted on a day-to-day basis and which ones remain in the clear.

Dec	Hex	Description
5020	139C	State Police Troop B (Dispatch)
5020	137C	State Police Troop B (Dispatch)
5021	139E	
5022	13A0	State Police Troop B
5024		State Police Troop B (Car-to-Car)
5028	13A2 13A6	State Police Troop B (Narcotics)
		State Police Troop B
5031	13A7	State Police Troop B
5032	13A8	State Police Troop B
5033	13A9	State Police Troop B
5034	13AA	State Police Troop B
5035	13AB	State Police Troop B
5036	13AC	State Police Troop B
5180	143C	State Police Headquarters
5191	1447	State Police (Transportation and Environ- mental Safety)
5193	1449	State Police (Executive Security)
5197	144D	State Police (Hazardous Materials)
5198	144D	State Police (Hazardous Materials)
5199	144L 144F	
3199	144F	State Police (Emergency Operations Center)
5200	1450	State Police (Emergency Operations
5001	1 4 5 1	Center)
5201	1451	State Police (Intelligence)
5216	1460	Louisiana Air National Guard
5217	1461	Louisiana Air National Guard
5218	1462	Louisiana Air National Guard
5219	1463	Louisiana Air National Guard
5220	1464	Louisiana Air National Guard
5221	1465	Louisiana Air National Guard
5222	1466	Louisiana Air National Guard
5223	1467	Louisiana Air National Guard
5224	1468	Louisiana Air National Guard
5225	1469	Louisiana Air National Guard
5226	146A	Louisiana Air National Guard
6851	1AC3	Acadian Emergency Medical Services (Dispatch)
6852	1AC4	Acadian Emergency Medical Services
		(Administration)
6853	1AC5	Acadian Emergency Medical Services (Air Operations)
6854	1AC6	Acadian Emergency Medical Services
1055	1407	(Operations)
6855	1AC7	Acadian Emergency Medical Services (Operations)
7000	1B58	National Guard Logistics
7001	1B59	National Guard Task Force 1
7002	185A	National Guard Task Force 2
7003	1B5B	National Guard Task Force 3
7004	1B5C	National Guard 255th Air Control
		Squadron
7005	1B5D	National Guard Task Force 4
7006	1B5E	National Guard Task Force 5
7007	1B5F	National Guard State Aviation Com-
		mand
7008	1B60	National Guard Task Force 6

7010	1B62	National Guard State Headquarters	28036
7016	1B68	National Guard Camps	
7018	1B6A	National Guard Camp Minden	28037
26500	6784	Orleans Parish Sheriff (Dispatch)	
26501	6785	Orleans Parish Sheriff Channel 2 Orleans Parish Sheriff Channel 3	28038
26502 26503	6786 6787	Orleans Parish Sheriff Channel 4	28126
27503	6B6F	Plaquemines Parish Sheriff (Dispatch)	28127
27504	6B70	Plaquemines Parish Sheriff (Tactical)	2012/
27510	6B76	Plaquemines Parish Sheriff	28128
27549	6B9D	Plaquemines Parish Port Authority	28129
27550	6B9E	Plaquemines Parish Health Department	28130
27618	6BE2	Jefferson Parish Sheriff (Dispatch District	28131
07/10	(5 = 0	1)	28132
27619	6BE3	Jefferson Parish Sheriff (Dispatch District	28133
27420		2)	28134
27620	6BE4	Jefferson Parish Sheriff (Dispatch District 3)	28135 28139
27621	6BE5	Jefferson Parish Sheriff (Dispatch District	28137
2/021	ODLO	4)	20140
27622	6BE6	Jefferson Parish Sheriff Special Events 1	28141
27623	6BE7	Jefferson Parish Sheriff Special Events 2	
27624	6BE8	Jefferson Parish Sheriff Special Events 3	28142
27625	6BE9	Jefferson Parish Sheriff Special Events 4	28143
27626	6BEA	Land Air Sea Emergency Rescue (LASER)	28144
07/07		Marine	28145
27627 27628	6BEB 6BEC	Jefferson Parish Sheriff Traffic 1 Jefferson Parish Sheriff Traffic 2	28146
27620	6BEF	Special Weapons and Tactics	28147
27631	6BFO	Jefferson Parish Sheriff (District 1 Talk)	2014/
27633	6BF1	Jefferson Parish Sheriff (District 2 Talk)	28148
27634	6BF2	Jefferson Parish Sheriff (District 3 Talk)	28149
27635	6BF3	Jefferson Parish Sheriff (District 4 Talk)	28150
27636	6BF4	Jefferson Parish Sheriff (Departmental	28151
		Talk 1)	28152
27637	6BF5	Jefferson Parish Sheriff (Departmental	
07/00	(	Talk 2)	28153
27638	6BF6	Jefferson Parish Sheriff (Reserves)	20154
27639 27640	6BF7 6BF8	West Bank Street Crimes Unit East Bank Street Crimes Unit	28154 28155
27641	6BF9	Land Air Sea Emergency Rescue (LASER)	28156
2/041		Canine	28157
27646	6BFE	Jefferson Parish Sheriff Records	28158
27666	6C12	Jefferson Parish Sheriff Juvenile Assess-	
		ment Center	28159
27669	6C15	Jefferson Parish Sheriff Narcotics (West	
07/00		Bank Unit)	28160
27693 27694	6C2D	Jefferson Parish Correctional Center	28161
27094	6C2E 6D48	Jefferson Parish Correctional Center West Jefferson Emergency Medical	28162 28163
2/ 7/0	0040	Services (Dispatch)	28164
27977	6D49	West Jefferson Emergency Medical	20104
		Services (Tactical 1)	28165
27978	6D4A	West Jefferson Emergency Medical	
		Services Security)	28166
27979	6D4B	West Jefferson Emergency Medical	28167
27980	6D4C	Services (Maintenance) Westwego Emergency Medical Services	28168 28169
2/700	0D4C	(Dispatch)	28170
27981	6D4D	West Jefferson Emergency Medical	20170
27701	02.2	Services (Dispatch Alternate)	28171
27982	6D4E	West Jefferson Emergency Medical	28172
		Services (Supervisor)	
27983	6D4F	West Jefferson Emergency Medical	28173
27984	4 150	Services (Tactical 2)	28174
2/984	6d50	West Jetterson Emergency Medical	28175 28178
27985	6D51	Services (Emergency Room) West Jefferson Emergency Medical	20170
27703	0051	Services (Emergency Room)	28184
27986	6D52	West Jefferson Emergency Medical	28187
		Services (Security)	28188
27987	6D53	West Jefferson Emergency Medical	
		Services (Maintenance)	28189
27988	6D54	West Jefferson Emergency Medical	00100
27989	6D55	Services (Operations 1)	28190 28199
2/909	0000	West Jefferson Emergency Medical	28200
27990	6D56	Services (Operations 2) West Jefferson Emergency Medical	20200
2///0	0050	Services (Operations 3)	28201
27991	6D57	West Jefferson Emergency Medical	20201
		Services (Operations 4)	28202
28026	6D7A	East Jefferson Emergency Medical Ser-	28203
		vices (Dispatch)	28204
28027	6D7B	East Jefferson Emergency Medical Ser-	28237
		vices (Tactical 1)	28238
28027 28028	6D7B 6D7C	vices (Tactical 1) East Jefferson Emergency Medical Ser-	28238 28239
28028		vices (Tactical 1) East Jefferson Emergency Medical Ser- vices (Dispatch Alternate)	28238 28239 28241
	6D7C	vices (Tactical 1) East Jefferson Emergency Medical Ser- vices (Dispatch Alternate) East Jefferson Emergency Medical Ser-	28238 28239
28028	6D7C	vices (Tactical 1) East Jefferson Emergency Medical Ser- vices (Dispatch Alternate)	28238 28239 28241

vices (Operations 1) 6D85 East Jefferson Emergency Medical Services (Operations 2) 6D86 Jefferson Parish Mobility Impaired Transit System 6DDE Jefferson Parish Fire District 1 (Tactical) 6DDF Jefferson Parish Fire (Hazardous Materials) Jefferson Parish Fire District 2 (Tactical) 6DE0 6DE1 Jefferson Parish Fire District 3 (Tactical) 6DE2 Jefferson Parish Fire District 4 (Tactical) 6DE3 Jefferson Parish Fire District 5 (Tactical) 6DE4 Jefferson Parish Fire District 6 (Tactical) 6DE5 Jefferson Parish Fire District 7 (Tactical) 6DE6 Jefferson Parish Fire District 8 (Tactical) 6DE7 Jefferson Parish Fire District 9 (Tactical) 6DFB Jefferson Parish Fire District 1 (Dispatch) Jefferson Parish Fire District 1 (Tactical 6DEC Jefferson Parish Fire District 1 (Tactical 6DFD 31 **6DFF** Jefferson Parish Fire District 1 (Private) 6DFF Jefferson Parish Fire District 1 (Chief) 6DF0 Jefferson Parish Fire Alarms (Dispatch) 6DF1 Jefferson Parish Fire District 2 (Dispatch) 6DF2 Jefferson Parish Fire District 2 (Tactical 6DF3 Jefferson Parish Fire District 2 (Tactical 6DF4 Jefferson Parish Fire District 2 (Talk) 6DF5 Jefferson Parish Fire District 2 (Private) 6DF6 Jefferson Parish Fire District 2 (Chief) 6DF7 Jefferson Parish Fire District 3 (Dispatch) 6DF8 Jefferson Parish Fire District 3 (Tactical 6DF9 Jefferson Parish Fire District 3 (Tactical 31 Jefferson Parish Fire District 3 (Talk) 6DFA 6DFB Jefferson Parish Fire District 3 (Private) 6DFC Jefferson Parish Fire District 3 (Chief) 6DFD Jefferson Parish Fire District 4 (Dispatch) 6DFE Jefferson Parish Fire District 4 (Tactical 6DFF Jefferson Parish Fire District 4 (Tactical 31 6E00 Jefferson Parish Fire District 4 (Talk) 6E01 Jefferson Parish Fire District 4 (Private) 6E02 Jefferson Parish Fire District 4 (Chief) Jefferson Parish Fire District 5 (Dispatch) 6E03 Jefferson Parish Fire District 5 (Tactical 6F04 6E05 Jefferson Parish Fire District 5 (Tactical 6F06 Jefferson Parish Fire District 5 (Talk) 6E07 Jefferson Parish Fire District 5 (Private) 6E08 Jefferson Parish Fire District 5 (Chief) 6E09 Jefferson Parish Fire District 6 (Dispatch) Jefferson Parish Fire District 6 (Tactical 6E0A 6EOB Jefferson Parish Fire District 6 (Officer) 6E0C Jefferson Parish Fire District 6 (Tactical 6E0D Jefferson Parish Fire District 6 (Private) Jefferson Parish Fire District 6 (Chief) 6E0E 6E0F Jefferson Parish Fire District 7 (Dispatch) 6E12 Jefferson Parish Fire District 7 (Tactical Jefferson Parish Fire District 7 (Chief) 6F18 6E1B Jefferson Parish Fire District 8 (Dispatch) 6E1C Jefferson Parish Fire District 8 (Tactical 6E1D Jefferson Parish Fire District 8 (Tactical 6E1E Jefferson Parish Fire District 8 (Private) 6E27 Jefferson Parish Fire District 9 (Dispatch) 6E28 Jefferson Parish Fire District 9 (Tactical 6E29 Jefferson Parish Fire District 9 (Tactical Jefferson Parish Fire District 9 (Talk) 6E2A Jefferson Parish Fire District 9 (Private) 6E2B Jefferson Parish Fire District 9 (Chief) 6E2C 6F4D Jefferson Parish Fire District 5 (Officer) 6F4F Jefferson Parish Fire District 6 (Chief 2) 6E4F Jefferson Parish Fire District 5 (Chief 2) 6F51 Jefferson Parish Fire District 1 (Talk) 6ED5 Jefferson Parish Fire District 7 (Tactical 1)

6D84

East Jefferson Emergency Medical Ser-

<ul> <li>4 6ED6 Jefferson Parish Fire District 8 (Tacical 1)</li> <li>29296 7270 New Orleans Police District 9 Talk</li> <li>28400 6EF0 Jefferson Parish Fire District 7 (Dispatch)</li> <li>28529 6771 St. Bernard Parish Sheriff (Dispatch)</li> <li>28530 672 St. Bernard Parish Sheriff (Dispatch)</li> <li>2857 67A St. Bernard Parish Fireground 1</li> <li>29421 72ED New Orleans Police Special 2</li> <li>2857 67A St. Bernard Parish Fireground 1</li> <li>29422 72E New Orleans Police Special 3</li> <li>2857 67A St. Bernard Parish Fireground 2</li> <li>28483 708A Plaquemines Parish Sheriff</li> <li>2955 733 New Orleans Fire Fireground 3A</li> <li>28900 7065 Plaquemines Parish Fireground 5</li> <li>28910 67A Plaquemines Parish Fireground 5</li> <li>28920 7065 Plaquemines Parish Fireground 5</li> <li>28917 7057 Plaquemines Parish Fireground 5</li> <li>28918 67A Plaquemines Parish Firegloptoch South</li> <li>2955 7337 New Orleans Fire Fireground 5A</li> <li>2956 7371 New Orleans Fire Fireground 5A</li> <li>2956 7373 New Orleans Fire Fireground 5A</li> <li>2957 7375 New Orleans Fire Fireground 5A</li> <li>2958 736 New Orleans Fire Fireground 5A</li> <li>2956 7371 New Orleans Fire Fireground 5A</li> <li>2957 7375 New Orleans Fire Fireground 5A</li> <li>2956 7373 New Orleans Fire Fireground 10A</li> <li>2957 7375 New Orleans Fire Fireground 10A</li> <li>2958 7376 New Orleans Fire Fireground 10A</li> <li>2957 7375 New Orleans Fire Fireground 10A</li> <li>2956 7374 New Orleans Fire Fireground 12A</li> <li>2956 7374 New Orleans Fire Fireground 12A</li> <li>2957 7375 New Orleans Fire Fireground 12A</li> <li>2956 7374 New Orleans Fire Fireground 12A</li> <li>2956 7374 New Orleans Fire Fireground 12A</li> <li>2957 7375 New Orleans Fire Fireground 12A</li> <li>2958 7376 New Orleans Fire Fireground 12A</li> <li>2957 7378 New Orleans Fire Fireground 12A</li> <li>2956 7374 New Orleans Fire</li></ul>							
284006EFOJefferson Parish Fire District 7 (Dispatch)2933729ANew Orleans Police All City 1285296FA0St. Bernard Parish Sheriff (Dispatch)2942072ECNew Orleans Police Special 1285766FA0St. Bernard Parish Fireground 12942172ECNew Orleans Police Special 3285776FA1St. Bernard Parish Fireground 12942272EFNew Orleans Police Special 3285786FA2St. Bernard Parish Fireground 22942372EFNew Orleans Police Special 3285887088Plaquemines Parish Sheriff29551736FNew Orleans Fire Fireground 3A2890170E5Plaquemines Parish Sheriff29551737CNew Orleans Fire Fireground 3A2890270E6Plaquemines Parish Fire (Dispatch North)295537371New Orleans Fire Fireground 3A2891070E7Plaquemines Parish Firegrey Medical Services295577373New Orleans Fire Fireground 3A2891770F6Plaquemines Parish Port Authority Plaquemines Parish Fort 20295577373New Orleans Fire Fireground 1A28923710EPlaquemines Parish Fort 20295577378New Orleans Fire Fireground 1A2892471CFPlaquemines Parish Fort 20295577378New Orleans Fire Fireground 1A2952771F8New Orleans International Airport (Police Dispatch)295677374New Orleans Fire Fireground 1A295277258New Orleans International Airport (Fireground)295677378	28374	6ED6	Jefferson Parish Fire District 8 (Tactical	29295	726F	New Orleans Police District 7 Talk	
285296F71St. Bernard Parish Sheriff29387298New Orleans Police Special 1285766FA0St. Bernard Parish Fireground 12942072ECNew Orleans Police Special 3285776FA1St. Bernard Parish Fireground 12942172ECNew Orleans Police Special 3285786FA2St. Bernard Parish Fireground 32942272EFNew Orleans Police Special 4285806FA3St. Bernard Parish Fireground 32942472FCNew Orleans Police Special 62868670BAFlaquemines Parish Fireground 429425737New Orleans Fire Fireground 2A2888670BAPlaquemines Parish Fire (Dispatch North)29551737New Orleans Fire Fireground 4A2890170E5Plaquemines Parish Fire (Dispatch North)29555737New Orleans Fire Fireground 4A2890270E6Plaquemines Parish Firegrency Medical Services295567374New Orleans Fire Fireground 4A2891770F5Plaquemines Parish Firery Plaquemines Parish Emergency Medical Services295577376New Orleans Fire Fireground 10A2892470FCPlaquemines Parish Firery Plaquemines Parish Aimal Control Plaquemines Parish Aimal Control Plaqu			1)	29296	7270	New Orleans Police District 8 Talk	
285296F71St. Bernard Parish Sheriff29387298New Orleans Police Special 1285766FA0St. Bernard Parish Fireground 12942072ECNew Orleans Police Special 3285776FA1St. Bernard Parish Fireground 12942172ECNew Orleans Police Special 3285786FA2St. Bernard Parish Fireground 32942272EFNew Orleans Police Special 4285806FA3St. Bernard Parish Fireground 32942472FCNew Orleans Police Special 62868670BAFlaquemines Parish Fireground 429425737New Orleans Fire Fireground 2A2888670BAPlaquemines Parish Fire (Dispatch North)29551737New Orleans Fire Fireground 4A2890170E5Plaquemines Parish Fire (Dispatch North)29555737New Orleans Fire Fireground 4A2890270E6Plaquemines Parish Firegrency Medical Services295567374New Orleans Fire Fireground 4A2891770F5Plaquemines Parish Firery Plaquemines Parish Emergency Medical Services295577376New Orleans Fire Fireground 10A2892470FCPlaquemines Parish Firery Plaquemines Parish Aimal Control Plaquemines Parish Aimal Control Plaqu	28400	6FF0	· · · · · · · · · · · · · · · · · · ·				
285306F72St. Bernard Parish File [Dispatch]2742172EDNew Orleans Police Special 1285766FA3St. Bernard Parish Fireground 12421272EDNew Orleans Police Special 3285766FA3St. Bernard Parish Fireground 22942372EFNew Orleans Police Special 4285776FA3St. Bernard Parish Fireground 42942472EFNew Orleans Police Special 5285806FA4St. Bernard Parish Fireground 42942172EFNew Orleans File Fireground 2A286807088Plaquemines Parish Fire [Dispatch North]295537371New Orleans Fire Fireground 4A2800170E5Plaquemines Parish Fire [Dispatch North]295557374New Orleans Fire Fireground 4A2801770F5Plaquemines Parish Emergency Medical295557374New Orleans Fire Fireground 4A2891770F5Plaquemines Parish Emergency Operations295567376New Orleans Fire Fireground 11A289237106Plaquemines Parish International Airport (Fire Parishch)295647372New Orleans Fire Fireground 122917771F8New Orleans International Airport (Fire Parispatch)295647380New Orleans Fireground 32917771F0New Orleans International Airport (Fire Parispatch)295677380New Orleans Fire Fireground 42917771F8New Orleans International Airport (Fire Parispatch)295677376New Orleans Fire Fireground 32917771F8New Orleans International Airport (Fi							
285766FA0St. Bernard Parish Fireground 12942172EDNew Orleans Police Special 2285766FA1St. Bernard Parish Fireground 32942372EFNew Orleans Police Special 3285766FA3St. Bernard Parish Fireground 32942372EFNew Orleans Police Special 4285806FA4St. Bernard Parish Fireground 32942472F0New Orleans Police Special 4285806FA5St. Bernard Parish Fireground 5294257376New Orleans Fire Fireground 2A2885870B4Plaquemines Parish Fire [Dispatch North)295517376New Orleans Fire Fireground 3A2890170F4Plaquemines Parish Emergency Medical295557374New Orleans Fire Fireground 4A2890270F4Plaquemines Parish Emergency Medical295577376New Orleans Fire Fireground 4A2891770F5Plaquemines Parish Emergency Opera- forac Center295577377New Orleans Fire Fireground 1A2892370F8Plaquemines Parish Emergency Opera- forac Center295577377New Orleans Fire Fireground 1289337107Plaquemines Parish Entergroup295677378New Orleans Fire Fireground 32917771F8New Orleans International Airport (Fire Dispatch)295677372New Orleans Fire Fireground 42918071FCNew Orleans Police Dispatch 129577738New Orleans Fire Fireground 4292577249New Orleans Police Dispatch 129577738New Orleans Fire Fireground							
28577       6FA1       St. Bernard Parish Fireground 1       29422       72EE       New Orleans Police Special 3         28578       6FA2       St. Bernard Parish Fireground 4       29423       72EF       New Orleans Police Special 5         28580       6FA4       St. Bernard Parish Fireground 4       29424       72F0       New Orleans Police Special 5         28580       6FA4       St. Bernard Parish Fireground 4       29423       72EF       New Orleans Police Special 5         28858       7088       Plaquemines Parish Fireground 4       29553       7371       New Orleans Fire Fireground 5A         28910       70E4       Plaquemines Parish Firer(Dispatch North)       29555       7373       New Orleans Fire Fireground 4A         28917       70F4       Plaquemines Parish Firergency Medical       29555       7374       New Orleans Fire Fireground 4A         28923       70F2       Plaquemines Parish Fort Authority       29556       7374       New Orleans Fire Fireground 1A         28934       7106       Plaquemines Parish Fort Authority       29556       7374       New Orleans Fire Fireground 1A         28933       7107       Plaquemines Parish Arimotional Airport (Fire       29562       7374       New Orleans Fire Fireground 3         29177       71F8       New Orleans							
285786FA25t. Bernard Parish Fireground 22942372FFNew Orleans Police Special 3285806FA4St. Bernard Parish Fireground 42942427E0New Orleans Police Special 5285806FA4St. Bernard Parish Fireground 52942572F1New Orleans Police Special 62885670BAPlaquemines Parish Fireground 5295577370New Orleans Fire Fireground 2A2885870BAPlaquemines Parish Fire [Dispatch North)295537371New Orleans Fire Fireground 3A2891070F5Plaquemines Parish Fire (Dispatch North)295547373New Orleans Fire Fireground 1A2891770F5Plaquemines Parish Emergency Medical295577374New Orleans Fire Fireground 10A2892370F6Plaquemines Parish Ferry295587374New Orleans Fire Fireground 11A2892370F7Plaquemines Parish Arimal Control295567374New Orleans Fire Fireground 122917671F8New Orleans International Airport295667375New Orleans Fire Fireground 32917771F9New Orleans International Airport295677375New Orleans Fireground 42917771F1New Orleans International Airport295677376New Orleans Fireground 42917771F1New Orleans Police Dispatch295677376New Orleans Fire Fireground 32917771F1New Orleans International Airport295677376New Orleans Fire Fireground 42917771F1New Orleans							
285796FA3St. Bernard Parish Fireground 32942472F0New Orleans Police Special 5285806FA4St. Bernard Parish Fireground 42942572F1New Orleans Police Special 6288587088Plaquemines Parish Sheriff29551736New Orleans Fire Fireground 2A2890170E5Plaquemines Parish Sheriff29552737New Orleans Fire Fireground 3A2890170E6Plaquemines Parish Emergency Medical295557374New Orleans Fire Fireground 5A2891670F4Plaquemines Parish Emergency Medical295557373New Orleans Fire Fireground 4A2891770F5Plaquemines Parish Emergency Medical295577375New Orleans Fire Fireground 1A2892470FCPlaquemines Parish Emergency Operations295567374New Orleans Fire Fireground 11A289237106Plaquemines Parish Animal Control295647372New Orleans Fire Fireground 12A289347106Plaquemines Parish Animal Control295647372New Orleans Fire Fireground 12A2917671F8New Orleans International Airport295677374New Orleans Fireground 22917771F9New Orleans International Airport (Fire295677374New Orleans Fireground 32917871FANew Orleans International Airport (Fire295677374New Orleans Fireground 42917971FBNew Orleans International Airport (Fire295677378New Orleans Fire Groupad 42917971FB<	28577	6FA1	St. Bernard Parish Fireground 1	29422		New Orleans Police Special 3	
285806FA4St. Bernard Parish Fireground 42942572F1New Orleans Police Special 6285816FA4St. Bernard Parish Fireground 42942572F1New Orleans Police Special 6286567058Plaquemines Parish Sheriff29551736FNew Orleans Fire Fireground 3A2890170E5Plaquemines Parish Sheriff295577371New Orleans Fire Fireground 5A2891270E6Plaquemines Parish Sheriff295577373New Orleans Fire Fireground 5A2891470F4Plaquemines Parish Emergency Medical295567374New Orleans Fire Fireground 5A2892370F8Plaquemines Parish Emergency Opera- tions Center295577377New Orleans Fire Fireground 10A289247106Plaquemines Parish Animal Control295617378New Orleans Fire Fireground 12A289347106Plaquemines Parish Animal Control295627371New Orleans Fire Greground 22917771F8New Orleans International Airport295667372New Orleans Fireground 32917771F9New Orleans International Airport295667378New Orleans Fireground 42917871FANew Orleans International Airport295667378New Orleans Fireground 52917971FBNew Orleans International Airport295677378New Orleans Fireground 62917971FANew Orleans International Airport29567738New Orleans Fire Ginapath292577258New Orleans Police Dispa	28578	6FA2	St. Bernard Parish Fireground 2	29423	72EF	New Orleans Police Special 4	
285806FA4St. Bernard Parish Fireground 42942572F1New Orleans Police Special 6285816FA4St. Bernard Parish Fireground 4295173GFNew Orleans Fire Fireground 2A2885870BAPlaquemines Parish Sheriff295173GFNew Orleans Fire Fireground 3A2890170E5Plaquemines Parish Sheriff295577371New Orleans Fire Fireground 4A2890270E6Plaquemines Parish Emergency Medical295577373New Orleans Fire Fireground 5A2891770F5Plaquemines Parish Emergency Medical295577375New Orleans Fire Fireground 9A2892370FBPlaquemines Parish Emergency Opera- tions Center295617378New Orleans Fire Fireground 12A289347106Plaquemines Parish Animal Control295627377New Orleans Fire Dispatch289347107Plaquemines Parish Animal Control295637378New Orleans Fire Greground 22917871FANew Orleans International Airport29566737BNew Orleans Fireground 32917971FBNew Orleans International Airport29566737BNew Orleans Fireground 42917971FANew Orleans International Airport29566737BNew Orleans Fireground 52917971FBNew Orleans International Airport29567737BNew Orleans Fireground 4292577248New Orleans Police Dispatch 129577738New Orleans Fire Guanda29277725DNew Orleans Police Dispatc	28579	6FA3	St. Bernard Parish Firearound 3	29424	72F0	New Orleans Police Special 5	
28516FA5St. Bernard Parish Fireground 528856708APlaquemines Parish Sheriff29551736FNew Orleans Fire Fireground 3A2890170E5Plaquemines Parish Sheriff295527370New Orleans Fire Fireground 3A2890170E6Plaquemines Parish Sheriff295537371New Orleans Fire Fireground 4A2891270F6Plaquemines Parish Emergency Medical295557373New Orleans Fire Fireground 5A2891770F5Plaquemines Parish Emergency Medical295577375New Orleans Fire Fireground 9A2892370F8Plaquemines Parish Emergency Opera- tions Center295567377New Orleans Fire Fireground 10A289247106Plaquemines Parish Animal Control295567377New Orleans Fire Fireground 12A289357116New Orleans International Airport29566737ENew Orleans Fire Fireground 42917771F8New Orleans International Airport (Fire Dispatch)295677371New Orleans Fireground 42917871FCNew Orleans International Airport (Fire Dispatch)2957738New Orleans Fireground 62917871FBNew Orleans International Airport (Fire Dispatch)29577381New Orleans Fire Group da2917971FBNew Orleans Police Dispatch 129577381New Orleans Fire Group da2917971FBNew Orleans Police Dispatch 2295677371New Orleans Fire Group da2917971FBNew Orleans Police Dispatch 1<	28580			29425	72F1		
288567088Plaquemines Parish Sheriff2951736FNew Orleans Fire Fireground 2A2885870BAPlaquemines Parish Sheriff29517370New Orleans Fire Fireground 3A2890170E6Plaquemines Parish Fire (Dispatch North)295537371New Orleans Fire Fireground AA2891270E6Plaquemines Parish Emergency Medical295557373New Orleans Fire Fireground AA2892770F5Plaquemines Parish Emergency Oper- tions Center295587376New Orleans Fire Fireground 10A289337107Plaquemines Parish Ferry tons Center295607378New Orleans Fire Fireground 12A289347107Plaquemines Parish Animal Control (Emergency)295657377New Orleans Fire Fireground 12A289347107Plaquemines Parish Animal Control (Police Dispatch)295657378New Orleans Fire Gregorund 22917871FANew Orleans International Airport (Fireground)295677376New Orleans Fireground 42917971FANew Orleans International Airport (Fireground)295677378New Orleans Fireground 4292577248New Orleans International Airport (Fireground)295777380New Orleans Fire Ground 6292777250New Orleans Police Dispatch 1295777380New Orleans Fire Ground 6292777250New Orleans Police Dispatch 2295777380New Orleans Fire Ground 6292777250New Orleans Police Dispatch 3297977380<				27 .20	/		
28858708APlaquemines Parish Sheriff295527370New Orleans Fire Fireground 3A2890170E5Plaquemines Parish Fire (Dispatch North)295537371New Orleans Fire Fireground 5A2891670F4Plaquemines Parish Emergency Medical295557373New Orleans Fire Fireground 6A2891770F5Plaquemines Parish Emergency Medical295567374New Orleans Fire Fireground 6A2892370F6Plaquemines Parish Emergency Opera- tions Center295507374New Orleans Fire Fireground 1A2892470FCPlaquemines Parish Animal Control295617379New Orleans Fire Fireground 1A289347106Plaquemines Parish Animal Control295617379New Orleans Fire Fireground 1A289357107Plaquemines Parish Animal Control295647376New Orleans Fire Fireground 32917871F8New Orleans International Airport (Police Dispatch)295677378New Orleans Fireground 42917871FANew Orleans International Airport (Police Dispatch)29570738New Orleans Fireground 32917871FCNew Orleans International Airport (Fireground)29571738New Orleans Fire Gromand 4292577249New Orleans International Airport (Fireground)29570738New Orleans Fire Gromand 3292577249New Orleans International Airport (Fireground)295717380New Orleans Fire Gromand 3292577257New Orleans Police Dispatch 12				20551	7245	Now Orlagna Eira Eiragraund 24	
2890170E5Plaquemines Parish Fire (Dispatch North)295537371New Orleans Fire Fireground 4A2890270E6Plaquemines Parish Emergency Medical295557372New Orleans Fire Fireground 6A2891770F5Plaquemines Parish Emergency Medical295557373New Orleans Fire Fireground 6A2892770FBPlaquemines Parish Port Authority295557373New Orleans Fire Fireground 10A2892370FBPlaquemines Parish Port Authority295567377New Orleans Fire Fireground 12A2892470FCPlaquemines Parish Ferry295607378New Orleans Fire Fireground 12A289347106Plaquemines Parish Animal Control295617378New Orleans Fire Goperations289347107Plaquemines Parish Animal Control295637370New Orleans Fire ground 22917771F8New Orleans International Airport (Fire Department)295667375New Orleans Fireground 42917871FANew Orleans International Airport (Fire Department)29567738New Orleans Fire (Information)2917971FBNew Orleans International Airport (Fire Department)29567738New Orleans Fire Ground 9292577249New Orleans Police Dispatch 129577738New Orleans Fire Gousous Meterials292777248New Orleans Police Dispatch 2295777380New Orleans Fire Gousous Meterials292777258New Orleans Police Dispatch 3297077407New Orleans Fi							
2890270E6Plaquemines Parish Fire (Dispatch South) Services295547372New Orleans Fire Fireground SA2891770F5Plaquemines Parish Emergency Medical Services295557373New Orleans Fire Fireground GA2892370FBPlaquemines Parish Emergency Opera- tions Center295567377New Orleans Fire Fireground 10A2892370FCPlaquemines Parish Emergency Opera- tions Center295567377New Orleans Fire Fireground 12A289347106Plaquemines Parish Animal Control295667378New Orleans Fire Operations289347107Plaquemines Parish Animal Control295667370New Orleans Fire Fireground 22917671F8New Orleans International Airport (Fireground)295667370New Orleans Fireground 32917771F9New Orleans International Airport (Fireground)295677378New Orleans Fireground 42917871FANew Orleans International Airport (Fireground)295677380New Orleans Fireground 52917971FBNew Orleans International Airport (Fireground)295717380New Orleans Fire Ground 6292577249New Orleans Police Dispatch 1295717380New Orleans Fire Ground 10292577258New Orleans Police Dispatch 229577738New Orleans Fire Supervisors292777257New Orleans Police Dispatch 3297077407New Orleans Fire Supervisors292877260New Orleans Police Dispatch 4<							
2891670F4Plaquemines Parish Emergency Medical Services (Dispatch)295557373New Orleans Fire Fireground 8A 295562891770F5Plaquemines Parish Emergency Medical Services295577374New Orleans Fire Fireground 9A 295572892370F6Plaquemines Parish Emergency Opera- tions Center295577374New Orleans Fire Fireground 10A 29557289347106Plaquemines Parish Ferry (Emergency)295617377New Orleans Fire Fireground 11A 29567289357107Plaquemines Parish Animal Control (Emergency)295627374New Orleans Fire Fireground 12A 295612917671F8New Orleans International Airport (Folice Dispatch)295647372New Orleans Fireground 3 295672917871FANew Orleans International Airport (Fireground)295707380New Orleans Fireground 6 295772918071FCNew Orleans International Airport (Fireground)295777380New Orleans Fire Grandous Materials 29577292577248New Orleans International Airport (Fireground)295777381New Orleans Fire Grandous Materials 29577292777258New Orleans Police Duspatch 1 29277295777380New Orleans Fire Grandous Materials 29577292777256New Orleans Police Dispatch 5 2297077340New Orleans Fire Supervisors 2292777256New Orleans Police Dispatch 5 2297077404New Orleans Fire Supervisors 2292877260 </td <td></td> <td></td> <td></td> <td></td> <td></td> <td></td>							
ServicesServices295567374New Orleans Fire Fireground 9A2891770F5Plaquemines Parish Emergency Medical295577375New Orleans Fire Fireground 10A2892370F6Plaquemines Parish Ferry295597377New Orleans Fire Fireground 11A2892470FCPlaquemines Parish Animal Control295617378New Orleans Fire Fireground 12A289347106Plaquemines Parish Animal Control295627378New Orleans Fire Sireground 22917671F8New Orleans International Airport29564737CNew Orleans Fireground 42917771F9New Orleans International Airport (Fire29566737FNew Orleans Fireground 52917871FANew Orleans International Airport (Fire295677381New Orleans Fireground 62917971FBNew Orleans International Airport (Fire295677382New Orleans Fireground 62917971FCNew Orleans International Airport (Fire295777381New Orleans Fireground 102917971FCNew Orleans Police Duty Desk295777382New Orleans Fire Control292577248New Orleans Police Duty Desk295777380New Orleans Fire Supervisors292777250New Orleans Police Dispatch 1295777380New Orleans Fire Supervisors292777256New Orleans Police Dispatch 5297077407New Orleans Eire Supervisors292777256New Orleans Police Dispatch 7298007468							
2891770F5Plaquemines Parish Emergency Medical Services295577375New Orleans Fire Fireground 10A 295582892470FCPlaquemines Parish Port Authority Plaquemines Parish Ferry 29535295597377New Orleans Fire Fireground 11A 29559289347106Plaquemines Parish Ferry Plaquemines Parish Animal Control (Emergency)29562737ANew Orleans Fire Dispatch 29563289347106Plaquemines Parish Ferry Plaquemines Parish Animal Control (Emergency)29564737New Orleans Fire Governal 2 295642917671F8New Orleans International Airport (Police Dispatch)29565737New Orleans Fireground 3 295642917871FANew Orleans International Airport (Police Dispatch)295647380New Orleans Fireground 4 295642917971FBNew Orleans International Airport (Fireground)29577738New Orleans Fireground 10 295772917971FANew Orleans International Airport (Fireground)295777380New Orleans Fireground 8 2957729277724BNew Orleans Police Duy Desk (Fireground)295777380New Orleans Fire Command 2957729274725ANew Orleans Police Dispatch 3 29277725FNew Orleans Police Dispatch 4 2927729707407New Orleans Energency Medical Services 29270292867260New Orleans Police Dispatch 9 New Orleans Police Dispatch 9 292887469New Orleans Police Dispatch 9 298077469New Orleans Harbor Police 29307 </td <td>28916</td> <td>70F4</td> <td>Plaquemines Parish Emergency Medical</td> <td>29555</td> <td>7373</td> <td>New Orleans Fire Fireground 6A</td>	28916	70F4	Plaquemines Parish Emergency Medical	29555	7373	New Orleans Fire Fireground 6A	
2891770F5Plaquemines Parish Emergency Medical Services295577375New Orleans Fire Fireground 9A Services2892370FBPlaquemines Parish Port Authority Plaquemines Parish Emergency Opera- tions Center295597377New Orleans Fire Fireground 10A289347106Plaquemines Parish Ferry Plaquemines Parish Animal Control29562737ANew Orleans Fire Dispatch289357107Plaquemines Parish Animal Control29564737CNew Orleans Fire Operations289347106Plaquemines Parish Animal Control29564737DNew Orleans Fire Operations2917671F8New Orleans International Airport (Police Dispatch)29564737DNew Orleans Fireground 32917971F8New Orleans International Airport (Police Dispatch)29567738New Orleans Fireground 42917971F8New Orleans International Airport (Fireground)29577738New Orleans Fireground 62917971F8New Orleans International Airport (Fireground)29577738New Orleans Fireground 102918071FCNew Orleans Police Duy Desk (Fireground)29577738New Orleans Fire Command 29577292777249New Orleans Police Dispatch 1 2927729707404New Orleans Fire Command 29777292777255New Orleans Police Dispatch 3 2927729707407New Orleans Energency Medical Services 29800292867265New Orleans Police Dispatch 4 29278297077469<			Services (Dispatch)	29556	7374	New Orleans Fire Fireground 8A	
Services2955737New Orleans Fire Fireground 10A2892370FCPlaquemines Parish Emergency Opera- tions Center29560737New Orleans Fire Fireground 11A289347106Plaquemines Parish Animal Control29561737New Orleans Fire Fireground 12A289347106Plaquemines Parish Animal Control29561737New Orleans Fire Operations289357107Plaquemines Parish Animal Control29562737New Orleans Fire Operations2917671F8New Orleans International Airport (Police Dispatch)29565737New Orleans Fireground 32917771F9New Orleans International Airport (Fire Department)295667380New Orleans Fireground 62917971FCNew Orleans International Airport (Fire Department)295707381New Orleans Fireground 102918071FCNew Orleans International Airport (Fire Department)295777383New Orleans Fire Intercorund 8292577248New Orleans International Airport (Fire Department)295777386New Orleans Fire Ground 10292577248New Orleans Police Dispatch 1295777386New Orleans Fire Supervisors292577248New Orleans Police Dispatch 2297077404New Orleans Fire Supervisors29277725DNew Orleans Police Dispatch 5297177407New Orleans Fire Supervisors29277725DNew Orleans Police Dispatch 5297177407New Orleans Fire Supervisors	28917	70F5		29557	7375	New Orleans Fire Fireground 9A	
2892370FBPlaquemines Parish Port Authority Plaquemines Parish Emergency Opera- tions Center295597377New Orleans Fire Fireground 11A 2956011A 29560289347106Plaquemines Parish Emergency Opera- tions CenterPlaquemines Parish Animal Control295617378New Orleans Fire Fireground 12A289347106Plaquemines Parish Animal Control295617377New Orleans Fire proground 22977671F8New Orleans International Airport (Police Dispatch)29565737DNew Orleans Fireground 42917871FANew Orleans International Airport (Police Dispatch)29566737FNew Orleans Fireground 52917871FCNew Orleans International Airport (Fireground)295677378New Orleans Fireground 62917971FBNew Orleans International Airport (Fireground)295677380New Orleans Fireground 102918071FCNew Orleans International Airport (Fireground)295777385New Orleans Fireground 9292577248New Orleans Police Dispatch 1295777385New Orleans Fire Supervisors29277725DNew Orleans Police Dispatch 4297007404New Orleans Emergency Medical Ser- vices292877267New Orleans Police Dispatch 7298007468New Orleans Harbor Police292877267New Orleans Police Dispatch 7298007468New Orleans Harbor Police292877267New Orleans Police Dispatch 7298007468New Orle							
2892470FCPlaquemines Parish Emergency Ópera- tions Center295607378New Orleans Fire Fireground 12A289347106Plaquemines Parish Ferry295617378New Orleans Fire Operations289357107Plaquemines Parish Animal Control295637378New Orleans Fire Operations2917671F8New Orleans International Airport29564737CNew Orleans Fireground 22917771F9New Orleans International Airport (Fire Dispatch)29567737ENew Orleans Fireground 42917971FBNew Orleans International Airport (Fire Department)295707382New Orleans Fireground 92918071FCNew Orleans International Airport (Fireground)295777385New Orleans Fire Gractical)292577249New Orleans Police Duty Desk295777386New Orleans Fire Command292577249New Orleans Police Dispatch 1295777386New Orleans Fire Command292777258New Orleans Police Dispatch 2297777380New Orleans Emergency Medical Ser- vices29277725DNew Orleans Police Dispatch 5297097407New Orleans Emergency Medical Ser- vices29277725DNew Orleans Police Dispatch 5297097407New Orleans Emergency Medical Ser- vices29277725DNew Orleans Police Dispatch 5298007469New Orleans Harbor Police292887264New Orleans Police Dispatch 9298007464New Orleans Harbor Poli	28023	ZOER					
<ul> <li>tions Center</li> <li>28934 7106 Plaquemines Parish Ferry</li> <li>28935 7107 Plaquemines Parish Animal Control</li> <li>29176 71F8 New Orleans International Airport (Emergency)</li> <li>29177 71F9 New Orleans International Airport (Police Dispatch)</li> <li>29178 71FA New Orleans International Airport (Fire Dispatch)</li> <li>29179 71FB New Orleans International Airport (Fire Department)</li> <li>29180 71FC New Orleans International Airport (Fire Department)</li> <li>29180 71FC New Orleans International Airport (Fire Operations International Airport (Fire Operations)</li> <li>29180 71FC New Orleans International Airport (Fire Operations)</li> <li>29257 7249 New Orleans Police Duby Desk</li> <li>29277 7248 New Orleans Police Dispatch 1</li> <li>29275 7248 New Orleans Police Dispatch 1</li> <li>29275 7250 New Orleans Police Dispatch 2</li> <li>29277 7250 New Orleans Police Dispatch 3</li> <li>29277 7250 New Orleans Police Dispatch 4</li> <li>29278 7256 New Orleans Police Dispatch 5</li> <li>29278 7265 New Orleans Police Dispatch 6</li> <li>29288 7266 New Orleans Police Dispatch 9</li> <li>29288 7268 New Orleans Police Dispatch 9</li> <li>29289 7264 New Orleans Police Dispatch 9</li> <li>29280 7264 New Orleans Police Di</li></ul>							
289347106Plaquemines Parish Ferry Plaquemines Parish Animal Control Plaquemines Parish Animal Control Plaquemines Parish Animal Control (Emergency)29562737A Plaquemines Parish New Orleans Fire Jispatch New Orleans Fireground 3 (295652917671F8New Orleans International Airport (Police Dispatch)29565737D (29567New Orleans Fireground 4 (295672917871FANew Orleans International Airport (Fire Dispatch)29567737E (Police Dispatch)New Orleans Fireground 6 (295672917971FBNew Orleans International Airport (Fire Department)295777380 (29577New Orleans Fire Ground 10 (295772918071FCNew Orleans Police Duty Desk (Fireground)295777380 (New Orleans Fire Command (29577New Orleans Fire Gradical) (2957729274725ANew Orleans Police Dispatch 1 (Fireground)295777389 (New Orleans Fire Command (29577New Orleans Fire Command (2957729274725CNew Orleans Police Dispatch 1 (2927729707407 (New Orleans Fire Command (2970729274725CNew Orleans Police Dispatch 4 (29280297077407 (New Orleans Harbor Police (Dispatch))292847267New Orleans Police Dispatch 10 (292877267New Orleans Police Dispatch 9 (29288292847267New Orleans Police Dispatch 10 (29288New Orleans Police Dispatch 10 (292887266New Orleans Police Dispatch 10 (29288292827266New Orleans Police Dispatch 10 (29288New Orleans Police D	20924	/UFC					
289357107Plaquemines Parish Animal Control New Orleans International Airport (Emergency)29563737BNew Orleans Fireground 2 295652917771F9New Orleans International Airport (Police Dispatch)29566737ENew Orleans Fireground 42917771F9New Orleans International Airport (Police Dispatch)29567737BNew Orleans Fireground 42917871FANew Orleans International Airport (Fire Department)295677381New Orleans Fireground 82917971FBNew Orleans International Airport (Fire Department)295707382New Orleans Fireground 92917971FCNew Orleans International Airport (Fire Orleans Police Dispatch 1295727383New Orleans Fire (Information)2918071FCNew Orleans Police Dispatch 1295737385New Orleans Fire (Tactical)292777259New Orleans Police Dispatch 1295737385New Orleans Fire Supervisors292777258New Orleans Police Dispatch 4297037404New Orleans Emergency Medical Services292787265New Orleans Police Dispatch 5297037407New Orleans Harbor Police (Dispatch)292857267New Orleans Police Dispatch 9298007468New Orleans Harbor Police292867266New Orleans Police Dispatch 929802746ANew Orleans Harbor Police292877267New Orleans Police Dispatch 929802746ANew Orleans Harbor Police292887288New Orl							
2917671F8New Orleans International Airport (Emergency)29564737CNew Orleans Fireground 3 (295652917771F9New Orleans International Airport (Police Dispatch)29566737ENew Orleans Fireground 4 (295672917871FANew Orleans International Airport (Fire Department)29567737FNew Orleans Fireground 6 (295772918071FCNew Orleans International Airport (Fireground)295777380New Orleans Fireground 9 (295772918071FCNew Orleans International Airport (Fireground)295777381New Orleans Fireground 10 (29573292577249New Orleans Police Duty Desk (Fireground)295777384New Orleans Fire Gradous Materials (29577292577248New Orleans Police Dispatch 1 (29277297077389New Orleans Fire Command (2970729275725BNew Orleans Police Dispatch 4 (29277297007407New Orleans Emergency Medical Ser- vices (2927729278725ENew Orleans Police Dispatch 4 (29278297037407New Orleans Emergency Medical Ser- vices292787260New Orleans Police Dispatch 9 (2887468New Orleans Harbor Police (Dispatch) (298027468New Orleans Harbor Police (29802292857267New Orleans Police Dispatch 9 (288New Orleans Police Dispatch 9 (289New Orleans Police Dispatch 9 (28902New Orleans Harbor Police (29802292877267New Orleans Police Dispatch 9 (289New Orlean							
(Emergency)29565737DNew Orleans Fireground 42917771F9New Orleans International Airport (Police Dispatch)29566737ENew Orleans Fireground 52917871FANew Orleans International Airport Dispatch)29567737FNew Orleans Fireground 62917971FBNew Orleans International Airport (Fire Department)295707382New Orleans Fireground 82917971FCNew Orleans International Airport (Fireground)295717383New Orleans Fireground 9292577249New Orleans International Airport (Fireground)295727384New Orleans Fire (Information)292577249New Orleans Police Duty Desk295727385New Orleans Fire (Information)292577248New Orleans Police Dispatch 1295727386New Orleans Fire Supervisors292747256New Orleans Police Dispatch 2297007404New Orleans Eine Supervisors292777255New Orleans Police Dispatch 5297197417New Orleans Emergency Medical Services292777255New Orleans Police Dispatch 6298007468New Orleans Harbor Police292887264New Orleans Police Dispatch 9298017469New Orleans Harbor Police292877267New Orleans Police Dispatch 9New Orleans Police Dispatch 9New Orleans Harbor Police292887264New Orleans Police Dispatch 9New Orleans Police Dispatch 9New Orleans Police Dispatch 9292887264 </td <td>28935</td> <td>7107</td> <td>Plaquemines Parish Animal Control</td> <td>29563</td> <td>737B</td> <td>New Orleans Fireground 2</td>	28935	7107	Plaquemines Parish Animal Control	29563	737B	New Orleans Fireground 2	
<ul> <li>29177 71F9 New Orleans International Airport (Police Dispatch)</li> <li>29178 71FA New Orleans International Airport (Fire Dispatch)</li> <li>29179 71FB New Orleans International Airport (Fire Department)</li> <li>29180 71FC New Orleans International Airport (Fireground)</li> <li>29180 71FC New Orleans International Airport (Fireground)</li> <li>29257 7249 New Orleans Police Duty Desk</li> <li>29257 7249 New Orleans Police Dispatch 1</li> <li>29257 7249 New Orleans Police Dispatch 2</li> <li>29275 7248 New Orleans Police Dispatch 2</li> <li>29275 7258 New Orleans Police Dispatch 3</li> <li>29277 725D New Orleans Police Dispatch 5</li> <li>29277 725D New Orleans Police Dispatch 5</li> <li>29277 725D New Orleans Police Dispatch 5</li> <li>29277 725D New Orleans Police Dispatch 6</li> <li>29284 7264 New Orleans Police Traffic Operations 2</li> <li>29285 7267 New Orleans Police Dispatch 10</li> <li>29286 7267 New Orleans Police Dispatch 7</li> <li>29286 7267 New Orleans Police Dispatch 9</li> <li>29288 7266 New Orleans Police Dispatch 10</li> <li>29288 7267 New Orleans Police Dispatch 10</li> <li>29288 7268 New Orleans Police Dispatch 10</li> <li>29288 7266 New Orleans Police Dispatch 10</li> <li>29288 7267 New Orleans Police Dispatch 10</li> <li>29287 7267 New Orleans Police Dispatch 9</li> <li>29288 7267 New Orleans Police Dispatch 9</li> <li>29287 7267 New Orleans Police Dispatch 9</li> <li>29287 7267 New Orleans Police Dispatch 9</li> <li>29288 7268 New Orleans Police Dispatch 9</li> <li>29280 7266 New Orleans Police Dispatch 9</li> <li>29280 7266 New Orleans Police Dispatch 10</li> <li>29280 7266 New</li></ul>	29176	71F8	New Orleans International Airport	29564	737C	New Orleans Fireground 3	
2917771F9New Orleans International Airport (Police Dispatch)29566737E 29567New Orleans Fireground 5 (Police Dispatch)2917871FANew Orleans International Airport (Fire Department)295677381New Orleans Fireground 8 295702917971FBNew Orleans International Airport (Fire Department)295707382New Orleans Fireground 9 295712918071FCNew Orleans International Airport (Fireground)295727382New Orleans Fire (Information) 29572292577249New Orleans Police Duty Desk (Fireground)295777385New Orleans Fire Gamand 29577292577249New Orleans Police Dispatch 1 29273295707404New Orleans Fire Command 29577292577249New Orleans Police Dispatch 2 292747256New Orleans Police Dispatch 2 29276297007404292777250New Orleans Police Dispatch 5 			(Emergency)	29565	737D	New Orleans Fireground 4	
<ul> <li>(Police Dispatch)</li> <li>29178 71FA New Orleans International Airport (Fire Dispatch)</li> <li>29179 71FB New Orleans International Airport (Fire Department)</li> <li>29180 71FC New Orleans International Airport (Fire Department)</li> <li>29257 7249 New Orleans Police Duty Desk (Preground)</li> <li>29257 7249 New Orleans Police Duty Desk Preground</li> <li>29257 7249 New Orleans Police Dispatch 1</li> <li>29257 7259 New Orleans Police Dispatch 2</li> <li>29277 7259 New Orleans Police Dispatch 2</li> <li>29276 7250 New Orleans Police Dispatch 3</li> <li>29277 7250 New Orleans Police Dispatch 4</li> <li>29277 7257 New Orleans Police Dispatch 6</li> <li>29280 7260 New Orleans Police Dispatch 8</li> <li>29287 7267 New Orleans Police Dispatch 8</li> <li>29287 7267 New Orleans Police Dispatch 9</li> <li>29288 7268 New Orleans Police Dispatch 9</li> <li>29288 7266 New Orleans Police Dispatch 9</li> <li>29288 7266 New Orleans Police Dispatch 9</li> <li>29287 7267 New Orleans Police Dispatch 9</li> <li>29288 7266 New Orleans Police Dispatch 9</li> <li>29287 7267 New Orleans Police Dispatch 9</li> <li>29288 7266 New Orleans Police Dispatch 9</li> <li>29280 7260 New Orleans Pol</li></ul>	29177	71F9		29566	737F		
2917871FANew Orleans International Airport (Fire Dispatch)295687380New Orleans Fire (Information)2917971FBNew Orleans International Airport (Fireground)295677381New Orleans Fireground 82918071FCNew Orleans International Airport (Fireground)295717383New Orleans Fire (Tactical)292577249New Orleans Police Duty Desk295777385New Orleans Fire (Tactical)292577249New Orleans Police Dispatch 1295777389New Orleans Fire (Tactical)292577249New Orleans Police Dispatch 1295777389New Orleans Fire Gommand292737259New Orleans Police Dispatch 2297007404New Orleans Emergency Medical Services29274725ANew Orleans Police Dispatch 3297197417New Orleans Emergency Medical Services29277725DNew Orleans Police Dispatch 6297197417New Orleans Emergency Medical Services292807260New Orleans Police Dispatch 7298007468New Orleans Harbor Police292857265New Orleans Police Traffic Operations229802746ANew Orleans Harbor Police292897269New Orleans Police Dispatch 9New Orleans Police Dispatch 929802746ANew Orleans of trunking292897264New Orleans Police Dispatch 10222746ANew Orleans of trunking292897265New Orleans Police Dispatch 9New Orleans Police Dispatch							
Dispatch)29577381New Orleans Fireground 82917971FBNew Orleans International Airport (Fireground)295707382New Orleans Fireground 92917071FCNew Orleans International Airport (Fireground)295727384New Orleans Fire Gactical)292577249New Orleans Police Duty Desk (Fireground)295727385New Orleans Fire Hazardous Materials292577249New Orleans Police Duty Desk (Fireground)295777385New Orleans Fire Command292577259New Orleans Police Dispatch 1 (Partice)295777389New Orleans Fire Supervisors29274725ANew Orleans Police Dispatch 3 (Partice)297007404New Orleans Emergency Medical Services29277725ENew Orleans Police Dispatch 4 (Partice)297197417New Orleans Emergency Medical Services29279725FNew Orleans Police Dispatch 6 (Partice)298007468New Orleans Harbor Police (Dispatch)292807260New Orleans Police Dispatch 8 (Partice)298017468New Orleans Harbor Police292857265New Orleans Police Dispatch 9 (Partice)New Orleans Police Dispatch 929802746ANew Orleans of trunking and digital scanners. Please send your ques- tions, comments and reception reports to me at danveeneman@monitoringtimes.com. Until next time, happy scanning!	20178	71FA					
2917971FBNew Orleans International Airport (Fireground)295707382New Orleans Fireground 92918071FCNew Orleans International Airport (Fireground)295717383New Orleans Fireground 10292577249New Orleans Police Duty Desk (Fireground)295717384New Orleans Fire (Tactical) (295727384New Orleans Fire (Tactical) (295737385New Orleans Fire (Tactical) (29573295777384New Orleans Fire (Tactical) (29573295777386New Orleans Fire Command (29573295777389New Orleans Fire Supervisors (29577295707407New Orleans Fire Ground 10295737385New Orleans Fire Ground 10292737255New Orleans Police Dispatch 3 (29277297007404New Orleans Emergency Medical Services292777255New Orleans Police Dispatch 6 (29284297197417New Orleans Harbor Police (Dispatch) (29802298007468New Orleans Harbor Police (298027468New Orleans Harbor Police (29802298007468New Orleans Harbor Police (298027464New Orleans Harbor Police (29802<	27170	/ IIA					
Department)295717383New Orleans Fireground 102918071FCNew Orleans International Airport (Fireground)295727384New Orleans Fire (Tactical) 295727385292577249New Orleans Police Duty Desk New Orleans Police Supervisors 29273295747385New Orleans Fire Grandous Materials 29577292737259New Orleans Police Dispatch 1 29275295777389New Orleans Fire Supervisors 295772957729274725ANew Orleans Police Dispatch 2 29275297007404New Orleans Emergency Medical Services vices29277725DNew Orleans Police Dispatch 4 29287297037407New Orleans Emergency Medical Services29277725DNew Orleans Police Dispatch 5 29278297197417New Orleans Emergency Medical Services292807260New Orleans Police Dispatch 8 2298007468New Orleans Harbor Police (Dispatch)292847264New Orleans Police Dispatch 9 1New Orleans Police Dispatch 9746ANew Orleans Police Dispatch 9292877267New Orleans Police Dispatch 9New Orleans Police Dispatch 9746ANew Orleans Police Dispatch 9292877267New Orleans Police Dispatch 9New Orleans Police Dispatch 9746ANew Orleans Police Dispatch 9292887269New Orleans Police Dispatch 10New Orleans Police Dispatch 9746ANew Orleans Police Dispatch 1029290726ANew Orleans Police Dispatch 10New Orleans Police Dispatc	20170	7150					
2918071FCNew Orleans International Airport (Fireground)295727384New Orleans Fire (Tactical) 29573New Orleans Fire Supervisors 29577New Orleans Fire Supervisors 29700New Orleans Emergency Medical Services292777255New Orleans Police Dispatch 5 29280297197417New Orleans Harbor Police (Dispatch) 29801298007468New Orleans Harbor Police 298017469New Orleans Harbor Police 29802746ANew Orleans Harbor Police	29179	/ I FB					
(Fireground)295737385New Orleans Fire Hazardous Materials292577249New Orleans Police Duty Desk295747385New Orleans Fire Hazardous Materials292577258New Orleans Police Dispatch 1295747386New Orleans Fire Gummand29274725ANew Orleans Police Dispatch 1295777389New Orleans Fire Supervisors29274725ANew Orleans Police Dispatch 1297007404New Orleans Emergency Medical Services29275725BNew Orleans Police Dispatch 4297037407New Orleans Emergency Medical Services29277725CNew Orleans Police Dispatch 5297197417New Orleans Emergency Medical Services29279725FNew Orleans Police Dispatch 6298007468New Orleans Harbor Police (Dispatch)292807260New Orleans Police Dispatch 8298017469New Orleans Harbor Police292857265New Orleans Police Dispatch 9New Orleans Police Dispatch 9New Orleans Police Dispatch 9New Orleans Police Dispatch 10292897269New Orleans Police Dispatch 10New Orleans Police Dispatch 10That's all for this month. More information is available on my website at www.signalharbor.29290726ANew Orleans Police Dispatch 10New Orleans Police Dispatch 1029290726ANew Orleans Police District 2 TalkNew Orleans Police District 2 Talk29292726CNew Orleans Police District 4 TalkNew Orleans Police District 5 Talk29293726D <t< td=""><td></td><td></td><td></td><td></td><td></td><td></td></t<>							
292577249New Orleans Police Duty Desk292577248New Orleans Police Supervisors295747386New Orleans Fire Command292577259New Orleans Police Dispatch 1295777389New Orleans Fire Supervisors295777389New Orleans Fire Supervisors292737259New Orleans Police Dispatch 1297007404New Orleans Emergency Medical Services292747256New Orleans Police Dispatch 3297037407New Orleans Emergency Medical Services292767256New Orleans Police Dispatch 4297197417New Orleans Emergency Medical Services292777255New Orleans Police Dispatch 6297197417New Orleans Emergency Medical Services292807260New Orleans Police Dispatch 8298007468New Orleans Harbor Police (Dispatch)292857265New Orleans Police Dispatch 929802746ANew Orleans Police Dispatch 9292887268New Orleans Police Dispatch 10New Orleans Police Dispatch 10New Orleans Police Dispatch 10292897266New Orleans Police District 1 TalkNew Orleans Police District 2 TalkNew Orleans Police District 2 Talk292917266New Orleans Police District 2 TalkNew Orleans Police District 4 TalkNew Orleans Police District 5 Talk292937260New Orleans Police District 5 TalkNew Orleans Police District 5 TalkNew Orleans Police District 5 Talk	29180	71FC	New Orleans International Airport				
292597248New Orleans Police Supervisors295777389New Orleans Fire Supervisors292737259New Orleans Police Dispatch 1297007404New Orleans Emergency Medical Ser- vices29274725ANew Orleans Police Dispatch 3297007407New Orleans Emergency Medical Ser- vices29275725DNew Orleans Police Dispatch 4297037407New Orleans Emergency Medical Ser- vices29277725DNew Orleans Police Dispatch 5297197417New Orleans Emergency Medical Ser- vices29278725ENew Orleans Police Dispatch 6297197417New Orleans Emergency Medical Ser- vices292807260New Orleans Police Dispatch 8298007468New Orleans Harbor Police292857265New Orleans Police Traffic Operations 129802746ANew Orleans Police Dispatch 9292877267New Orleans Police Dispatch 10New Orleans Police Dispatch 10New Orleans Police Dispatch 10292897269New Orleans Police District 1 Talk 29290New Orleans Police District 2 TalkNew Orleans Police District 2 Talk New Orleans Police District 4 Talk 29292New Orleans Police District 5 TalkNew Orleans Police District 5 Talk			(Fireground)	29573	7385	New Orleans Fire Hazardous Materials	
292737259New Orleans Police Dispatch 1297007404New Orleans Emergency Medical Services (Dispatch)29274725ANew Orleans Police Dispatch 2297007404New Orleans Emergency Medical Services (Dispatch)29275725BNew Orleans Police Dispatch 4297007407New Orleans Emergency Medical Services29277725DNew Orleans Police Dispatch 5297197417New Orleans Emergency Medical Services29277725DNew Orleans Police Dispatch 6297197417New Orleans Emergency Medical Services29287725FNew Orleans Police Dispatch 7298007468New Orleans Harbor Police (Dispatch)292847264New Orleans Police Traffic Operations 1298017464New Orleans Harbor Police292877265New Orleans Police Dispatch 929802746ANew Orleans Harbor Police292877267New Orleans Police Dispatch 929802746ANew Orleans Harbor Police292877267New Orleans Police Dispatch 9746ANew Orleans Harbor Police292877266New Orleans Police Dispatch 9746ANew Orleans Police Dispatch 9292887268New Orleans Police Dispatch 10That's all for this month. More information is available on my website at www.signalharbor.29290726ANew Orleans Police District 2 TalkNew Orleans Police District 4 Talk29292726CNew Orleans Police District 4 TalkNew Orleans Police District 5 Talk29293726DNew Orleans Pol	29257	7249	New Orleans Police Duty Desk	29574	7386	New Orleans Fire Command	
292737259New Orleans Police Dispatch 1297007404New Orleans Emergency Medical Services (Dispatch)29274725ANew Orleans Police Dispatch 2297007404New Orleans Emergency Medical Services (Dispatch)29275725BNew Orleans Police Dispatch 4297007407New Orleans Emergency Medical Services29277725DNew Orleans Police Dispatch 5297197417New Orleans Emergency Medical Services29277725DNew Orleans Police Dispatch 6297197417New Orleans Emergency Medical Services29287725FNew Orleans Police Dispatch 7298007468New Orleans Harbor Police (Dispatch)292847264New Orleans Police Traffic Operations 1298017464New Orleans Harbor Police292877265New Orleans Police Dispatch 929802746ANew Orleans Harbor Police292877267New Orleans Police Dispatch 929802746ANew Orleans Harbor Police292877267New Orleans Police Dispatch 9746ANew Orleans Harbor Police292877266New Orleans Police Dispatch 9746ANew Orleans Police Dispatch 9292887268New Orleans Police Dispatch 10That's all for this month. More information is available on my website at www.signalharbor.29290726ANew Orleans Police District 2 TalkNew Orleans Police District 4 Talk29292726CNew Orleans Police District 4 TalkNew Orleans Police District 5 Talk29293726DNew Orleans Pol	29259	724B	New Orleans Police Supervisors	29577	7389	New Orleans Fire Supervisors	
29274725ANew Orleans Police Dispatch 2vices (Dispatch)29275725BNew Orleans Police Dispatch 3297037407New Orleans Emergency Medical Ser- vices29276725CNew Orleans Police Dispatch 4297037407New Orleans Emergency Medical Ser- vices29277725DNew Orleans Police Dispatch 6297197417New Orleans Emergency Medical Ser- vices29279725FNew Orleans Police Dispatch 7298007468New Orleans Harbor Police (Dispatch)292807260New Orleans Police Dispatch 8298017469New Orleans Harbor Police292857265New Orleans Police Dispatch 9New Orleans Police Dispatch 9New Orleans Police Dispatch 9292877267New Orleans Police Dispatch 10That's all for this month. More information is available on my website at www.signalharbor.29280726ANew Orleans Police Dispatch 10That's all for this month. More information is available on my website at www.signalharbor.29290726ANew Orleans Police District 1 Talk New Orleans Police District 2 Talk New Orleans Police District 4 Talk 29293New Orleans Police District 5 Talk29293726DNew Orleans Police District 5 TalkNew Orleans Police District 5 Talk							
29275725BNew Orleans Police Dispatch 3 New Orleans Police Dispatch 4297037407New Orleans Emergency Medical Services29276725CNew Orleans Police Dispatch 4297197417New Orleans Emergency Medical Services29278725ENew Orleans Police Dispatch 6297197417New Orleans Emergency Medical Services29279725FNew Orleans Police Dispatch 7298007468New Orleans Harbor Police (Dispatch)292807260New Orleans Police Dispatch 8298017469New Orleans Harbor Police292857265New Orleans Police Traffic Operations 129802746ANew Orleans Harbor Police292877267New Orleans Police Dispatch 9New Orleans Police Dispatch 10New Orleans Police Dispatch 10292897269New Orleans Police District 1 TalkNew Orleans Police District 2 TalkNew Orleans Police District 2 Talk29291726CNew Orleans Police District 3 TalkNew Orleans Police District 5 TalkNew Orleans Police District 5 Talk				2// 00	,	, <b>,</b> ,	
29276725CNew Orleans Police Dispatch 4vices29277725DNew Orleans Police Dispatch 5297197417New Orleans Emergency Medical Services29278725FNew Orleans Police Dispatch 6297197417New Orleans Emergency Medical Services292807260New Orleans Police Dispatch 8298007468New Orleans Harbor Police292857265New Orleans Police Traffic Operations298017469New Orleans Harbor Police292857265New Orleans Police Traffic Operations2746ANew Orleans Harbor Police292877267New Orleans Police Dispatch 9That's all for this month. More information is292887268New Orleans Police Dispatch 10That's all for this month. More information is292897269New Orleans Police Dispatch 10mu digital scanners. Please send your questions, comments and reception reports to me at29291726CNew Orleans Police District 2 TalkNew Orleans Police District 5 Talk29293726DNew Orleans Police District 5 TalkNew Orleans Police District 5 Talk				20703	7407		
29277725DNew Orleans Police Dispatch 5297197417New Orleans Emergency Medical Services29278725ENew Orleans Police Dispatch 629279725FNew Orleans Police Dispatch 7298007468New Orleans Harbor Police (Dispatch)292807260New Orleans Police Dispatch 8298017469New Orleans Harbor Police29802746ANew Orleans Harbor Police292857265New Orleans Police Dispatch 929802746ANew Orleans Harbor Police29802746ANew Orleans Harbor Police292877265New Orleans Police Dispatch 929802746ANew Orleans Harbor Police29802746ANew Orleans Harbor Police292877267New Orleans Police Dispatch 10New Orleans Police Dispatch 10That's all for this month. More information is available on my website at www.signalharbor.292897269New Orleans Police District 1 TalkNew Orleans Police District 2 Talkcom, including detailed explanations of trunking and digital scanners. Please send your questions, comments and reception reports to me at danveeneman@monitoringtimes.com. Until next time, happy scanning!				27705	/40/		
29278725ENew Orleans Police Dispatch 6vices29279725FNew Orleans Police Dispatch 7298007468New Orleans Harbor Police (Dispatch)292807260New Orleans Police Dispatch 8298007468New Orleans Harbor Police292847264New Orleans Police Traffic Operations29802746ANew Orleans Harbor Police292857265New Orleans Police Dispatch 929802746ANew Orleans Harbor Police292877267New Orleans Police Dispatch 9746ANew Orleans Harbor Police292887268New Orleans Police Dispatch 10That's all for this month. More information is available on my website at www.signalharbor.292897269New Orleans Police District 1 TalkNew Orleans Police District 2 Talkcom, including detailed explanations of trunking and digital scanners. Please send your questions, comments and reception reports to me at danveeneman@monitoringtimes.com. Until next time, happy scanning!				00710	7/17		
29279725FNew Orleans Police Dispatch 729807468New Orleans Harbor Police (Dispatch)292807260New Orleans Police Dispatch 8298017468New Orleans Harbor Police292847264New Orleans Police Traffic Operations129802746ANew Orleans Harbor Police292857265New Orleans Police Traffic Operations129802746ANew Orleans Harbor Police292857267New Orleans Police Dispatch 97468New Orleans Harbor Police29802746ANew Orleans Harbor Police292877267New Orleans Police Dispatch 9New Orleans Police Dispatch 10That's all for this month. More information is available on my website at www.signalharbor.com, including detailed explanations of trunking and digital scanners. Please send your questions, comments and reception reports to me at danveeneman@monitoringtimes.com. Until next time, happy scanning!				29719	/41/		
292807260New Orleans Police Dispatch 8 New Orleans Police Traffic Operations 1298017469New Orleans Harbor Police 298027469New Orlea							
292847264New Orleans Police Traffic Operations 129802746ANew Orleans Harbor Police292857265New Orleans Police Traffic Operations 2That's all for this month. More information is available on my website at www.signalharbor. com, including detailed explanations of trunking and digital scanners. Please send your ques- tions, comments and reception reports to me at danveeneman@monitoringtimes.com. Until next time, happy scanning!		725F	New Orleans Police Dispatch 7	29800		New Orleans Harbor Police (Dispatch)	
11New Orleans Police Traffic Operations 2That's all for this month. More information is available on my website at www.signalharbor.292877267New Orleans Police Dispatch 9ravialable on my website at www.signalharbor.292887268New Orleans Police Dispatch 10rom, including detailed explanations of trunking and digital scanners. Please send your ques- tions, comments and reception reports to me at danveeneman@monitoringtimes.com. Until next time, happy scanning!	29280	7260	New Orleans Police Dispatch 8	29801	7469	New Orleans Harbor Police	
1292857265New Orleans Police Traffic Operations 2That's all for this month. More information is available on my website at www.signalharbor.292877267New Orleans Police Dispatch 9available on my website at www.signalharbor.292887268New Orleans Police Dispatch 10 New Orleans Police District 1 Talkcom, including detailed explanations of trunking and digital scanners. Please send your ques- tions, comments and reception reports to me at danveeneman@monitoringtimes.com. Until next time, happy scanning!	29284	7264	New Orleans Police Traffic Operations	29802	746A	New Orleans Harbor Police	
2 29287 7267 New Orleans Police Dispatch 9 29288 7268 New Orleans Police Dispatch 10 29290 7269 New Orleans Police District 1 Talk 29291 7268 New Orleans Police District 2 Talk 29292 726C New Orleans Police District 3 Talk 29293 726D New Orleans Police District 5 Talk			1				
2 29287 7267 New Orleans Police Dispatch 9 29288 7268 New Orleans Police Dispatch 10 29290 7269 New Orleans Police District 1 Talk 29291 7268 New Orleans Police District 2 Talk 29292 726C New Orleans Police District 3 Talk 29293 726D New Orleans Police District 5 Talk	29285	7265	New Orleans Police Traffic Operations				
292887268New Orleans Police Dispatch 10com, including detailed explanations of trunking292897269New Orleans Police Dispatch 10and digital scanners. Please send your ques-29290726ANew Orleans Police District 2 Talkand digital scanners. Please send your ques-29291726BNew Orleans Police District 4 Talktions, comments and reception reports to me at29293726DNew Orleans Police District 5 Talktime, happy scanning!	27200	/ 200		That's	all for	this month. More information is	
292887268New Orleans Police Dispatch 10com, including detailed explanations of trunking292897269New Orleans Police Dispatch 10and digital scanners. Please send your ques-29290726ANew Orleans Police District 2 Talkand digital scanners. Please send your ques-29291726BNew Orleans Police District 4 Talktions, comments and reception reports to me at29293726DNew Orleans Police District 5 Talktime, happy scanning!	20207	7247	Low Orlogne Police Diameter 0	availał	ole on n	ny website at <b>www.signalharbor</b>	
292897269New Orleans Police District 1 Talk New Orleans Police District 2 Talk District 2 Talkand digital scanners. Please send your ques- tions, comments and reception reports to me at danveeneman@monitoringtimes.com. Until next time, happy scanning!						5	
29290726ANew Orleans Police District 2 Talkand digital scalings. Trease solid your quest29291726BNew Orleans Police District 3 Talktions, comments and reception reports to me at29292726CNew Orleans Police District 4 Talkdanveeneman@monitoringtimes.com. Until next29293726DNew Orleans Police District 5 Talktime, happy scanning!							
29290726ANew Orleans Police District 2 Ialktions, comments and reception reports to me at29291726BNew Orleans Police District 3 Talktions, comments and reception reports to me at29292726CNew Orleans Police District 4 Talkdanveeneman@monitoringtimes.com. Until next29293726DNew Orleans Police District 5 Talktime, happy scanning!				and di	gital so	canners. Please send your ques-	
29292 726C New Orleans Police District 3 Talk 29293 726D New Orleans Police District 5 Talk 29293 726D New Orleans Police District 5 Talk							
29293 726D New Orleans Police District 5 Talk time, happy scanning!	29291	726B	New Orleans Police District 3 Talk				
29293 726D New Orleans Police District 5 Talk time, happy scanning!	29292	726C	New Orleans Police District 4 Talk	aanveeneman@monitoringtimes.com. Until nex			
$\beta$				time. h	appy s	canning!	
				, .	119 5	0	
	2,2,4	. 101					

# Have you gotten your subscription to MT?

	6 months	One Year	Two Years	<b>Three Years</b>
US Second Class Mail	\$17.95	\$32.95	\$59.95	\$89.95
US 1st Class Mail	\$32.95	\$59.95	\$119.95	\$179.95
Canada Surface*	\$22.95*	\$42.95*	\$79.95*	\$119.95*
Canada Air*	\$35.95*	\$69.95*	\$125.95*	\$189.95*
Foreign International*	\$30.95*	\$58.95*	\$119.95*	\$179.95*
Foreign Air*	\$62.95*	\$119.95*	\$229.95*	\$349.95*
Electronic Subscription**		\$19.95	\$38.90	\$57.85

If you're buying *MT* one issue at a time, you're missing a great opportunity to not only enjoy *MT* every month, but also save some good money! Take a look at the prices above and find a package that's just right for you! If you have any questions, feel free to call or email.

### Monitoring Times 828-837-9200 order@grove-ent.com



### MONITORING TIMES EXPRESS

**Every Month for One** Full Year you'll get **MTXpress: Full Color**, Interactive links, delivered to your iPad, laptop, desktop or smartphone. Now, tune in to the whole spectrum from longwave to super UHF. Learn about the frequencies, the rigs, and the antennas that make it all happen from the writers who know their stuff. Not sure? Go to www.monitoringtimes.com to download a free sample or call 800-438-8155.



**Q.** I understand why a balun transformer can help impedance matching, for example a 4:1 balun for matching 72 ohm coax to a 300 ohm dipole, but why would anyone use a 1:1 balun? (J.M., Indiana)

**A.** A balun (balanced to unbalanced) transformer not only matches impedances, but also allows an unbalanced line like coax to be connected to a balanced antenna like a dipole. This helps uneven currents to appear on the coax shield which would result in unwanted radiation causing distortion of the antenna pattern and/or exposure of RF power to the near-field environment.

**Q.** Somewhere you said that a very long wire antenna offers no real advantage over a shorter one because of the additional noise that would be picked up by the longer antenna. Is this true in the 200-400 kHz aviation beacon band? I've read about very long Beverage antennas are effective for beacon DXing. Don't they pick up more noise too? (Van Wilshire, email)

**A.** The Beverage has large signal and noise capture because of its length, but its pattern (directivity) is sharper than that of a long random wire so it picks up less interference and noise. Its impedance is much better matched, thus reducing line loss, and its low mounting reduces environmental noise pickup and favors direct groundwave pickup. This is true anywhere in the effective groundwave spectrum which certainly includes the LF beacon band.

**Q.** I know that radio waves in free space travel at the speed of light, but how fast do electrons flow in a wire?

**A.** It depends upon the current, but let's assume we're talking about a 100 watt light bulb (1 amp). In direct current (DC) the electrons actually do move along the wire, but at a snail's pace – about 2 feet per hour. In household alternating current (AC), they never leave home, but simply vibrate back and forth 60 times per second (60 Hz).

It's the wave of electromagnetic energy that travels along the wire at nearly the speed of light, just as with radio frequency energy moving along the coaxial cable and antenna elements in radio frequency (RF) systems.

# **Q.** Is there a cure for the flutter I get on receiving 800 MHz signals with my mobile scanner?

**A.** I'm sure you get this mostly when you are driving through built-up areas due to out-of-phase, signal-cancelling reflections from buildings or even hillsides. Reader Tony Conte HP1KL had the same problem, but improved reception with dual-diversity antennas.

Tony mounted one whip on his right fender and the other on his rear deck (he drives a Toyota RAV-4). His best results were with unequal lengths of coax and those two, non-symmetrical, antenna mounting positions. Both cables are connected to the pair side of a standard TV-style splitter. The third port is connected to his scanner by a short jumper cable.

**Q.** I'd like to put up a broadband LF/HF receive-only antenna. I presently have a 75' random wire up about 30 feet and have been considering the WiNRADiO WR-LWA-0130 long wire antenna adapter. What is the recommended length of wire to go with it? My limited knowledge tells me that a "long wire" means one wavelength or longer, while "random wire" is about any length. (Lee KJ4KUT)

**A.** Yes, your definitions of long wire and random wire are correct. As you've probably already figured out, a random wire can have a wide range of feed-point impedances depending on wire length, frequency, and height above ground.

Since 40-60 feet is a good average for a random wire antenna, at least 25 feet high, that transformer should work just fine on your present antenna! Fortunately, reasonable impedance mismatches don't matter much for receiving at LF/HF with large antenna apertures and minimal coax loss, but they do matter at VHF and UHF with the shorter elements wasting signals in the coax.

# **Q.** Are D-STAR and WIRES the same thing? (Bill, email)

**A.** No. D-STAR (Digital Smart Technology for Amateur Radio), developed by the JARL (Japanese Amateur Radio League), was adopted by ICOM for interlinking VHF/UHF repeaters and Internet communications as well. It employs 128 kbps data and 4.8 kbps voice digitization to improve signal handling efficiency .

WIRES II (Wide-Coverage Repeater Enhancement System) is Yaesu/Vertex's computer/ transceiver interface for utilizing DTMF tones to network other WIRES users interlinked by the Internet.

There are quite a few other platforms that have been introduced for interlinking amateur radio communications including IRLP, Echolink, AllStar, and ILINK.

**Q.** As a lead-acid battery charges, the current gradually decreases. Is that because the battery's resistance is going up? (Mark, IN)

**A.** No, it's because the increasing voltage of the battery actually opposes the voltage of the charger, and once they are the same, no current exchange takes place. A voltage must sense a potential difference in order for it to flow.

If you place a conductor across the terminals of a battery, it senses a potential difference between its positive and negative terminals and current flows because its negative electrons are attracted to the positive terminal. If it sees an identical voltage attached across its terminals, there is no potential difference to cause a current flow.

**Q.** Since my primary listening is in the VHF and UHF air bands, is there any advantage to my getting an extra-wideband discone antenna, or is a simple, inexpensive discone going to work just as well? (Chris, email)

**A.** Discones were developed during WWII for ground-to-air communications, so they are an excellent choice. They all behave about the same on the VHF/UHF air bands, so choose one the fits your fancy, you don't have to worry about extended frequency models. I'd recommend either the WiNRADiO AX-71C: http://www. grove-ent.com/wrax71c.html or the Diamond D130J: http://www.grove-ent.com/ANT9.html You can leave the top vertical element off since it's for the 30-50 MHz band.

Questions or tips sent to Ask Bob, c/o MT are printed in this column as space permits. Mail your questions along with a self-addressed stamped envelope in care of MT, or e-mail to bobgrove@monitoringtimes.com. (Please include your name and address.)

# In the Air Means On the Air

hh, spring time, and just about everyone's fancy turns to thoughts of, well, aircraft. The busy skies become even busier.

TILITY WORLD

HF COMMUNICATIONS

Patrice Privat, a long-time listener in France, has been keeping track of his A380 hits. As most know, the A380 is the latest superjumbo from Airbus, and new ones continue to roll out to customers every day. Everyone's going to see one of these giant airliners eventually, and when they do they'll be as amazed as this editor was last fall.

As of press time, he had 58 different A380s. This is pretty good, seeing as it is probably somewhere between about one third and one half of those currently in service.



Big airplanes are most common on long, international flights. The automated digital radio system known as High-Frequency Data Link (HFDL) is a good means of picking up their position checks over the oceans.

Despite shifting technology, HFDL is still very busy worldwide. It has a distinctive sound on the radio, with a 1440-kilohertz reference tone followed a precision-timed period of phaseshift-keyed hiss. This is tuned in upper-sideband (USB) mode.

Aero fans have a number of options for the automatic decoding of HFDL and logging of new aircraft thus turned up. Several free programs by or for plane spotters are available. These are typically fed by an external decoder such as Charles Brain's PC-HFDL, or Patrick Lindecker's MultiPSK. Both of these are lowcost shareware downloads, which U.S. listeners can easily purchase over international PayPal.

HFDL prowling is a form of hunting. Due to shortwave radio's continuously changing propagation, frequencies change every few hours. Once again, one must think like the tiger to catch the tiger.

The best place to get started is with an HFDL System Table. This changes about once a year, and the latest one is always on this column's web site.

One thinks like the tiger by finding a ground station with a reliable signal. This is usually not all that hard. Then one decodes the "squitters" they transmit every 32 seconds. Any HFDL program can do this.

Each squitter contains the frequencies currently in use at that ground station, plus those of two others. Since there are 15 stations, it takes a few minutes to rotate through them all. The practice here is to keep a list of all these frequencies at the different times of day, then go hunting from that.

Those who have trouble with this method can just program in a lot of frequencies from the overall System Table, which has hundreds, and fish around. Either way, it shouldn't take long before they are collecting airplanes themselves.

### HM01 Update

A month and a half after its discovery, the Cuban hybrid mode (designated HM01 by ENIGMA 2000) is apparently here to stay. As we

go to press, it is part of the daily schedule of "numbers" broadcasts from Cuban intelligence. In fact, it appears to have replaced some schedules in the older modes.

The best times to listen are 0500 to 1100, and 2100 to 2400/0000. These times, of course, are in Coordinated Universal Time (UTC).

The most commonly used

transmitter is always strong here in California, though the technical quality of the amplitude modulation (AM) signal is poor even by Cuban standards. Modulation is often weak, and hum is always bad. Transmissions rarely start right on the hour, and if they get behind, the carrier will unceremoniously cut off in mid-message when it's time to change frequencies.

While tentative HM01 schedules have been drawn up, personal listening shows these to be still in flux as this column goes to press in January. It's better to just check known frequencies for that time of day.

In the 2100-0000 period, these are 10715, 10735, 11530, 11635, 16180, 17480, 17540,



Cuban herald (Public domain)

and 17580 kilohertz (kHz), all AM. The best frequencies in the 0500-1100 period are 5800, 5855, 6165, 9065, 9155, 9240, 9330, 10345, 12180, and 13435 kHz, again all AM.

The typical HM01 broadcast lasts around 25 minutes. A typical hour will have two of these, with an interlude of dead air in between. The exact timing depends on the data bursts, which vary slightly in length. These bursts sound like a busy, buzzing hiss with multiple sine-wave tones at beginning and end.

While they usually start near the top of the hour, the quarters and half have been heard. Sometimes frequencies are broadcast in parallel, but they can come on and off at different times. It's just strange.

### The HM01 Format

After some testing, HM01 has settled down into a predictable format, though there's no way to know if it's permanent. It goes something like this:

On the hour, or soon after, a carrier comes up. Sometimes it switches off again for a brief moment, before coming back to stay. A few seconds after this, the traditional machine "female" begins a preamble of six groups. Recently, all groups have been ending in the figure "1." The whole six-group preamble is repeated for just under two minutes.

Following this, there is a special long tuning tone, then the beginning of a cyclic, segmented transmission alternating voice and data. The voice will say the first of the six groups, and then a small file will be sent digitally. The voice will say the second, then digital again, and so on.

Usually this whole sequence is repeated five times, giving a total of 30 data bursts, each with its voice announcement. This generally ends sometime between the hour plus 24 and 30 minutes. After the aforementioned dead carrier, it starts over.

### **Cracking HM01**

So what is all the buzzing about? Let's see what is known.

As previously noted in this column, what's being heard is an old, arcane ham radio mode called Redundant Digital File Transfer (RDFT). It came out of work done in the early 2000s by Barry Sanderson, KB9VAK. He presented programs at the Dayton Hamvention, and won a technical excellence award one year.

At the time, it was pretty advanced stuff. RDFT uses eight-carrier Orthogonal Frequency Division Multiplex (OFDM). Each carrier is independently modulated by Differential Phase Shift Keying (DPSK). For highly technical reasons, the implementation is a bit quirky, and this gives the waveform some rather odd characteristics. A Brazilian ham, PY4ZBZ, put a much more user-friendly wrapper around Sanderson's early software, thereby adapting it to image transfer. The result was an obscure freeware package called DIGTRX. Even in this application, however, RDFT quickly lost out to a special ham adaptation of Digital Radio Mondiale (DRM).

The newest DIGTRX version seems to be 3.11, from 2005. It's still available around the Internet. Those lucky few who can keep it from crashing under Windows XP, let alone anything newer, will find that HM01 quickly fills their data folders with many little binary files.

These files are HM01's payload. They are not images, but remember that RDFT can transfer anything that can be converted into ones and zeroes.

One would expect Cuba to do things its own way, and indeed the files are a bit weird. For quite some time now, they've been named with series of number digits and the extension ".txt." This extension would indicate, both to people and machines, that they are text files. Opening one in Notepad, however, produces gibberish, because they really are binaries.

The best way to look at them is in hex dumps. The result is still heavily encrypted data, though some people have found repeating bit strings that might or might not be some kind of headers.

And so that's what HM01 really is. It's a series of file transfers, repeated for more redundancy, with each one announced using a traditional 5-figure group said by the traditional Cuban "female" machine voice.

Attempts are being made by technically inclined people in this hobby to create a simpler and more modern RDFT decoder. Since the mode is in total disuse outside Cuba, and since little good documentation exists, it's no easy task. Sanderson himself left little behind on the Internet, and his ham radio license now shows as expired.

It is clear that HM01 is actually a pretty slick piece of engineering. Everyone is waiting to see what other new ideas might come from down there south of Florida.

### **ABBREVIATIONS USED IN THIS COLUMN**

AFBAir Force Base	MeteoMeteorological; weather office
ALEAutomatic Link Establishment	MFAMinistry of Foreign Affairs
AMAmplitude Modulation	MXGeneric for Russian single-letter beacons/markers
CamslantCommunications Area Master Station, Atlantic	NATNorth Atlantic oceanic air control, families A-F
CAPU.S. Civil Air Patrol	NavtexNavigational Telex
COTHENCustoms Over-The-Horizon Enforcement Network	NDBNon-Directional Beacon (Aero).
CWOn-off keyed "Continuous Wave" Morse telegraphy	NOAAU.S. National Oceanic and Atmospheric Administration
DSCDigital Selective Calling	RDFTRedundant Digital File Transfer
E11English "Strich" family, null-message format	RTTYRadio Teletype
E11aE11 with group count and message	S28Russian voice messages on "UVB-76"
FAXRadiofacsimile	SelcalSelective Calling
FEMAU.S. Federal Emergency Management Agency	SitorSimplex Telex Över Radio, modes A & B
HFDLHigh-Frequency Data Link	TACAMOTAke Charge And Move Out
HFGCSHigh-Frequency Global Communications System	UKUnited Kingdom
HM01Cuban "Hybrid Mode" using voice & digital	UnidUnidentified
IDStation identification	U.SUnited States
LDOCLong-Distance Operational Control	USAFU.S. Air Force
M01-1Numbers in 2-tone Morse, identifier "197"	USCGU.S. Coast Guard
M18Russian intelligence CW pseudo-time station	V13Taiwan music and numbers in Standard Chinese
MARSU.S. Military Auxiliary Radio System	VolmetScheduled, formatted, aviation weather broadcasts

All transmissions are USB (upper sideband) unless otherwise indicated. All frequencies are in kHz (kilohertz) and all times are UTC (Coordinated Universal Time). "Numbers" stations have their ENIGMA (European Numbers Information Gathering and Monitoring Association) designators in ().

- 490.0 TFA-Grindavik Radio, Iceland, Sitor-B Navtex weather in Icelandic, at 2140. "L"-DDH49, Pinneberg, Germany, Sitor-B Navtex weather in German, at 2150 (PPA-Netherlands).
- 504.0 "NEED"-Unknown radio beacon, on for months, CW ID at 0335 (Mario Filippi-NJ).
- 523.0 JJH-NDB, Fulton County Airport, Johnstown, NY, CW ID at 0151 (Filippi-NJ).
- 1700.0 WPSH468-Manville Department of Emergency Management, NJ, AM traveler's information station with contact information from voice-synthesized "female," then repeating local NOAA weather broadcast, at 2030 (Filippi-NJ).
- 1890.0 Unid-Dutch Coast Guard, Den Helder, maritime safety broadcast at 1955 (PPA-Netherlands).
- 2142.5 ZLST-German Customs control post, Cuxhaven, ALE and data with ZHID, Customs Boat *Hiddensee* (DLVK), also on 2673, at 0003 (MPJ-UK).
- 2177.0 002570500-Florö Radio, Norway, DSC call to 538001679, drilling rig Transocean Arctic (V7DO6), at 2008 (PPA-Netherlands).
- 2187.5 LAGR5-Norwegian flag chemical tanker Kristin Knutsen, DSC call to PHOO, Dutch cargo ship Sylvia, at 2210. (MPJ-UK).
- 2579.0 IPB-Bari Radio, Italy, voice-synthesized female with navigation warnings in Italian, at 0310 (PPA-Netherlands).
- 2598.0 VCP-Canadian Coast Guard, Placentia, weather in a live male voice, at 0111 (Filippi-NJ).
- 2618.5 GYA-UK Royal Navy, Northwood, grainy FAX surface analysis chart, at 0403 (Filippi-NJ).
- 2624.0 IQX-Trieste Radio, Italy, voice-synthesized female with Adriatic weather in Italian, at 0454 (PPA-Netherlands).
- 2642.0 ICB-Genova Radio, Italy, voice-synthesized female with gale warnings in Italian, at 0452 (PPA-Netherlands).
- 2656.0 IPA-Ancona Radio, Italy, Adriatic weather in Italian, at 0451 (PPA-Netherlands).
- 2719.0 IZN-Porto Torres Radio, voice-synthesized female with weather in Italian, at 2033 (PPA-Netherlands).
- 2748.0 YQI-Constanta Radio, Romania, navigation warnings at 1939 (PPA-Netherlands).
- 2749.0 Unid-Canadian Coast Guard, male and female voices with bulletins in French, at 0050 and 1701 (Filippi-NJ).
- 2860.0 4XZ-Israeli Navy, Haifa, CW marker at 1943 (PPA-Netherlands).
- 2872.0 Shanwick-NAT-Ć, selcal GM-DE for MM62244, an Italian Air Force Falcon 900, at 0623 (PPA-Netherlands).
- 3310.0 UTT-Odessa Radio, Ukraine, weather and ID in Russian, at 2048 (PPA-Netherlands).

- 3330.0 CHU-Canadian National Research Council time signals, Ottawa, announcement in reduced-carrier upper sideband, also on 14670, at 2052 (PPA-Netherlands).
- 3413.0 Shannon Volmet, voice synthesized female with weather for European airports, at 0126 (Filippi-NJ).
- 3803.1 The Clock-Russian time string station (M18), sending the time of day (UTC +7) continuously, CW at 2248 (MPJ-UK).
- 4207.5 004122100-Shanghai Radio, China, answering DSC call from 266338000, Swedish flag roll-on/roll-off passenger ship Figaro (SMIO), at 2231 (PPA-Netherlands).
- 4212.0 XSQ-Guangzhou Radio, China, CW ID in Sitor-A marker, at 1850 (PPA-Netherlands).
- 4215.0 XSG-Shanghai Radio, China, Sitor-B traffic list, at 1850 (PPA-Netherlands).
   4331.0 4XZ-Israeli Navy, CW markers and numbered messages in 5-letter groups,
- simulkeyed on 4593 and 6607, at 0248 (Filippi-NI). 4405.0 TAH-Istanbul Radio, Turkey weather in Turkish and English, at 1812 (PPA-
- 405.0 TAH-Istanbul Radio, Turkey weather in Turkish and English, at 1812 (PPA-Netherlands).
- 4490.0 197-Unknown agency, hand sent 2-tone-Morse (M01-1), speeding up and making errors, at 2000 (MPJ-UK).
- 4537.5 NDSW03-German Water Police boat 3 (DJ3238), ALE and data with NDSWSPOL, police in Oldenburg, at 2156 (MPJ-UK).
- 4583.0 DDK2-German Weather Service (DWD), Pinneberg, RTTY weather in text and code groups; similar on 7646, 10100.8, and 11039; at 0400 (Filippi-NJ).
   4610.0 GYA, FAX surface analysis chart at 0408 (Filippi-NJ).
- 4618.0 BP26-German Federal Police boat *Eschwage*, calling BPLEZS (Cuxhaven), also on 5258, ALE at 1906 (PPA-Netherlands).
- 4625.0 MDZhB-Russian military, strategic group call sign for Russian voice messages (S28) on The Buzzer, sending "62 504 PILAV 47," then a shout and "Stop" in Russian, but continued "95 53 31," at 1315 (Ary Boender-Estonia remote).
- 4675.0 Bodo-NAT-D, Norway, working Emirates 226, a B777 reg A6-EGB, at 0746 (PPA-Netherlands).
- 4894.0 RGR35-Russian Navy vessel, working RIT, Severomorsk, CW at 1853 (PPA-Netherlands).
- 4979.0 RAL2-Russian Navy aircraft, CW radio check with RMW2, at 2132 (PPA-Netherlands).
- 5119.0 Unid-Polish military, female giving numbers in Polish, then ALE (no copy), at 0814 (Michel Lacroix-France).
- 5195.0 DRA5-Deutscher Amateur-Radio Club, Germany, CW propagation beacon at 0820 (Lacroix-France).
- 5320.0 197-M01-1, CW callup 197 316 30 and message, at 1800 (MPJ-UK).

- New York-Caribbean air traffic control, working various aircraft at 2300. Galvin 237-Galvin Flying Services, given 3455 kHz secondary, at 2318 5500.0 (Mark Morgan-OH).
- 5622 0 014-HFDL ground station, Krasnoyarsk, Russia, working GIA878, a Garuda Indonesia A330 reg PK-GPH, at 1958 (PPA-Netherlands).
- 5652.0 004-HFDL ground station, Riverhead, NY, working VS010K, a Virgin Atlantic A340 reg G-VEIL ("Queen of the Skies"), at 0718 (PPA-Netherlands).
- 5680.0 Rescue 131-UK Sea King helicopter, working Kinloss Rescue, Scotland, at 1808 (Lacroix-France).
- 718-USCG HC-130H #1718, working LNT, Camslant Chesapeake, VA on 5732.0 COTHEN, at 0427 (PPA-Netherlands). 5755.0 VMW-Australian Bureau of Meteorology, Wiluna, FAX 48-hour wave forecast
- chart, at 1315 (Rich Ray-IL).
- 5807.0 ZKLF-New Zealand MetService, Wellington, FAX 48-hour surface forecast chart, at 1303 (Ray-IL).
- 197-M01-1, CW callup 197 131 30 and message, at 1500 (MPJ-UK). 5810.0
- 6330.0 BB3-Israeli Air Force, calling AAA (control), at 1917 (PPA-Netherlands). 6340.5 NMF-USCG, Boston, MA, FAX broadcast schedule at 1422 (Filippi-NJ).
- 6379.0 4XZ, CW message number 705, at 2139 (Lacroix-France).
- 6390.1 AQP-Pakistan Navy, CW marker at 2144 (Lacroix-France).
- Amba-Samara Airport, Russia, radio checks with Torba (Saratov Airport) and 6405.0 Brashka (Chelyabinsk Airport), at 0430 (PPA-Netherlands).
- 6501.0 NMN-USCG Camslant, ending "Iron Mike" weather at 0416 (PPA-Netherlands).
- G-VWIN-Virgin Atlantic A330 "Lady Luck," flight VS0601, HFDL log-on with 6532.0 Shannon, at 2125 (MPJ-UK). IYE740-Yemenia Yemen Airways A320 reg 7O-AFA, HFDL position for Shannon, at 2213 (Patrice Privat-France)
- Dakar-African air route control, Senegal, selcal BJ-KM for Speedbird 248, a 6535.0 British Airways B777 reg G-YMMD, at 0600 (PPA-Netherlands).
- Gander-Gander Volmet, weather report for Quebec, also on 10051, at 2258 6604.0 (Morgan-OH).
- New York-Aeronautical Radio, Inc. LDOC, selcal check with Delta 104, at 6640.0 0515 (Allan Stern-FL).
- 6661.0 004-HFDL ground station, Riverhead, NY, uplink to VP-BUN, an Aeroflot A319, flight SU1001, at 0744 (PPA-Netherlands).
- 6676.0 HSD-Bangkok Volmet, with station ID at 1814 (Lacroix-France).
- KPZL-Pirate "KPZL Puzzle Radio," repeating CW loop with ID, "puzzle this," coded message in 15 5-letter groups, and "happy new year," at 2317 (Hugh 6933.0 Stegman-CA)
- 7527.0 CDI-COTHEN Remote Transmitter, Cedar Island, NC, calling TSC, COTHEN Technical Service Center, FL, ALE at 0820 (Privat-France).
- New Star Radio Station (V13), Program 4, Chinese music and coded messages 7654.0 at 0800 (Boender-Hong Kong remote).
- V13, Chinese music and messages at 0500, 0600, and 1300 (Boender-Hong 7688.0 Kong)
- 7795.0 JMH2-Japan Meteorological Agency, Tokyo, FAX 36-hour forecast chart, at 1256 (Ray-IL.).
- 7880.0 DDK3-DWD, Pinneberg, FAX North Atlantic ice chart at 2105 (Ray-IL).
- 8106.9 SVJ4-Athens Meteo, Greece, FAX wind chart at 0850 (Lacroix-France).
- 197-M01-1, CW callup 197 251 30, at 2000 (MPJ-UK) 8116.0
- BMF-Taiwan Central Weather Bureau, Taipei, FAX satellite image at 1326 8140.0 (Ray-IL).
- 8360.0 Unid-Possible Russian military, bad hand sending of coded CW messages, at 0118 (Filippi-NJ). [This activity has been on this frequency for many years. -Hugh] SVO-Olympia Radio, Pirgos, Greece, CW marker at 0039 (Filippi-NJ).
- 8423.0
- 8435.0 XSQ, watery-sounding CW marker at 1338 (Filippi-NJ).
- JSC-Kyodo News, Japan, noisy FAX newspaper with interference, at 1626 8467.5 (Lacroix-France). 8473.0
- WLO-ShipCom, AL, "RY" test tape and ID in RTTY and Sitor-B, then Gulf weather, at 0111 (Filippi-NJ). 8495.1
- "A"-Russian Navy CW cluster beacon (MX), Astrakhan, single-letter ID at 0127 (Filippi-NJ)
- NMG-USCG, New Orleans, LA, FAX tropical surface analysis at 0025 (Filippi-8503.9 NJ)
- 8550.0 CTP-Portuguese Navy, Oeiras, RTTY test loop at 0431 (Filippi-NJ).
- 8805.0 ASKAR64-Polish Army, calling IGELIT37, ALE at 1435 (Lacroix-France).
- 8819.0 Tashkent Volmet, aviation weather in Russian, at 1355 (Lacroix-France).
- A9C-AJ-Gulf Air (Bahrain) A320, flight 053, answered selcal CS-FJ from 8879.0 unknown ground station, at 1745 (Privat-France).
- 011-HFDL ground station, Albrook, Panama, uplink to N19141, a United Airlines B757, at 0441 (PPA-Netherlands). 8894.0
- Naha-Central/West Pacific air route control, Japan, working AAR602, an Asiana Airlines B777 reg HL7596, at 0758 (PPA-Netherlands). 8903.0
- New York-LDOC, selcal BC-AR for JetBlue 706, an A320 reg N509JB, at 8933.0 0120 (Stern-FL).
- 8942.0 LAA305-Lybian Airlines, HFDL position (off Tunisia) for Shannon, at 1904. AFR006-Air France A380 reg F-HPJD, HFDL position (North Atlantic) for Shannon, at 2005 (Privat-France).
- 8948.0 G-VBUG-Virgin Atlantic A340 "Lady Bird," flight VS0603, HFDL position for Canarias (Canary Islands), at 2124 (MPJ-UK).
- Fiddle-U.S. Navy Tactical Service Center, FL, clear and secure with P-3Cs Tiger 8971.0 711 and 713, at 1747 (MDMonitor-MD).
- 8977.0 QTR075-Qatar Airways Boeing 787 Dreamliner, reg A7-BCB, HFDL position for Reykjavik, at 1021 (Privat-France). G-VNYC-Virgin Atlantic A330 "Uptown Girl," flight VS0026, HFDL log-on with Reykjavik, at 1755 (MPJ-UK).
- 8992.0 CTM1037-French Air Force A310, reg F-RADB "Republique Francaise," working ground station in French, at 0956 (Lacroix-France).

- 9031.0 Inclusive-U.S. military, setting up data comms with Obedient, at 1959 (Jack Metcalfe-KY).
- 10000.0 "Italcable"-Bootleg Italian time station, music and announcements at 50 seconds offer each minute, at 1035 (Lacroix-France). 014-Krasnoyarsk HFDL, working SU1743, an Aeroflot A330 reg VQ-BPK,
- 10087.0 at 0737 (PPÁ-Netherlands)
- 10145.0 CM2-Algerian military 2nd regional command center, Oran, calling BSF in ALE, similar on 12167, at 0807 (PPA-Netherlands)
- 10366.0 RAP-Saudi Arabian Airfield Status Net, calling JAP, ALE at 1502 (MPJ-UK). 10388.0 RFH61-Russian Navy vessel, working RIW (Moscow headquarters), CW at
- 0824 (PPA-Netherlands). 10543.0 RCV-Russian Navy, Sevastopol, Ukraine, calling vessel RBE86 with traffic, at
- 0846 (PPA-Netherlands). 11089.0 KVM-70-NOAA, HI, FAX infrared satellite image at 0049, then schedule at
- 0102 (Filippi-NJ). 11175.0 Yokota-Ascension-USAF HFGCS, Ascension Island, patching to Sigonella Duty Office, Italy, for Brickyard, a P-3C, who reports that it diverted and is now safely on the ground, at 0425 (Stern-FL). Sigonella-USAF HFGCS, Italy, SKYKING message at 1138. Act Wise (sounds like)-US military, patch via Puerto Rico with no answer, then working Dark Star (likely E-3C back end), at 2004 (Morgan-OH). Obedient-U.S. Navy E-6B TACAMO, patch via Andrews HFGCS, at 1900 (MDMonitor-MD).
- Offutt-USAF HFGCS, NE, patch to Little Rock AFB Command Post for Reach 11220.0 635, an Air Mobility Command transport which is returning to base due to a leak, at 2204 (Stern-FL)
- 11342.0 New York-LDOC, patch to Medlink for United 568 regarding a sick passenger, at 1735. New York, radio check with N298W, a Falcon 900 bizjet on the ground, at 1820 (Stern-FL).
- 11384.0 ETH706-Ethiopian Airlines B787 Dreamliner, reg ET-AOQ, HFDL position for Shannon, at 1246 (Privat-France).
- 11387.0 Karachi Volmet, Pakistan, aviation weather at 1448 (Lacroix-France).
- N08-USCG HC-144A #2308, COTHEN ALE sounding at 1021 (PPA-12222.0 Netherlands)
- 12263.0 KCDK-U.S. flag oil tanker Houston, position and radio check with unknown station, at 1537 (Metcalfe-KY).
- 12362.0 VMW-Wiluna Meteo, Australia, bulletins at 1357 (Lacroix-France).
- 12365.0 VMC-Charleville Meteo, Australia, weather at 1545 (Lacroix-France)
- 12412.5 NOJ-USCG, Kodiak, AK, FAX 48-hour wind/wave forecast chart, at 2240 (Ray-IL).
- 12577.0 250000609-Irish flag cargo vessel Arklow Ruler (EIXQ), DSC with Lyngby at 1250 (Privat-France). SVLN-Greek flag oil tanker Minerva Helen, DSC safety tests with USCG Boston and Madrid Rescue Coordination Center, Spain, at 1628 (MPJ-UK).
- 12789.9 NMN-USCG, VA, FAX schedules and cyclone forecast explanation, at 1430 (Filippi-NJ).
- 12840.5 PBB-Dutch Navy, Den Helder, RTTY channel availability marker, at 1557 (Lacroix-France).
- 12843.0 HLO-Seoul Radio, Korea, CW marker at 0106 (Filippi-NJ).
- 12856.0 XSG, weather in English at 0918 (PPA-Netherlands).
- HLG-Seoul Radio, Korea, CW marker at 0822 (PPA-Netherlands). 12935.0
- KLB-ShipCom, WA, parallel broadcast of voice-synthesized weather, also on 13101.0 WLO using 13110 and 13152, at 1807 (Filippi-NJ).
- 13300.0 Kenyan 116-Kenya Airways B767 reg 5Y-KYW, position for Nairobi, at 1048 (Lacroix-France).
- 13303.0 G-VWKD-Virgin Atlantic A340 "Miss Behavin," flight VS0009, HFDL log-on with Canarias, at 1729. G-VATL-Virgin Atlantic A340 "Miss Kitty," flight VS011B, HFDL position for Canarias, at 1730 (MPJ-UK).
- FC1FEM-FEMA Region One communications (WGY901), MA, ALE sounding 13446.0 at 1550 (Lacroix-France).
- 13882.5
- DDK6-Hamburg Meteo, FAX surface chart at 1600 (Ray-IL). AFA5QW-USAF MARS, IN, patch to Beale AFB Ops, CA, for Piñon 71, a 13927.0 U-2 at 70,000 feet declaring an inflight emergency and returning to base, at 2130 (Stern-FL).
- 13988.5 JMH4-Tokyo Meteo, FAX 96-hour surface chart, at 0020 (Ray-IL).
- 13993.0 AFA1FF-USAF MARS, MA, Transcon Net with AFA5CD, IN, at 1720 (Stern-FL). 14000.0 Unid-Voice-synthesized weather, received on several radios, cut abruptly at
- 1542 (Metcalfe-KY). [Oops. -Hugh] 14410.0
- 14600.0
- Unid-"Stritch" family (E11a), callup 954/40, at 1110 (Boender-Netherlands). SPT424-Polish military, working SNB813, ALE at 1224 (MPJ-UK). OEY61-Austrian Army, part of UN Syrian force, working OEY20, also on 17103.2 and 18223.5, ALE at 1136 (MPJ-UK). 14609.5
- 14925.0 HKI2-Finnish MFA, Helsinki, working ANK, Ankara embassy, Turkey, at 1256 (MPJ-UK)
- 15632.0 E11a, callup 716/30 at 1155. E11, null-message callup 228/00, at 1540 (MPJ-UK).
- 16123.0 Puerto Rico-USAF HFGCS, came from 11220 for a patch with Razor 83, at 1459 (Stern-FL).
- 16180.0 Unid-New Cuban AM "Hybrid" (HM01), alternating standard "female" voice
- with RDFT data waveform, in progress at 2140 (Stegman-CA). Unid-Probably Egyptian MFA, Cairo, ARQ selcal to KKXD, unknown embassy, 16341.7 at 1423 (MPJ-UK)
- 16809.0 WLO-ShipCom, CW ID in Sitor-A marker, at 1748 (Filippi-NJ).
- 17093.6 AQP7-Pakistan Navy, Karachi, CW marker at 0934 (PPA-Netherlands).
- 171032 XSG, CW weather and traffic list at 0918 (PPA-Netherlands).
- 17916.0 SDJ-Stockholm LDOC, selcal check PR-EF with D-AGEU, a Germania B737, at 0911 (PPA-Netherlands).
- 28182.0 VYOSNO-Amateur ten-meter CW beacon, Iqaluit, Canada, giving grid-square location as FP53RS, at 1726 (Filippi-NJ).

# **Another Mystery ALE Network**

his month we take a look at an oddball ALE (Automatic Link Establishment) network, a detailed run-down of the Pakistani Navy's HF digital activities and an update on Chilean Army traffic.

**DIGITAL MODES ON HF** 

This network is a little different from a few oddballs covered in past editions of this column. In many ALE networks, particularly those based on Codan-manufactured equipment carrying data and voice, we see two distinct but related sets of identifiers: one used for sounding and triggering voice traffic, the other is usually for modem traffic. An example of this would be the Mauritanian Gendarmerie network featured here in July 2011 where ALE and voice IDs cover 1001 to 1014 and data IDs cover 901001 to 914001. In this case, there is a clear one-to-one relationship between the two sets of identifiers even though the two "networks" never interact with each other.

A recently discovered network certainly shares the concept of two distinct sets of identifiers at work on each channel that never interact, but the one-to-one mapping between the two sets is missing. In this case, we have the following identifiers in use:

1536, 2536, 3536, 6536, 9356, 17536 101, 102, 103, 110, 111, 117, 120, 153, 315, 334, 420

Channels being used include: 6992, 7627, 8100, 11490, 12500, 14560 and 17878 kHz USB. To date, neither voice nor data traffic has been received. Take a listen and see if you can help!

### Pakistani Naval HF **Operations**

Pakistan operates a modest naval fleet comprising 11 frigates, 8 submarines, 8 missile boats, 3 mine hunters and a variety of support and training ships from fleet headquarters in the southern port of Karachi. The administrative headquarters is located in Islamabad and there are 6 other bases dotted around the country's coastline. You can hear these ships and bases quite easily during most times of day and night, with a variety of communication modes in use.

Morse Code: You can hear AOP (Islamabad) with a variety of weather and navigation reports or with the idle marker of "VVV VVV DE AQP2/4/6" on 2458.5, 6390, 6391, 6393, 6394, 8490, 8491 and 13011 kHz.

MIL-188-141A ALE, 2400 bd Rohde & Schwartz modem, the STANAG 4285 2400 bd modem and voice have been heard on 2487, 3590, 4348, 4514, 5646, 7630, 8143, 10962, 12876, 13580 and 18665 kHz USB. ALE identifiers in use include:

AHSAN = Ahsan Shore Unit BABUR = Frigate "Babur' BADR = Frigate "Badr" COMSCHOOL1 = Nval Communications School, Bahadur KHAIBAR = Frigate "Khaibar" KW = "Karachi Wireless" Fleet HQ, Karachi MADADGAR = Tanker "Madadgar" MOAWIN = Auxiliary "Moawin" NASR = Auxiliary "Nasr" NATHIAGALI = Naval Base, Nathia Gali NRS = Naval Radio Station, Islamabad SJAHAN = Frigate "Shah Jahan" SULTAN = Frigate "Tippu Sultan" TARIQ = Frigate "Tariq" ZULFIQAR1 = Frigate "Zulfiqar"

Modem traffic is triggered by the UUF (User Unique Function) ALE code of "124 0 5" so if you see such an exchange between stations, you'll hear data soon. Listeners have also copied a variety of text strings sent using ALE's AMD or "text message" function, such as these: BNBCPIM, HFDKABNI, HNDKBBPM, JFJILLPDJMDK, IFDNNLODLMDKANFK and MFPFDGOBLNDKANPL, though their meaning has not been determined.

PacTOR-II modem ARQ (Automatic Repeat Request) traffic has been heard on 8282 kHz USB and PacTOR-II in FEC (Forward Error Correction) mode on 10404, 10512, 12220, 12424, 13067, 14850, 16602, 18244, 19888, 20820 and 22635 kHz USB.

PacTOR call signs are ARL for Karachi, together with the official four letter IMO call signs of the warships. Traffic is usually encrypted using an off-line five letter group system as this example depicts:

ZCZC

QLOFR MQUIM DDMAA EIINQ EJNSW KXOTE UVNCQ DYJFD UDVTQ QFWRB

CYGBS FGKZP KNIMN MOOKD KGWVB HFXXD ELZWI OLGCB SXARK PMXTR

IIBXP LOHSZ JUSFT OKYEX ECVVS BGTHF SSJWI KYVZB QVZEL OKPYH

LSDLP GZNTM MUUZE WMWEQ OPMXE POOWM HGGJM UYXGU ARRDZ GIXIS ETWLC TYCPO

NNNN

Note that PacTOR modem traffic is centered at 1700 Hz above the USB (carrier) frequencies quoted above.

### Chilean Army Army

A number of units of the Chilean Army had been heard building up their ALE activity a few years ago. Back then, channels included 6920, 7527, 7755, 7922, 8125, 9075 and 10530 kHz USB. However, these have been quiet since early 2010. Note the close spacing or clustering of channels, probably indicating a short-range NVIS (Near Vertical Incidence Skywave) HF network arrangement (see Resources). Former

ALE identifiers were "BASE" followed by the nickname of the unit. For example, "BASELO-SANGELES" for the 17th Reinforced Regiment aka "Los Angeles."

In November of 2012, the network appeared again, this time with a different pool of channels and some slightly modified identifiers. So far, the following frequencies have been heard: 7500, 10320, 11200, 11300, 11350, 11380 and 11450 kHz USB. Doubtless there will be more to be found close by the 7 and 10 MHz channels if the NVIS theory is correct. Sounding times are quite lengthy at around 30 seconds per channel and the system scans from lower to higher frequencies, making it relatively easy to find new channels once one frequency has been identified.

Here are the new identifiers heard at the time of writing:

JEFCOM	Army HQ, Santiago
ra2maturana	2nd Artillery Regiment,
	"Maturana", Valdivia
RCBLHUSARES	3rd Cavalry Regiment, "Hu- sares", Valdivia
RI12SANGRA	12th Infantry Regiment
	12th Infantry Regiment, "Sangra", Valdivia
rr3yungay	3rd Reinforced Regiment,
	"Yungay", Santiago
RR7CHACABUCO	"Yungay", Santiago 7th Reinforced Regiment,
	"Chacabuco", Valdivia
RI23COPIAPO	23rd Infantry, "Copiapo",
	Соріаро

### **A Tale of THOR**

For many months, a fellow monitor on IRC (Internet Relay Chat) and I had been hearing a very weak multi-tone FSK (MFSK) signal centered on 11111.8 kHz. Many times, we also heard voices speaking Arabic after the MFSK but the data defied decoding. Quite by accident a few months ago, I happened upon the free Fldigi decoder software (see Resources) which handles many different types of amateur radio data modes. Fldigi's excellent webpages also contain audio clips of these modes for identification.

There I found a little-used MFSK mode called THOR which matched what we had been hearing on 11111.8 kHz. Quite to my surprise, the data happened to be between two US Navy MARS (Military Affiliate Radio Service) stations in California, far away from any Arabic connection. Sometimes, you just have to persevere with often surprising results! Until next time, enjoy your digital HF DX.

### Resources

NVIS Radio - http://en.wikipedia.org/wiki/ Near\_Vertical\_Incidence\_Skywave

Fldigi Software - http://www.w1hkj.com/Fldigi. html



# Hilltopping: Outdoor DX Fun at 'Towering' Heights!

n my day, most ops found their way to amateur radio via shortwave listening or broadcast band DXing. All roads lead to Rome, however, and there are countless paths to our favorite hobby. Considering this month's topic, the path taken by a particular fellow ham is especially interesting. Even before getting his ticket he was crazy about RF, and his backyard sported a 48-foot tower and three high-gain Yagis! None of the antennas were cut for the ham bands in particular because they were TV antennas. My friend was a crazed, enthusiastic TV DXer, analog and then digital! I was used to ham radio and big-dish satellite antenna farms, but this was my first encounter with an advanced TV DXer. I guess I shouldn't have been surprised!

N THE HAM BANDS THE FUNDAMENTALS OF AMATEUR RADIO

The parallels between the two pursuits are many. Hams seek DX contacts on VHF/UHF via any and all standard or exotic propagation modes, and TV DXers do the same, looking for elusive digital TV signals, also on VHF/ UHF. (Since 2009 all TV signals in the US are digital, but super band openings can bring analog TV DX to some parts of the country.)

His "TV antenna and tower progression" sounds very familiar. The first DX antenna to be erected was a large "fringe area" logperiodic beam and an inexpensive rotator mounted at a meager 20 feet above ground. It wasn't very effective! Next came a roofmounted mast, which the big antenna liked even better, but things didn't really improve until the "old school" aluminum was replaced with dedicated VHF/UHF Yagis perched atop the Rohn tower. With a mast-mounted preamp, signals in a 100-mile radius are ho-hum, with stations from all across the country going into the log during tropo sessions or other band openings.

How much antenna gain is enough? How tall is too tall for a backyard tower? Predictably, whether ham or TV DXer, the quest for ever-higher towers and ever more gain continues unabated! During one "fantasy antenna discussion" I mentioned the practical towerheight restrictions that came with living close to a major airport and the financial restrictions that came with purchasing land for and erecting "broadcast or military height" towers. As a passive-aggressive condo dweller I felt it especially necessary to rain on his parade!

I countered his backyard tower daydreams with a reality that can equalize the playing field for every ham, regardless of real estate or budget—hilltopping! If you can't bring the tower to your shack, bring your shack to the "tower." To prove my point we attached a trailer to his car and loaded up receivers, power inverters, preamps and several antennas, including a

> huge, home-brew Gray-Hoverman stacked array. Shown in the photo, the GH looks like a bed spring the size of a pool table. It may be the most awesome TV antenna ever designed, and you can build one for yourself (see photo caption).

We checked signals at several locations around town: the top of a downtown parking ramp, the top of the tallest hill in town, and the parking lot of my out-of-town condo (which is 20 feet shy in elevation of the highest point in the county, which isn't all that impressive compared to real hills and mountains). Each of our test "hilltops" was 75 to 350 feet higher than the top of my friend's tower, and the strength of the faraway signals was proof positive that HAAT (height above average terrain) is a VHF DXer's best friend. Hill-toppers have known this bedrock truth for decades.



Just tell the neighbors it's a UFO detector! The 6- and 2-meter beams atop AC0TA's tower look completely normal, as does the open-wire feed line running up the right-hand side. But what about the giant bedspring in the middle? Once used in a hilltopping experiment (see text), this two-bay Gray-Hoverman array (with screen reflector) sports up to 18 dB gain on UHF TV channels, with equally fantastic front-to-back and beamwidth performance. Released to the public under the GPL open-source license, these beauties can also be designed for single frequencies. They would probably make awesome UHF scanner antennas. To build one for your station, see www.digitalhome.ca/ota/ superantenna. (Photo courtesy of Kevin Adler, ACOTA.)

From each elevated location, the beastly GH array, even at ground level (as in *on the ground*) and without a preamp, casually propped up against the side of the utility trailer, produced jitter-free screens out to 70 miles at UHF!

The implications for "tower poor" hams everywhere are profound. Whether you live in a basement apartment or your neighborhood is plagued by deed restrictions and covenants, amazing VHF+ contacts can still be yours. You simply need to pack a lunch whose condiments include a compact VHF/UHF all-mode transceiver (aren't they all nowadays?) and a portable beam antenna or two, and take them



David Palmer, KB5WIA, of Fairfield, California, works the ARRL September VHF Contest from atop Brokeoff Mountain in Lassen National Park. Located in grid square CN90, at the Northern end of California's Central Valley, at 9,200 feet in elevation, the peaks are a lot taller than any backyard tower! The trade-off? A threehour hike to get there! David's "standard hilltop" station includes a Yaesu FT-817ND all-mode transceiver (1.8-432 MHz, 5 W), an Elk dual-band log-periodic antenna for 2 meters and 70cm, and an M2 HO-Loop antenna for 6 meters. It's all powered by a K2 Energy LiFePO4 battery pack and two 20-W PowerFilm solar panels. You can see more of David's hilltopping and satellite excursions at http:// kb5wia.blogspot.com, and www.qrz.com/db/KB5WIA. (Photo by Melanie Palmer and courtesy of David Palmer KB5WIA.)

to the nearest hilltop. Heck, even hand-helds work in some East and West Coast ham-dense areas.

How far will your signals carry? Well, how high is your picnic area? The greater the hilltop's height above average terrain (HAAT), within the bounds of safety and reason, of course, the better! Without enhanced propagation, a 10-W signal that usually works out to say, 30 miles, may now cover 100 to 400 miles! Welcome to hilltopping! And with tropo or E-skip, make that 100 to 2000 miles!

If you're wondering why hilltop ham signals seem to work so much better than digital TV signals, remember that TV signals are wideband (several megahertz wide) and serve customers who mostly have poor antennas and even worse receivers. That's why a TV station's effective radiated power is between 20 kW and a megawatt or so! Your narrowband ham rig, even if it's not state of the art, offers a much better power density (10 W spread out over 3 kHz versus 50 kW spread out over 6 MHz).

### Hills or Mountains—It's All Good

If your home station lacks a world-class tower or is stuck in an RF rut, whether at HF, VHF or UHF, take a portable version of your station to an accessible location that towers above the average terrain. Hilltopping is good, but mountaintopping is even better. And if there aren't any hills nearby, what about tall buildings or tall parking ramps? Any lofty location that you can get to safely, and with permission, could produce amazing results, especially during contests or other organized on-air events. If your home station antenna is 20 feet above average terrain, a site that's 300 feet above average terrain will make a *huge* difference.

Hilltops or mountaintops with scenic overlooks, wayside rests or commercial parking lots can make excellent portable operating sites. Do your best to stay out of other people's way, and make sure you're not trespassing or breaking other laws. If you're on private property, get permission (in advance, if possible). Don't let Hilltopping Fever turn you into a "bad hambassador." And make sure you don't leave garbage or antenna parts laying around. Frustratingly, some popular hilltops get really crowded during VHF/ UHF contests, so play nice with the other kids!

Some of the best elevated superspots may require hiking, biking or four-wheelers. Your extra efforts will be rewarded with excellent RF performance, scenic beauty and little or no RF interference. Bring extra batteries and leave the heavy transceivers at home! Google Maps makes it easy to find suitable high spots in your neck of the woods.

### \* Gear Up

Modern DC-to-daylight mini-rigs are the easiest way to start your hilltopping adventures. These handy little rigs cover HF through 50, 144 or 432 MHz, weigh only one to five pounds, run



To facilitate my own hilltopping efforts this year, Santa dropped an Elecraft KX3 HF+6 transceiver kit down my chimney (he usually ignores me completely)! The challenge now is to find the time to assemble and test the little high-performance, trail-friendly rig before the season gets underway. This is one of the main PCBs. For the rest, see www.elecraft.com. (Courtesy: Author)

on batteries and put out 5-10 W (or 50-100 W with suitable power sources). Candidates include Yaesu's FT-817, FT-857, and FT-897; ICOM's IC-7000, IC-706, IC-703; or Elecraft's KX3 (which presently lacks 144- and 432-MHz coverage but offers chart-topping, "home-station" performance, even in the field). Many other rigs will get the job done (as long as you can provide power), even hand-helds if FM is on your agenda.

For VHF/UHF, small beam antennas are the most popular. Two or three elements on 6 meters and a half-dozen elements on 2 meters will work wonders. Make sure you bring along a mast (or convertible hiking stick) that can be conveniently mounted at your operating position, even if it's just tall enough to get the antennas 6 to 20 feet above the ground. "Armstrong" rotation is just fine—there's no need to get carried away just yet.

At VHF and above, be sure to use the correct antenna polarization when switching from FM to SSB/CW, or you'll suffer a whopping 20 to 30 dB signal loss! FM signals are almost always vertically polarized, so your Yagi will have to be oriented so its elements are parallel to the mast (straight up and down). In that configuration, make sure your mast is wood or fiberglass—not aluminum or steel—or you'll destroy its pattern and gain! SSB and CW signals are almost always horizontally polarized, so your Yagi will have to be oriented so that its elements are perpendicular to the mast (side to side).

Your vehicle battery can usually handle low-power rigs, but to be safe, consider bringing along a second, fully charged battery (or a small portable generator) so you won't need to be rescued. This is a must if you're using an amplifier. Not all hilltoppers run low power!

### **\* Elevated Activities**

No matter what the occasion, hilltopping is a great way to combine radio with outdoor activities, but if you want to work and hear dozens or even hundreds of stations across a weekend afternoon, or you want to *be the DX* for a change, try hilltopping during one of the large VHF+ contests (and Field Day) held throughout the spring, summer and fall. Every station you hear will be trying hard to work you! Because these events are now so wellattended, from the right hilltop you can work VUCC and many/most states and provinces on 6 meters in a single weekend if propagation is decent.

Feel free to "officially" participate in the contest, or simply work stations casually, hunting for prefixes, grids, states, etc. Don't be intimidated if you're a contest beginner. VHF contesting tends to be a bit friendlier than the hard-core HF stuff. Read the contest rules, listen to a few QSOs before you jump in to learn the required "contest exchange," and get in there! Most VHF+ contests are simple, requiring only call signs, signal reports and locations, usually grid squares.

Some parts of the country (New England and Southern California) have large ham populations and mountain peaks aplenty, but even if your region is less populated with VHFers, hilltops are great "propagation equalizers."

Be sure to set up and test your entire portable station before driving to any hilltop. The idea isn't to work other stations, it's to make sure you have everything you need to ensure a successful outing. Forgetting something important and having to improvise workarounds or drive back to pick up one small tidbit or another isn't a great way to start your adventure.

You may never be able to erect a monstersize tower in your backyard, but nothing's stopping you from enjoying the great outdoors, finding an elevated perch and experiencing amateur radio's "natural high!"

### Hill-Topper-Friendly VHF+ Contests in 2013

June 8	ARRL June VHF QSO Party
June 22	ARRL Field Day
July 20	CQ WW VHF Contest
	ARRL August UHF Contest
September 14	ARRL September VHF QSO Party

# **Exporting U.S. Culture via Shortwave and Whatever Happened to Audio Fidelity?**

ecently an *MT* reader wrote to ask if there were any American shortwave broadcasters, other than the religious ones, that might give a global audience a more thorough look at U.S. music and culture.

The answer is, "Yes!" The VOA still has an active schedule of programming worldwide in many languages beamed to all regions of the globe. And, they do a good job of representing American culture, in addition to stating official U.S. policy, to the rest of the world.

### A Taxpayer's Bargain

Until the first of this year VOA was prohibited by law from making their programming available directly to Americans so it was always a bit harder for U.S. citizens to hear their own "Voice." That changed as the National Defense Authorization Act was signed into law January 2 by President Obama. According to a VOA news release, "The legislation will not change the focus of the agency's broadcasts, which are aimed exclusively at international audiences. The new rules will only affect programs broadcast after July 1, 2013." The new rules effectively repeal what was known as the Smith-Mundt Act of 1948, prohibiting domestic distribution of government generated news and programming.



VOA via FTA satellite receiver. (Courtesy: Author)

Presiding Governor Michael Lynton, of the Broadcasting Board of Governors (BBG), the federal agency tasked with overseeing all official U.S. international broadcasting, is quoted by VOA as saying that the new law will allow "greater transparency as more people in this country come to know what U.S. International broadcasting is about."

It's true that most Americans have no idea that their own VOA provides some of the best programming heard on the shortwave bands. Some may see this as the collapse of the federal government's mandate not to beam propaganda directly at U.S. citizens in an effort to promote specific foreign policies and influence public opinion on such policies. However, it's more accurately a reflection of reality. Throughout the Cold War all shortwave listeners tuned in to VOA broadcasts, as well as Radio Moscow, BBC World Service and dozens of others. There was simply no technical way to keep Americans from listening, if they wished. That's even more true today, thanks to WiFi radio, online streaming, Free-to-Air (FTA) satellite and the use of smartphones.

TING STARTED

THE BEGINNER'S CORNER

As this is being written, I'm listening to VOA on 17.530 MHz, beamed to Africa, and they have a S7 signal here on the east coast (off the back of their antenna). Here is their program lineup: www.VOAnews.com/programindex. aspx. If you spend any time looking at it you'll see it's covers a wide range of musical interests (including country, classic rock, hip-hop and jazz) as well as talk shows covering topics as diverse as health, sports, science and, of course, news (which is unbiased, and differentiated from editorials stating official U.S. foreign policy).

So, folks in Africa who have even a modest shortwave radio have a good chance of picking up VOA and hearing a much different message from the usual religious-based shortwave broadcasters. Incidentally, while writing this, the 17.530 frequency just signed off, but I found their 12.150 MHz signal even better: S9 plus 10 to 20 dB over. I'd have to say that U.S. taxpayers are really getting their money's worth in VOA broadcasts.

The common belief is that VOA is mostly on-line, but as you can see from the shortwave guide in *MT*, VOA can be heard on many shortwave frequencies and bands. The Edward R. Murrow Transmitting Station at Greenville, North Carolina does most of the heavy lifting with their 500 kW transmitter, so their presence on the band is very much felt world-wide. For a look at this amazing installation read the April 2012 *MT* cover story, "VOA's Edward R. Murrow Transmitting Station" by Thomas Witherspoon K4SWL and take a look at the amazing antenna and transmitter facilities.

### Your Turn to be an International Broadcaster

Allen Weiner's WBCQ (**www.wbcq.com**) and Jeff White's WMRI (**www.wrmi.net**) do a good job of providing a diverse program lineup for the rest of the world to tune into. But, it's difficult for private shortwave broadcasters to make it financially without the help of paid religious broadcasters, hence the dominance of religion on U.S.-based non-governmental broadcast stations. Such stations are also hampered by considerably lower power and less extensive antenna systems than VOA. Have you ever thought about being a radio personality? Do you want to have your own show broadcast live via shortwave to the entire planet? Allen and Jeff have already done all the paperwork and fundraising; they're on the air!

Now it's easier than ever to be a commercial shortwave broadcaster playing your favorite music for WBCQ and WRMI listeners. Contact each station about rates. They're typically about \$1 per minute depending on how much time you buy and what timeslot you want. You can start out with a weekly 60 minute show as one blues fan did with WRMI when he established Blues Radio International last year (www.bluesradiointernational.net). The show is broadcast Sundays on 9955 kHz at 0200 UTC and streamed live via the WRMI website. New shows are replayed Thursday evenings at 0230 UTC on the same frequency. Archived editions of the program are found on the Blues Radio International web site. And, Blues Radio International will OSL via their on-line report:



www.bluesradiointernational.net/contact. html. Click on "verify my shortwave report" in the "Reason for Contacting BRI."

WBCQ's 5110 kHz frequency is the place for some strange shortwave programming every day of the week; click here for the 5110 schedule: http://schedule.wbcq.com/main. php?fn=sked&freq=5110

Don't have the bucks to spring for a weekly one-hour show? Consider teaming up



with friends who share your interests. Divided among six friends your cost would be only \$10 per week for the broadcast. You might also give **www.kickstarter.com** a try. That's a "crowd-funding" web site where individuals or groups seek funding from random supporters to do various projects. Last year a group wanting to start a low-power FM station in Raleigh, North Carolina sought \$10,000 to do so. They found 222 backers and received over \$12,000 in pledges for their cause.

WWCR (www.wwcr.com/index.html) also sells airtime. According to their web site: "We are currently revising and reorganizing our information in relation to the topic of 'Buying Airtime.' Please contact our Sales Manager, Rick Shelton, for details regarding the purchase of airtime on WWCR. Rick can be reached by calling 1-800-238-5576 or by at rickwwcr@ hotmail.com."

### Whatever Happened to Audio Fidelity?

Most of us grew up at a time when radio stations, radio manufacturers and recording companies prided themselves in what was called high fidelity audio. FM broadcasters brought full-fidelity stereo broadcasting into homes. Expensive "hi-fi systems" sold in specialty stores and via mail order catalogs.

The advent of Compact Discs in the 1980s brought what appears to have been the peak of the search for audio fidelity. Anyone who had ever struggled with vinyl records, with scratches and warping, or who had fumbled with reel-to-reel and cassette tapes thrilled at the sound of the nearly perfect audio recordings.

Then, there came a need for such audio to be portable and, while portable CD players were made and sold by the millions, consumers were unhappy with them. The players couldn't be any smaller than the case it would take to hold a spinning CD; listeners had to change CDs in order to hear something different, and, worst of all, CDs were expensive.

Next came a series of attempts to get the size of the CD down. Mini-CDs and players were produced and that helped, but, it wasn't until the advent of the MP3 player, more specifically the wildly popular iPod, that spelled doom for the CD and any hope of going back to high-fidelity audio. There was another component to the popularity of MP3 players: "free" file-sharing of pirated recordings quickly filled these players. Young people were more than willing to sacrifice audio-fidelity for unlimited free music.

Breakthroughs in audio compression and data storage led to new audio products at such a speed that players selling for hundreds of dollars just a few years earlier were consigned to landfills as consumers sought greater capacity and convenience in portable audio devices.

### Digital Broadcasting by the Numbers

WVTF is probably the largest FM radio station in Virginia. A service of Virginia Tech,

and based out of Roanoke, Virginia, the station maintains nine translator/repeaters covering a huge portion of central, western and southern Virginia, all of which are also broadcasting in HD-Radio and most of which broadcast secondary channels. It has also provided a Radio Reading Service since 1981. In a recent interview, WVTF's chief engineer, Paxton Durham N4MGQ, took the time to answer my questions about the audio quality of digital compression.

- *MT:* I understand that compact discs offer audio at a rate of something like 1,400 kb/s. When I listen to WVTF on a WiFi radio, according to the display on the radio, I'm hearing the station at 96 kb/s. Its seems that stations use a wide range of bit rates for streaming. For example, the Voice of America has the lowest rate I've found (20 kb/s), Capital Public Radio (Sacramento) uses 128 kb/s, which seems typical of many public radio stations. CBC Radio 2 uses 135 kb/s; Jazz Wyoming, from Wyoming Public Radio, uses 256 kb/s (the highest I've found among non-commercial broadcasters). Why such variations in streaming quality?
- **Paxton Durham:** The world of coding streams is wide open with no standards in place. Stations do control the bandwidth. In our case, we have the "fat" stream which will range from 64 kbps to 96 kbps and a "dialup" stream which will be only 32 kbps or so. The vast number of people do not have Internet service to support fatter streams. There is also a consideration of the bandwidth the server has available. Bandwidth is money and I'm not sure that anyone makes a nickel on their stream, so each station will choose what they want to send.
- *MT*: Is there a limit to the number of listeners that any one station can accommodate?
- **PD:** There is a limit to how many connections a station can have, but with more server horsepower and additional bandwidth, this can be as large as the station feels is necessary.
- *MT:* How does online streaming audio compare with HD-Radio (IBOC) FM bitrates?
- **PD:** The streaming bitrates are higher than HD but HD is not using MP3 and is a more efficient codec for bit-limited service. If you have only one HD, the bit rate is 96 kbps. If you add more stations, that 96 gets chopped up however the stations chooses. You could have HD 1 at 48 and then two other HDs at 24 each, for example. I have done that and it isn't all that bad. There is some aliasing [an audio effect as a result of digital processing] going on mostly on female voices.
- *MT:* I can tell the difference between VOA and WVTF audio quality, but can people differentiate the difference between 96 kb/s and 256 kb/s?

- **PD:** Probably not, depending on what they are listening on. Most people use computer speakers or a smart phone speaker or head-phones. If they listen in their car they may hear it, but after the car is moving, I doubt it. You have to remember, we now have two generations that think an iPod sounds good and have never heard high quality audio.
- *MT:* As far as can be determined, which comes closest to reproducing CD audio quality: HD-FM or analog FM?
- *PD:* The "CD" quality statement, I believe, comes from the frequency response which is the same. There is still coding in HD that is not on the CD. I tell people the thing they will notice in HD is not fidelity but noise. I think my analog audio sounded closer to the CD than HD even with the 15 kHz limit.
- *MT*: Years ago FM radio stations were trying to get the best possible audio to the antenna, but in the digital age, it seems that we're going backwards in audio reproduction.
- **PD:** I do long for the days when the best audio you could get in your home was a good FM station. CD made it possible for the listener to have high quality on a personal basis. Then iPods came with very tight compression and tiny headphones which did to audio what cells phones did to telephone audio...turned it into crap!



# The Beijing Hour vs BBC Newsday

arch can mean only one thing: Spring is just around the corner! As we "march forth" into a new month and a new season we'll shine the Programming Spotlight on two of the more important news programs on shortwave and some significant anniversaries.

WHAT'S ON WHEN AND WHERE?

Recently I decided to compare the content of two of the main news programs heard on shortwave; **China Radio International's** *Beijing Hour* and the **BBC World Service's** *Newsday*. I listen to the *Beijing Hour* quite often and find it both informative and professional. Most episodes are presented by native English speakers, principally Rebecca Hume who speaks with a British accent with a regional flavour (not cockney but a hint of perhaps Liverpool). News coverage is quite thorough and comprehensive.



In a January broadcast, stories covered a diverse range of topics including a Sino-Japanese border dispute; American diplomacy in Afghanistan and rallies in support of Hugo Chavez in Venezuela on the day he would have been sworn in again. Gunplay in California was also mentioned. Chinese news included the prospects for post-graduate employment in China. Beijing weather was nice but pretty unimportant to a listener in North America.

In depth coverage was given to the Japanese government's new stimulus package and other business issues. The message is: China is open for business, but also that the Chinese economy is not all roses. Ford is building cars in China, but Honda is cutting jobs in Britain. Sports and Entertainment were also covered, including tennis, NFL news (!) and Oscar nominations. I wonder what Chairman Mao would think. Hume is an excellent presenter and I like her sign off: "I hope you can join us later so we can take a look at the world together." All in all, it is a unique perspective on the day's affairs. Check out *The Beijing Hour* at 0100 UTC on 6020 kHz.

Like the *Beijing Hour*, **BBC World Ser**vice's *Newsday* is a comprehensive look at the day's news from around the world from London and Johannesburg. This program also led with the Japanese stimulus package, and many of the same stories covered by Beijing appeared in the BBC newscast. U.S. gun control issues also appeared in this broadcast following a school shooting in California. The revolt in Syria came in for special coverage as well.

ROGRAMMING SPOTLIGHT

Sports focused on African soccer games and oddly car sales were featured in this broadcast too. In this case they talked about the boost in sales of luxury cars. UN Security Council concerns about rebel gains in Mali were also covered.

*Newsday* can be heard at 0305-0330 UTC, 0500-0600 UTC, 0605-0700 UTC and 0700-0830 UTC. Try 7435 kHz at 0300, 15400 kHz at 0500 and 9410 at 0600 UTC.

The BBC program is slightly more evenhanded, but both programs have merit. Listening to them together gives one a good sense of what is happening in the world.

**Deutsche Welle's** *Inside Europe* is one other program that should be mentioned. It can be heard via Rwanda at 2000 and 2100 UTC on 9655 kHz. It is a comprehensive look at European events. Topics are as varied as Gerard Depardieu's adoption of Russian citizenship, asylum seekers in Vienna and the sound of a glass harp. News, business and culture are all covered in this very interesting one hour program. And of course it can also be heard on the **DW** website. Check it out!

### \* PCJ Media Happenings

Keith Perron's **PCJ Media** is one shortwave (and yes, Internet) entity that is expanding its operations. Keith restarted the *Happy Station* program four years ago. As many may remember, the *Happy Station* program was a long-running **Radio Netherlands** program for well over 60 years. In this humble editor's opinion, the combination of music, entertainment, listener interaction and a truly delightful host (I was a fan during Tom Meijer's 20+ years as host) made it a must hear program week after week. It was the kind of program that drew one to **Radio Netherlands** and made it one of the more popular stations on the shortwave bands.

Several years ago, **Radio Netherlands** changed focus to news, reports and documentaries. While these were very interesting and informative, **Radio Netherlands** lost some of its personality. One assumed at the time that the *Happy Station* was one of those programs that sadly would never return.

But four years ago, Keith began an improbable experiment. As many stations and programs disappeared or migrated to the internet, Keith started a new shortwave venture. The first program introduced on his **PCJ Media** service (and still the "jewel in the crown") was the reborn *Happy Station* program.

Keith brings the same *joie de vivre* to the program that legendary hosts like Tom Meijer and Eddie Startz brought to the table. It is a thoroughly enjoyable program.

In March, **PCJ Media** (which itself is a tribute to the original Dutch call letters) will be celebrating three special anniversaries. First, this March marks the fourth anniversary of the return of the *Happy Station Show*. Secondly, it is Keith's fourth anniversary as host of the show. This puts him in third place in terms of length of service as host of the show, although he has a way to go before catching up to Tom Meijer and Eddie Startz (over 40 years).

Finally, it is also the fourth anniversary of the founding of **PCJ Media**. In honour of these special milestones, there will be a special edition of *Happy Station* in March (date TBA as of this writing). Keith notes: "One lucky person will have a chance to win a package of *Happy Station Show* promotional items. These are all new and include a 45rpm record of Tom Meijer. Stay tuned for details." (*PCJ Media Facebook Page*)

Speaking of anniversaries at **PCJ Media**, in late January, *Media Network Plus* aired its 100<sup>th</sup> edition. Congratulations to Keith and all the team at PCJ Media. While the Happy Station program is a podcast, *Media Network Plus* can be heard via **WRMI** in Miami. *Media Network Plus* takes up the baton of the **Radio Netherlands** *Media Network* program of the 1980s and 1990s. *Media Network Plus* is co-hosted by Paulette MacQuarrie and Keith Perron and can be heard on UTC Saturdays (55 minute monthly edition) at 0100 UTC and on UTC Sundays at 1830 (weekly edition). Both broadcasts are on 9955 kHz.

It is fascinating to hear these programs, not only for their content but their ambiance. A recent edition opened with an introduction by both the original **Radio Netherlands** announcer, and by former **Swiss Radio International** presenter Bob Zanotti. It is a fast paced look at media news from around the world. And, as he did on **Radio Netherlands** *Media Network*, veteran DXer Victor Goonetilike continues to contribute to the program. For long time listeners it is a blast from the past. For new listeners, it continues to be an informative program about media issues around the world. Something for everyone!

The **Mighty KBC** is another station that has been testing new frequencies and broadcasting to multiple target areas. In mid-January, they were heard by Niagara Falls DXer Dave Jeffrey via transmitters in Bulgaria on 9450 kHz from 0000-0158 UTC Sundays. Programming consisted of classic rock and roll in a program called *The Giant Jukebox* hosted by Eric van Willigen.

Finally, The **Voice of Russia** killed its North America service on January 1, but one may still be able to hear them, as broadcasts to Latin America in English continue. Try 7290 kHz between 0000 and 0400 UTC and 9395 kHz between 2200 and 0000 UTC. Highlights include *Russian Business Report* weekdays at 2300 UTC and *Music and Musicians* weekdays at 0300 UTC.



## Why use a Prepared QSL Card ?

As the hobby and QSLing trends have changed, so have tactics for verifying. The use of prepared cards has evolved into a popular and successful technique.

As the name implies, this is a QSL card that you prepare and enclose with your reception report for the station to fill in and return to you.

There are blank spaces on the card for the station to complete that include time, frequency and date of your reception. Or you can add that data so the station can sign or rubber stamp it. Your name and return address should be on the card with an "Airmail" notation, in case they use the card as a postal card.

So why prepare a card, when the station likely has its own? Most international broadcasters have their own cards, while those in third world countries may not. Budget cuts or restrictions may result in slashing the QSL budget, while others may not understand the concept of verifications. With a brief and simple explanation, most stations will respond and return your card as verified.

Prepared cards may take many forms, such as an ordinary postcard type stock, commercially printed cards, or individually created cards with graphics corresponding to the country. My personal method for making a prepared QSL is to design a card using my PC's graphics program, using decorative fonts and colors. Try some Web surfing to find the country's flag, map, national symbol or

### AMATEUR RADIO

Czech Republic-OK1KSL-RadioClub Slaný, 14 MHz-RTTY. Full data color Czech Republic crest card, signed by QSL Manager. Received in 45 days via ARRL. (Larry Van Horn, NC)

Czech-Republic-OK1DRQ/OK4RQ/OL8M, 14 MHz-RTTY. Full data color globe card with *Three Calls-One Operator* logo, signed by Pavel Pok. Address: Sokolovská 59, 323 12 Plze , Czech Republic. Received in 45 days via ARRL. (Van Horn)

Norway-LM9LA4OY, 14 MHz-RTTY. Full data color *40th Anniversary* club station c a r d , unsigned. Received in 45 days via ARRL. (Van Horn)

### BELARUS

Radio Belarus, 6155 kHz. Full data station QSL card, unsigned. Received in 75 days for an English report and mint stamp. Station address: Cyrvonaja Street 4, 220807 Minsk, Belarus. (Sam Wright, Biloxi, MS) Streaming/on-demand audio **www.radiobelarus.tvr.by** 

### BRAZIL

Radio 9 de Julho 9820 kHz. Full data electronic verification letter from José Renato Ferreira, Director. Received in 15 days for an e-report to: *radio@radio9dejulho.com.br.* Station address: Rua Manoel de Arão 85, Frequesia do Ó, 02730-030 São Paulo, Brasil. (Artur Fernández Llorella, Spain/HCDX) Streaming audio **www. radio9julho.com.br/**  landmark to place on the card. A great start is the Central Intelligence Agency site at **www. cia.gov**/ or an image search at **www.google. com.** 

Designing multilingual cards is just as easy. Cut and paste your text and use an on-line translation service such as **www.bing.com/ translator/**.

More QSL tips and tricks are available in my new e-book available from Amazon.com at **http://tinyurl.com/acfsjav.** 

For	
Thank you for your reception report. We ar of our transmission on	fromhours
x	Official Seal
Q S L Certificado de Si Emisora	ntonía
Para	
Muchas gracias por su informe de recepción control de nuestra emisión enkHz	
1 1 1	con vatios
a las horas de de potencia.	

### CLANDESTINE

Radio Tamazuj,15400 kHz. Full data QSL, unsigned. Received in three weeks for e-report to radiotamazuj@yahoo.com. Copy of report to postal address: Witte Kruisiaan 55,1217 AM Hilversum, Netherlands. (Llorella) QSL for 11650 kHz, received in 30 days for ereport. (Christian Ghibaudo/playdx)

Radio Biafra London, 11870 kHz, via Wertachtal, Germany. Full data e-verification etter. Received in two days for report sent to: *contact@ radiobiafralondon.com* (Frank Hillton, Charleston, SC).

### ECUADOR

HCJB, 6050 kHz for Mt. Pinchincha site. Received QSL cards for June and December 2011 reception reports in 437 and 276 days. Enclosed a personal note apologizing for delay, and card for 11920 kHz via Germany. CDs and mint stamps enclosed with each report. Station address: HCJB Global Voice, Casilla 17-17-691, Quito, Ecuador. (Bruce Portzer/HCDX) Streaming audio **www.radiohcjb.org** 

### FRENCH GUIANA

Radio Japan/NHK World relay, 11740 kHz. Full data QSL card, unsigned. Transmitter site was listed as "West Guiana." Received in 15 days for e-report to *nhkworld@nhk.jp*. Station address: 2-1, Jinnan 2-chome, Shibuya-ku, Tokyo 150-8001 Japan. (Portzer) Streaming audio **www.nhk.or.jp/nhkworld** 

### MEDIUM WAVE

WDIC 1430 kHz AM, Real Country. No-data verification letter, signed by Betty L. Fleming. Received in 11 days for an AM report and mint postage. Station address: 2298 Ross Ridge, Clintwood, VA 24228 USA. (David Jones, TN/ NRC DX News) Email: wdic@wdicradio.com Streaming audio www.wdicradio.com/

WHKT 1650 kHz AM. Conservative Talk Radio. No data email response with apology for delay from Rodney Suiter, Operations, at rodney@1650whkt.com. Received in 174 days for an AM report and \$1.00. Email reports to info@whkt.com. Station address: 2202 Jolliff Road, Chesapeake, VA 23321 (Al Muick, PA/ playdx) Streaming audio www.1650whkt. com.

### RUSSIA

Voice of Russia, 12060 kHz via St. Petersburg. Full data QSL card, calendars and pennant. Received in 50 days for report with audio CD for Arabic service, plus one IRC. QSL address: Mikhail Timofeev, Saint Petersburg Regional Centre, 3 Akademika Pavlova St, Saint Petersburg 197922, Russia. (Porter) Streaming audio **www.english.ruvr.ru/** 

### **SRI LANKA**

Adventist World Radio relay via Trincomalee, 15320 kHz. Full data card AWR Returns to Sri Lanka card, signed by Dr. Adrian Peterson. Additional postcards, calendar and note enclosed. Received in 32 days. QSL address: 12501 Old Columbia Pike, Silver Spring, MD 20904-6600. (Ed Kusalik, Alberta, Canada) Streaming/ondemand audio **www.awr.org** 

### UTILITY

Croatia-SAL Non Directional Beacon, Sali, 421kHz. Partial data verification letter, signed by Ervin Mrkic-Pestic, Head of ATC Zadar. Received in 22 days for a utility report. Station address: Croatia Control Ltd., Podruznica Zadar, p.p. 297, N.Nodila b.b., 23000 Zadara Zracna luka, Croatia. Patrick Robic, Austria/UDXF)

Italy-PRU Non Directional Beacon, Perugia 398 kHz . Full data prepared card stamped as verified, signed by Stafano Mancuso. Received in 58 days for a utility report. QSL address: ENAV S.p.A., C.A.A.V., Strada del Aeroporto snc, 06080 San Egidio, Italy. (Robic)

Taiwan-BMF Taipei Meteo, Central Weather Bureau, 13900 kHz. Full data card and letter signed by Ming Dean Cheng, Director of Weather Forecast Center. Received in 258 days for a utility report. QSL address: Central Weather Bureau, MOTC, 64 Gongyuan Road, Taipei 10048, Taiwan. (Robic)

Ukraine-BB Non Directional Beacon, Bibrka, 432 kHz. Full data prepared card stamped as verified. Received in 23 days for a utility report. QSL address: Ukranina State Air Traffic Service Enterprise (UKSATSE) Airport Boryspil, Kyiv region 08307, Ukraine (Robic).

# **Shortwave Guide**

## How to Use the Shortwave Guide

				/oice of America	5995am / /	6130ca	7405am	9455af
1	2	(5)	3	4	67			

### CONVERT YOUR TIME TO UTC

Broadcast time on ① and time off ② are expressed in Coordinated Universal Time (UTC) - the time at the 0 meridian near Greenwich, England. To translate your local time into UTC, first convert your local time to 24-hour format, then add (during Standard Time) 5, 6, 7 or 8 hours for Eastern, Central, Mountain or Pacific Times, respectively. Eastern, Central, and Pacific Times are already converted to UTC for you at the top of each hour.

Note that all *dates*, as well as times, are in UTC; for example, a show which might air at 0030 UTC *Sunday* will be heard on *Saturday* evening in America (in other words, 7:30 pm Eastern, 6:30 pm Central, etc.).

Not all countries observe Daylight Saving Time, not all countries shift at the same time, and not all program scheduling is shifted. So if you do not hear your desired station or program, try searching the hour ahead or behind its listed start time.

### FIND THE STATION YOU WANT TO HEAR

Look at the page which corresponds to the time you will be listening. English broadcasts are listed by UTC time on ①, then alphabetically by country ③, followed by the station name ④. (If the station name is the same as the country, we don't repeat it, e.g.,

"Vanuatu, Radio" [Vanuatu].) If a broadcast is not *daily*, the <u>days of broadcast</u>® will appear in the column following the time of broadcast, using the following codes:

Codes	
s/Sun	Sunday
m/Mon	Monday
t	Tuesday
W	Wednesday
h	Thursday
f	Friday
a/Sat	Saturday
occ:	occasional
DRM:	Digital Radio Mondiale
irreg	Irregular broadcasts
v	Various languages
USB:	Upper Sideband

### **CHOOSE PROMISING FREQUENCIES**

### Choose the most promising frequencies for the time, location and conditions.

The frequencies 6 follow to the right of the station listing; all frequencies are listed in kilohertz (kHz). Not all listed stations will be heard from your location and virtually none of them will be heard all the time on all frequencies.

Shortwave broadcast stations change some of their frequencies at least twice a year, in April and October, to adapt to seasonal conditions. But they can also change in response to short-term conditions, interference, equipment problems, etc. Our frequency manager coordinates published station schedules with confirmations and reports from her monitoring team and MT readers to make the Shortwave Guide up-to-date as of one week before print deadline.

To help you find the most promising signal for your location, immediately following each frequency we've included information on the target area 🗇 of the broadcast. Signals beamed toward your area will generally be easier to hear than those beamed elsewhere, even though the latter will often still be audible.

Targe	t Areas
af:	Africa
al:	alternate frequency
	(occasional use only)
am:	The Americas
as:	Asia
ca:	Central America
do:	domestic broadcast
eu:	Europe
me:	Middle East
na:	North America
pa:	Pacific
sa:	South America
va:	various

Mode used by all stations in this guide is AM unless otherwise indicated.

### MT MONITORING TEAM

**Gayle Van Horn** Frequency Manager gaylevanhorn@monitoringtimes.com

Larry Van Horn, MT Asst. Editor larryvanhorn@monitoringtimes.com

Additional Contributors to This Month's Shortwave Guide:

Thank You to ...

AOKI; BCL News; Cumbre DX; DSWCI/ DX Window; Hard-Core DX; DX Re Mix News; British DX Club; WWDX Club/Top News. Alokesh Gupta, New Delhi, India; Tom Taylor, UK; Ashik Eqbal Tokon, Rajshahi, Bangladesh; Cladius Dedio/AWR; Brenda Constantino/WYFR; Dan Elyea/WYFR; Ron Cesarek; Victor Goonetilleke, Sri Lanka: Tom Solomon/ WYFR; Georgi Bancov/Balkan DX; Ivo Ivanov, Bulgaria; Michael Puetz/MB; Sean Gilbert UK/WRTH 2013; Wolfgang Bueschel, Stuttgart, Germany.

### SHORTWAVE BROADCAST BANDS

kHz	Meters
2300-2495	120 meters (Note 1)
3200-3400	90 meters (Note 1)
3900-3950	75 meters (Regional band, used for broadcasting in Asia only)
3950-4000	75 meters (Regional band, used for
3730-4000	broadcasting in Asia and Europe)
4750-4995	60 meters (Note 1)
5005-5060	60 meters (Note 1)
	, ,
5730-5900	49 meter NIB (Note 2)
5900-5950	49 meter WARC-92 band (Note 3)
5950-6200	49 meters
6200-6295	49 meter NIB (Note 2)
6890-6990	41 meter NIB (Note 2)
7100-7300	41 meters (Regional band, not allocated
	for broadcasting in the western hemi-
	sphere) (Note 4)
7300-7350	41 meter WARC-92 band (Note 3)
7350-7600	41 meter NIB (Note 2)
9250-9400	31 meter NIB (Note 2)
9400-9500	31 meter WARC-92 band (Note 3)
9500-9900	31 meters
11500-11600	25 meter NIB (Note 2)
11600-11650	25 meter WARC-92 band (Note 3)
11650-12050	25 meters
12050-12100	25 meter WARC-92 band (Note 3)
12100-12600	25 meter NIB (Note 2)
13570-13600	22 meter WARC-92 band (Note 3)
13600-13800	22 meters
13800-13870	22 meter WARC-92 band (Note 3)
15030-15100	19 meter NIB (Note 2)
15100-15600	19 meters
15600-15800	19 meter WARC-92 band (Note 3)
17480-17550	17 meter WARC-92 band (Note 3)
17550-17900	17 meters
18900-19020	15 meter WARC-92 band (Note 3)
21450-21850	13 meters
25670-26100	11 meters
2007 0-20100	

### Notes

N

Note 1	Tropical bands, 120/90/60 meters are for broadcast use only in designated tropical areas of the world.
Note 2	Broadcasters can use this frequency range on a (NIB) non-interference basis only.
Note 3	WARC-92 bands are allocated officially for use by HF broadcasting stations in 2007
Note 4	WRC-03 update. After March 29, 2009, the spectrum from 7100-7200 kHz will no longer be available for broadcast purposes and will be turned over to amateur radio operations worldwide

### "MISSING" LANGUAGES?

A FREE download to MTXpress subscribers, the online MTXtra Shortwave Guide is 115+ pages of combined language schedules, sorted by time. Print subscribers: add the MTXtra SW Guide to your subscription for only \$11.95. Call 1-800-438-8155 or visit www. monitoringtimes.com to learn how.

### 0000 UTC - 7PM EST / 6PM CST / 4PM PST

0000 0030 0000 0030 0000 0030 twhfa 0000 0030 sm 0000 0045	Egypt, R Cairo 9965am 11510al USA, BBG/VO America 7560as USA, WHRI Cypress Creek SC USA, WHRI Cypress Creek SC India, AIR/External Svc 9690as	9895ca 7335ca 9705as
0000 0045 DRM 0000 0057	11710as 13605as India, AIR/External Svc 11645as China, China R International 6020as 6180eu 7350as 9425as 9570as 11650as 11885as	6005eu 7415as
0000 0100 0000 0100	Anguilla, University Network Australia, ABC/R Australia 9660pa 15240pa 15415pa 17795pa 21740pa	6090na 12080pa 19000pa
0000 0100 0000 0100 0000 0100 0000 0100 0000 0100 0000 0100 0000 0100	Australia, NT VL8A Alice Springs Australia, NT VL8K Katherine Australia, NT VL8K Katherine Australia, NT VL8T Tennant Creek Bahrain, R Bahrain 6010me Canada, CFRX Toronto ON 6070do Canada, CFVP Calgary AB 6030do Canada, CKZN St Johns NF6160do	4835do 5025do 4910do
0000 0100 0000 0100 Sun 0000 0100 0000 0100 0000 0100 0000 0100	Canada, CKZU Vancouver BC Germany, Mighty KBC Radio Germany, R 6150 6070eu Malaysia, RTM Kajang/Traxx FM Micronesia, V6MP/Cross R/Pohnpei New Zealand, R New Zealand Intl	6160do 9450eu 7295do 4755 as 15720pa
0000 0100 DRM 0000 0100 0000 0100 0000 0100 0000 0100	New Zealand, R New Zealand Intl Palau, T8WH/World Harvest R Russia, VO Russia 7290ca Thailand, R Thailand World Svc UK, BBC World Service 5970as 7360as 9410as 9740as	17675pa 17650as 13745na 6195as 11750as
0000 0100	12095as 13725as 15335as USA, AFN/AFRTS 4319usb 12759usb 13362usb	15/55as 5765usb
0000 0100 0000 0100	USA, Overcomer Ministry 3185na USA, WBCQ Monticello ME5110am 9330am	7490am
0000 0100 0000 0100	USA, WEWN/EWTN Irondale AL USA, WHRI Cypress Creek SC	11520af 5920eu
0000 0100 0000 0100 0000 0100	USA, WINB Red Lion PA 9265ca USA, WRNO New Orleans LA USA, WTWW Lebanon TN 5830na	7505na
0000 0100	USA, WWCR Nashville TN 3195eu 7520af 13845af	5070af
0000 0100	USA, WWRB Manchester TN 3215na	3185na
0000 0100 0030 0100 0030 0100 0030 0100 mtwhf	USA, WYFR/Family R 6115na Australia, ABC/R Australia 17750as USA, WHRI Cypress Creek SC USA, WRMI/R Slovakia Intl relay	7335ca 9955am

### 0100 UTC - 8PM EST/ 7PM CST / 5PM PST

0100	Cuba, R Havana Cuba 6165na	5040ca	6000na
0100 0115 Sat/Sun 0100 0130 0100 0156 0100 0157	Canada, Bible Voice Broad Vietnam, VO Vietnam/Ove Romania, R Romania Intl China, China R Internation	erseas Švc 6145na al	7395as 9640na 7325na 6020as
	11885as	9580as	9410as 11650as
0100 0200	Anguilla, University Netwo	rk	6090na
0100 0200	Australia, ABC/R Australia 15160pa 15240pa 17795pa 19000pa	a 15415as	
0100 0200	Australia, NT VL8A Alice S		4835do
0100 0200 0100 0200	Australia, NT VL8K Katheri Australia, NT VL8T Tennan		5025do 4910do
0100 0200 0100 0200 0100 0200 0100 0200	Bahrain, R Bahrain Canada, CFRX Toronto ON Canada, CFVP Calgary Al	6010me 1 6070do 3 6030do	471000
0100 0200	Canada, CKZN St Johns N	IF6160do	

0100	0200	Canada, CKZU Vancouver E		6160do
	0200 Sun	Germany, Mighty KBC Radie		9450eu
0100			6070eu	7005
	0200 0200	Malaysia, RTM Kajang/Trax Micronesia, V6MP/Cross R/		7295do 4755 as
	0200	New Zealand, R New Zeala		15720pa
	0200 DRM	New Zealand, R New Zeala	ind Intl	17675pa
0100	0200 0200	Palau, T8WH/World Harves	st R 7290ca	17650as
	0200	Russia, VO Russia South Korea, KBS World R		
	0200		11875as	
0100	0200	UK, BBC World Service	5940eu	5970as
		9740as 11750as 15335as 15755as		15310as
0100	0200		4319usb	5765ush
0100	0200	12759usb 13362usb		0,00000
0100	0200	USA, BBG/VO America	9435va	11705va
0100	0200	15155va USA, KJES Vado NM	7555na	
	0200	USA, Overcomer Ministry		
	0200 mtwhf	USA, Overcomer Ministry	7490na	
0100	0200	USA, WBCQ Monticello ME	5110am	7490am
0100	0200	9330am USA, WEWN/EWTN Irond	مام ۱۸	11520af
	0200	USA, WHRI Cypress Creek S		5920eu
	0200 m	USA, WHRI Cypress Creek S	SC	9605ca
	0200 twhfas	USA, WHRI Cypress Creek S	SC	7315sa
	0200 0200	USA, WINB Red Lion PA USA, WRNO New Orleans	9265ca	7505ng
	0200	USA, WWCR Nashville TN		4840na
		5935af 7520af		
0100	0200	USA, WWRB Manchester Th	7	3185na
0100	0200	3215na USA, WYFR/Family R	6115ng	
	0120 mtwhf	Kyrgyzstan, Kyrgyz Radiosu		
	0200 mtwhfa	Sri Lanka, SLBC 6005as	9770as	15745as
	0200 twhfa	Serbia, International R Serbi		6190va
0140	0139	Vatican City State, Vatican R	/ 4 I Uas	9560as

### 0200 UTC - 9PM EST / 8PM CST / 6PM PST

0200 0230 0200 0230	Thailand, R Thailand World Svc	13745na
0200 0230	USA, KJES Vado NM 7555na China, China R International 13640as	11785as
0200 0300 0200 0300 twhfa	Anguilla, University Network Argentina, RAE 11710am	6090na
0200 0300	Australia, ABC/R Australia 9660pa 15160pa 15240pa 15415as 17795pa 19000pa	12080ра 17750ра
0200 0300 0200 0300	Australia, NT VL8A Alice Springs Australia, NT VL8K Katherine	4835do 5025do
0200 0300 0200 0300 0200 0300 0200 0300 0200 0300 0200 0300	Australia, NT VL8T Tennant Creek Bahrain, R Bahrain 6010me Canada, CFRX Toronto ON 6070do Canada, CFVP Calgary AB 6030do Canada, CKZN St Johns NF6160do	4910do
0200 0300 0200 0300 0200 0300 0200 0300	Canada, CKZU Vancouver BC Cuba, R Havana Cuba Egypt, R Cairo 9720na 9315al Germany, R 6150 6070eu	6160do 6165na
0200 0300 0200 0300 0200 0300	Malaysia, RTM Kajang/Traxx FM Micronesia, V6MP/Cross R/Pohnpei	7295do 4755 as
0200 0300	New Zealand, R New Zealand Intl	15720pa
0200 0300 DRM 0200 0300	New Zealand, R New Zealand Intl Palau, T8WH/World Harvest R	17675pa 17650as
0200 0300	Philippines, R Pilipinas Overseas Svc 17700me 17820me	15285me
0200 0300 0200 0300	Russia, VO Russia 7290ca South Korea, KBS World R 9580sa	9640as
0200 0300 mtwhfa	Sri Lanka, SLBC 6005as 9770as	15745as
0200 0300	UK, BBC World Service 5875eu 7435af 12095as 15310as	5940eu
0200 0300	USA, AFN/AFRTS 4319usb 12759usb 13362usb	5765usb
0200 0300	USA, Overcomer Ministry 3185na	
0200 0300 mtwhf 0200 0300	USA, Overcomer Ministry 7490na USA, WBCQ Monticello ME5110am 9330am	7490am

0200 0300 0200 0300	USA, WEWN/EWTN Iron USA, WHRI Cypress Creek 7315sa		11520af 5920eu
0200 0300	USA, WINB Red Lion PA		
0200 0300	USA, WRNO New Orlean	s LA	7505na
0200 0300	USA, WWCR Nashville TN 5890va 5935af	13215eu	4840na
0200 0300	USA, WWRB Manchester 1 3195na	ĨN	3185na
0200 0300	USA, WYFR/Family R	6115na	
0215 0227 Sun	Nepal, R Nepal 5005do		
0230 0300 twhfas	Albania, R Tirana	6100na	
0230 0300	Myanmar, Myanma R/Yang	qon	9731do
0230 0300	Vietnam, VO Vietnam/Ove	erseas Svc	9640na
0255 0300 Sun	Swaziland, TWR Africa	3200af	

### 0300 UTC - 10PM EST / 9PM CST / 7PM PST

0300 0320	Vatican City State, Vatican R15460a	s
0300 0325 Sun	Swaziland, TWR Africa 3200af	
0300 0327 0300 0330	Vatican City State, Vatican R9660af Egypt, R Cairo 9720na 9315al	11625af
0300 0330	Myanmar, Myanma R/Yangon	9731do
0300 0330	Philippines, R Pilipinas Overseas Svc 17700me 17820me	15285me
0300 0330 Sat	Sri Lanka, SLBC 6005as 9770as	15745as
0300 0357	China, China R International	9460am
	9690na 9790as 11785a 15110as 15120as	s 13620as
0300 0400	Anguilla, University Network	6090na
0300 0400	Australia, ABC/R Australia 9660pa	12080pa
	15160pa 15240as 15415p 17750pa 19000pa 21725p	a 15515pa a
0300 0400	Australia, NT VL8A Alice Springs	4835do
0300 0400	Australia, NT VL8K Katherine	5025do
0300 0400	Australia, NT VL8T Tennant Creek	4910do
0300 0400 0300 0400	Bahrain, R Bahrain 6010me Canada, CFRX Toronto ON 6070do	
0300 0400	Canada, CFVP Calgary AB 6030do	
0300 0400	Canada, CKZN St Johns NF6160do	
0300 0400	Canada, CKZU Vancouver BC	6160do
0300 0400	Cuba, R Havana Cuba 6000na	6165na
0300 0400 0300 0400	Germany, R 6150 6070eu Malaysia, RTM Kajang/Traxx FM	7295do
0300 0400	Micronesia, V6MP/Cross R/Pohnpei	
0300 0400	New Zealand, R New Zealand Intl	15720pa
0300 0400 DRM	New Zealand, R New Zealand Intl	17675pa
0300 0400	Oman, R Sultanate of Oman	13600af
0300 0400 0300 0400	Palau, T8WH/World Harvest R Russia, VO Russia 7290ca	17650as
0300 0400 mtwhf	South Africa, Channel Africa	3345af
	6155af	
0300 0400	Taiwan, R Taiwan Intl 15320a	
0300 0400	UK, BBC World Service 3255af 6140af 6190af 7255af	
		f 12095eu
	15310as 17790as	
0300 0400	USA, AFN/AFRTS 4319usk 12759usb 13362usb	o 5765usb
0300 0400	USA, BBG/VO America 4930af	6080af
	9855af 15580af	
0300 0400	USA, Overcomer Ministry 3185na	
0300 0400 mtwhf 0300 0400		
0300 0400	USA, Overcomer Ministry 7490na	7400am
	USA, Overcomer Ministry 7490na USA, WBCQ Monticello ME5110am 9330am	7490am
0300 0400	USA, Overcomer Ministry 7490na USA, WBCQ Monticello ME5110am 9330am USA, WEWN/EWTN Irondale AL	7490am 11520af
0300 0400	USA, Overcomer Ministry 7490na USA, WBCQ Monticello ME5110am 9330am USA, WEWN/EWTN Irondale AL USA, WHRI Cypress Creek SC	7490am 11520af 7520eu
0300 0400 0300 0400	USA, Overcomer Ministry 7490na USA, WBCQ Monticello ME5110am 9330am USA, WEWN/EWTN Irondale AL USA, WHRI Cypress Creek SC USA, WRNO New Orleans LA	7490am 11520af 7520eu 7505na
0300 0400	USA, Overcomer Ministry 7490na USA, WBCQ Monticello ME5110am 9330am USA, WEWN/EWTN Irondale AL USA, WHRI Cypress Creek SC USA, WRNO New Orleans LA USA, WWCR Nashville TN 3215eu 5890va 5935af	7490am 11520af 7520eu
0300 0400 0300 0400	USA, Overcomer Ministry 7490na USA, WBCQ Monticello ME5110am 9330am USA, WEWN/EWTN Irondale AL USA, WHRI Cypress Creek SC USA, WRNO New Orleans LA USA, WWCR Nashville TN 3215eu 5890va 5935af USA, WWRB Manchester TN	7490am 11520af 7520eu 7505na
0300 0400 0300 0400 0300 0400	USA, Overcomer Ministry 7490na USA, WBCQ Monticello ME5110am 9330am USA, WEWN/EWTN Irondale AL USA, WHRI Cypress Creek SC USA, WRNO New Orleans LA USA, WWCR Nashville TN 3215eu 5890va 5935af	7490am 11520af 7520eu 7505na 4840na
0300 0400 0300 0400 0300 0400 0300 0400	USA, Overcomer Ministry 7490na USA, WBCQ Monticello ME5110am 9330am USA, WEWN/EWTN Irondale AL USA, WHRI Cypress Creek SC USA, WRNO New Orleans LA USA, WWRN Nashville TN 3215eu 5890va 5935af USA, WWRB Manchester TN 3195na USA, WYFR/Family R 6115na Iran, VO Islamic Rep of Iran/VO Just	7490am 11520af 7520eu 7505na 4840na 3185na
0300 0400 0300 0400 0300 0400 0300 0400 0300 0400 0330 0400	USA, Overcomer Ministry 7490na USA, WBCQ Monticello ME5110am 9330am USA, WEWN/EWTN Irondale AL USA, WHRI Cypress Creek SC USA, WRNO New Orleans LA USA, WWRO New Orleans LA USA, WWCR Nashville TN 3215eu 5890va 5935af USA, WWRB Manchester TN 3195na USA, WYFR/Family R 6115na Iran, VO Islamic Rep of Iran/VO Just 9710eu 11770eu 11770e	7490am 11520af 7520eu 7505na 4840na 3185na
0300 0400 0300 0400 0300 0400 0300 0400 0300 0400	USA, Overcomer Ministry 7490na USA, WBCQ Monticello ME5110am 9330am USA, WEWN/EWTN Irondale AL USA, WHRI Cypress Creek SC USA, WRNO New Orleans LA USA, WWRN Nashville TN 3215eu 5890va 5935af USA, WWRB Manchester TN 3195na USA, WYFR/Family R 6115na Iran, VO Islamic Rep of Iran/VO Just	7490am 11520af 7520eu 7505na 4840na 3185na ice u 6175ca

SHURIWAVE GUIDE

### 0400 UTC - 11PM EST / 10PM CST / 8PM PST

0400 0427	Iran, VO Islamic Rep of Iran/VO Just	
0400 0456	9710eu 11700eu 11770e Romania, R Romania Intl 6130na 15220as 17870as	
0400 0457	China, China R International	9460na
0400 0457	13620va 15120as 17725v Germany, Deutsche Welle 5905af 9470af 9800af	
0400 0457	North Korea, VO Korea 7220as 9730as 11735ca 13760si	9345as a 15180sa
0400 0458 0400 0458 DRM 0400 0500 0400 0500	New Zealand, R New Zealand Intl New Zealand, R New Zealand Intl Anguilla, University Network Australia, ABC/R Australia 9660pa 15160pa 15240pa 15415a 21725pa	15720pa 17675pa 6090na 12080pa
0400 0500 0400 0500 0400 0500 0400 0500 0400 0500 0400 0500	Australia, NT VL8A Alice Springs Australia, NT VL8K Katherine Australia, NT VL8T Tennant Creek Bahrain, R Bahrain 6010me Canada, CFRX Toronto ON 6070do Canada, CKZN St Johns NF 6160do	
0400 0500 0400 0500 0400 0500	Canada, CKZU Vancouver BC Cuba, R Havana Cuba 6000na Germany, R 6150 6070eu	6160do
0400 0500 0400 0500 0400 0500	Malaysia, RTM Kajang/Traxx FM Micronesia, V6MP/Cross R/Pohnpei Palau, T8WH/World Harvest R	17650as
0400 0500 mtwhf 0400 0500 Sun	South Africa, Channel Africa Sri Lanka, SLBC 6005as 9770as	7230af 15745as
0400 0500 0400 0500	Turkey, VO         Turkey         7240as           UK, BBC World Service         3255af           6190af         7255af         9410eu           12015af         12035af         12095a	
0400 0500		5765usb
0400 0500	USA, BBG/VO America 4930af 9885af 15580af	4960af
0400 0500 0400 0500 0400 0500 0400 0500 Sat 0400 0500 smtwhf	USA, Overcomer Ministry 3185na USA, WBCQ Monticello ME7490arr USA, WEWN/EWTN Irondale AL USA, WHRI Cypress Creek SC USA, WHRI Cypress Creek SC	9330am 11520af 7520eu 9640eu
0400 0500 0400 0500 0400 0500	USA, WINB Red Lion PA 9265ca USA, WRNO New Orleans LA USA, WTWW Lebanon TN 5830na	7505na
0400 0500	USA, WWCR Nashville TN 3215eu 5890va 5935af	
0400 0500	USA, WWRB Manchester TN 3195na	3185na
0415 0420 mtwhf 0430 0500 mtwhf 0430 0500	Kyrgyzstan, Kyrgyz Radiosu 4010do Swaziland, TWR Africa 3200af USA, WHRI Cypress Creek SC	6175ca
0455 0500 mtwhf 0459 0500 0459 0500 DRM	Nigeria, VO Nigeria 15120e New Zealand, R New Zealand Intl New Zealand, R New Zealand Intl	u 11725pa 13730pa

### 0500 UTC - 12AM EST / 11PM CST / 9PM PST

0500 0527 0500 0527 0500 0530 0500 0530	Germany, Deutsche Welle 5905af Vatican City State, Vatican R7360af Germany, Deutsche Welle 7425af Japan, R Japan/NHK World 11740na 17660va	13765af 11800af 9770sa
0500 0557	China, China R International 11880as 15350as 15465as 17540va 17725va 17855va	
0500 0557	North Korea, VO Korea 13650as	15100as
0500 0600	Anguilla, University Network	
0500 0600	Australia, ABC/R Australia 9660pa	12080pa
	13630pa 15240pa 15415as 21725pa	15515pa
0500 0600	Australia, NT VL8A Alice Springs	4835do
0500 0600	Australia, NT VL8K Katherine	5025do
0500 0600	Australia, NT VL8T Tennant Creek	4910do
0500 0600	Bahrain, R Bahrain 6010me	

0500 0600 0500 0600 0500 0600 0500 0600 0500 0600		6070do F6160do	6160do 6060na
0500 0600 0500 0600 0500 0600 0500 0600 0500 0600 0500 0600	6125am 6165na Eqt Guinea, Pan Am BC/R Germany, Deutsche Welle Germany, R 6150 Malaysia, RTM Kajang/Tra Micronesia, V6MP/Cross R New Zealand, R New Zeal	9470af 6070eu xx FM /Pohnpei 4	15190af 7295do 4755 as 11725pa
0500 0600 DRM 0500 0600 mtwhf	New Zealand, R New Zeal Nigeria, VO Nigeria	and Intl 15120af	13730pa
0500 0600 0500 0600 mtwhf 0500 0600	Palau, T8WH/World Harve South Africa, Channel Afric Swaziland, TWR Africa		17650as 7230af 9500af
0500 0600	UK, BBC World Service 7255af 9410af	11760eu	15310as
0500 0600	15360va 15400af USA, AFN/AFRTS 12759usb 13362usk	4319usb	
0500 0600	USA, BBG/VO America 9885af 15580af	4930af	
0500 0600 0500 0600	USA, Overcomer Ministry USA, WBCQ Monticello M	E9330am	5890na
0500 0600 0500 0600 0500 0600	USA, WEWN/EWTN Irona USA, WHRI Cypress Creek USA, WTWW Lebanon TN	SC	11520af 9615af
0500 0600	USA, WWCR Nashville TN 5890va 5935af		4840na
0500 0600 0502 0600 0515 0530	USA, WWRB Manchester T Swaziland, TWR Africa Rwanda, R Rep Rwandaise	6120af	3185na 9500af
0530 0557 0530 0600	Germany, Deutsche Welle Australia, ABC/R Australia	9470af	11800af
0530 0600 0530 0600	Thailand, R Thailand World USA, WHRI Cypress Creek	Svc	12015va 6195ca

### 0600 UTC - 1AM EST / 12AM CST / 10PM PST

0600 0630	China, Xizang PBS 602 9580do	5do 6130do
0600 0630 Sat/Sun 0600 0650 DRM 0600 0657	USA, WRMI/R Prague relay 995 New Zealand, R New Zealand In China, China R International 11770me 11880as 136 15350as 15465as 175 17710va	ntl 13730pa 11750af 45as 15145as
0600 0657		0as 9345as
0600 0700 0600 0700	Anguilla, University Network Australia, ABC/R Australia 966 12080pa 13630pa 152 17750pa 21725pa	6090na 0pa 11945pa 40pa 15415as
0600 0700 0600 0700 0600 0700 0600 0700 0600 0700 0600 0700 0600 0700	Australia, NT VL8A Alice Spring: Australia, NT VL8A Alice Spring: Australia, NT VL8K Katherine Australia, NT VL8T Tennant Cree Bahrain, R Bahrain 601 Canada, CFRX Toronto ON 607 Canada, CFVP Calgary AB 603 Canada, CKZN St Johns NF616	s 4835do 5025do k 4910do Ome Odo Odo
0600 0700 0600 0700	Canada, CKZU Vancouver BC Cuba, R Havana Cuba 601 6125am 6165na	6160do
0600 0700 0600 0700 0600 0700 wa 0600 0700 wa	Eqt Guinea, Pan Am BC/R Africa Germany, Deutsche Welle 137 Germany, Hamburger Lokalradia Germany, R 6150 607	80af 17800af 7265eu
0600 0700 0600 0700 0600 0700 0600 0700 0600 0700 mtwhf	Malaysia, RTM Kajang/Traxx FA Micronesia, V6MP/Cross R/Poh New Zealand, R New Zealand I Nigeria, VO Nigeria 151	A 7295do npei 4755 as ntl 11725pa
0600 0700 0600 0700	Palau, T8WH/World Harvest R Russia, VO Russia 116 21820va	17650as
0600 0700 mtwhf	South Africa, Channel Africa 15255af	7230af

0600 0700	Swaziland, TWR Africa 9500af	3200af	6120af
0600 0700	UK, BBC World Service 6190af 9410af 15360eu 15400af 17790as		
0600 0700	USA, AFN/AFRTS 12759usb 13362usb	4319usb	5765usb
0600 0700	USA, BBG/VO America 15580af	6080af	9885af
0600 0700	USA, Overcomer Ministry	3185na	5890na
0600 0700	USA, WBCQ Monticello MI		
0600 0700	USA, WEWN/EWTN Irond	ale AL	11520af
0600 0700	USA, WHRI Cypress Creek 9615af	SC	7315sa
0600 0700	USA, WTWW Lebanon TN	5830na	
0600 0700	USA, WWCR Nashville TN 5890va 5935af		4840na
0600 0700	USA, WWRB Manchester T	N	3185na
0617 0630 Sun	Nepal, R Nepal 5005do		
0630 0656	Romania, R Romania Intl 21600pa	7310eu	17780as
0630 0657 0630 0700 DRM	Vatican City State, Vatican F Romania, R Romania Intl		13765af
0651 0700 DRM	New Zealand, R New Zeala		11675ра

### 0700 UTC - 2AM EST / 1AM CST / 11PM PST

0700 0730 0700 0757 0700 0758 0700 0758 DRM 0700 0800 0700 0800	Myanmar, Myanma R/Yangon China, China R International 11880as 13645eu 15125as 15465as 17490eu 17540as New Zealand, R New Zealand Intl New Zealand, R New Zealand Intl Anguilla, University Network Australia, ABC/R Australia 7410pa 9660pa 9710pa 11945pa 13630pa 15240pa	17710as 11725pa 11675pa 6090na 9475pa
0700 0800 0700 0800 0700 0800 0700 0800 0700 0800 0700 0800 0700 0800	13630pa 15240pa Australia, NT VL8A Alice Springs Australia, NT VL8K Katherine Australia, NT VL8T Tennant Creek Bahrain, R Bahrain 6010me Canada, CFRX Toronto ON 6070do Canada, CFVP Calgary AB 6030do Canada, CKZN St Johns NF6160do	4835do 5025do 4910do
0700 0800 0700 0800 0700 0800 wa 0700 0800 wa 0700 0800	Canada, CKZU Vancouver BC Eqt Guinea, Pan Am BC/R Africa Germany, Hamburger Lokalradio Germany, R 6150 6070eu Malaysia, RTM Kajang/Traxx FM	6160do 15190af 7265eu 7295do
0700 0800 0700 0800 0700 0800 0700 0800	Micronesia, VOMP/Cross R/Pohnpei Palau, T8WH/World Harvest R Papua New Guinea, R Fly 3915do Russia, VO Russia 11635eu 15745as 21800va 21820va	4755 as 17650as 12015eu
0700 0800 mtwhf 0700 0800	South Africa, Channel Africa Swaziland, TWR Africa 3200af 9500af	9625af
0700 0800	UK, BBC World Service 5875eu 7355eu 13820af 11770af 13820af 15310as 15400af 17640af 17660eu 17790as	12095af 15575va
0700 0800	USA, AFN/AFRTS 4319usb 12759usb 13362usb	
0700 0800 0700 0800 0700 0800 0700 0800	USA, Overcomer Ministry 3185na USA, WBCQ Monticello ME9330am USA, WEWN/EWTN Irondale AL USA, WHRI Cypress Creek SC	5890na 11520af 7315sa
0700 0800 0700 0800	9615af USA, WTWW Lebanon TN 5830na USA, WWCR Nashville TN 3215eu	4840na
0700 0800	5890va 5935af USA, WWRB Manchester TN	3185na
0730 0744 0730 0800 0759 0800 0759 0800 DRM	Vatican City State, Vatican R15595va Australia, HCJB Global Australia New Zealand, R New Zealand Intl New Zealand, R New Zealand Intl	11750pa 9765pa 9870pa

### 0800 UTC - 3AM EST / 2AM CST / 12AM PST

0800 0830 0800 0830 0800 0830 0800 0830 0800 0830 Sun 0800 0830 0800 0845 Sat 0800 0850 0800 0850	Australia, HCJB Global Australia Australia, NT VL8A Alice Springs Australia, NT VL8K Katherine Australia, NT VL8T Tennant Creek Canada, Bible Voice Broadcasting USA, WHRI Cypress Creek SC Canada, Bible Voice Broadcasting Austria, TWR Europe 7400eu Germany, TWR Europe 6105eu	11750pa 4835do 5025do 4910do 7220eu 11565pa 7220eu
0800 0857	China, China R International 11785as 11880as 15350as 15625va 17490eu 17540as	9415as 15465as
0800 0900 0800 0900	Anguilla, University Network Australia, ABC/R Australia 5995pa 9475pa 9580pa 9710pa 12080pa 15240pa	6090na 7410pa 11945pa
0800 0900 0800 0900 0800 0900 0800 0900	Bahrain, R Bahrain 6010me Canada, CFRX Toronto ON 6070do Canada, CFVP Calgary AB 6030do Canada, CKZN St Johns NF6160do	
0800 0900 0800 0900 0800 0900	Canada, CKZU Vancouver BC Eqt Guinea, Pan Am BC/R Africa Germany, R 6150 6070eu	6160do 15190af
0800 0900 0800 0900 0800 0900	Malaysia, RTM Kajang/Traxx FM Micronesia, V6MP/Cross R/Pohnpei	7295do 4755 as
0800 0900 DRM 0800 0900 DRM 0800 0900 mtwhf	New Zealand, R New Zealand Int New Zealand, R New Zealand Int Nigeria, VO Nigeria 15120af	9765ра 9870ра
0800 0900 0800 0900	Palau, T8WH/World Harvest R Papua New Guinea, R Fly 3915do	17650as
0800 0900	Russia, VO Russia 9625eu 15745as 21800va 21830va	11635eu 21840as
0800 0900 DRM 0800 0900 mtwhf 0800 0900 Sun 0800 0900	Russia, VO Russia 9625eu South Africa, Channel Africa South Africa, R Mirror Intl 7205af South Korea, KBS World R 9570as	9625af 17760af
0800 0900	UK, BBC World Service 5875eu 7355eu 12095af 15310as	6190af 15400af 17790as
0800 0900		5765usb
0800 0900 0800 0900	USA, Overcomer Ministry 3185na USA, WBCQ Monticello ME9330am	5890na
0800 0900 0800 0900	USA, WEWN/EWTN Irondale AL USA, WHRI Cypress Creek SC 9930as	11520af 7315sa
0800 0900 0800 0900	USA, WTWW Lebanon TN 5830na USA, WWCR Nashville TN 3215eu 5890va 5935af	4840na
0800 0900 0815 0827	USA, WWRB Manchester TN Nepal, R Nepal 5005do	3185na
0830 0900 0830 0900 0830 0900 0850 0900 mtwhf	Australia, NT VL8A Alice Springs Australia, NT VL8K Katherine Australia, NT VL8T Tennant Creek Guam, KTWR/TWR Asia 15200as	2310do 2485do 2325do

### 0900 UTC - 4AM EST / 3AM CST / 1AM PST

0900 0930 mtwhf 0900 0930	Guam, KTWR/TWR Asia USA, WHRI Cypress Creek S	C d	6195sa
0900 0930 mtwhfa 0900 0957	USA, WRMI/R Prague relays China, China R International 15210as 15270eu 1	9 15350as 1	
0900 1000 0900 1000	17570eu 17650eu 1 Anguilla, University Network Australia, ABC/R Australia	6	17750va 6090na 11945pa
0900 1000 0900 1000	Australia, NT VL8A Alice Spr Australia, NT VL8K Katherine	ings 2	2310do 2485do
0900 1000 0900 1000 0900 1000	Australia, NT VL8T Tennant C Bahrain, R Bahrain C Canada, CFRX Toronto ON C	5010me	2325do
0900 1000 0900 1000	Canada, CFVP Calgary AB & Canada, CKZN St Johns NF &	6030do 6160do	
0900 1000 0900 1000 0900 1000	Canada, CKZU Vancouver BC Germany, Mighty KBC Radio Germany, R 6150		6160do 6095eu

0900 1000 Sat 0900 1000 0900 1000 0900 1000 DRM 0900 1000 DRM	Italy, IRRS Shortwave Malaysia, RTM Kajang/Traz Micronesia, V6MP/Cross R, New Zealand, R New Zeala New Zealand, R New Zeala	x FM /Pohnpei and Intl and Intl	7295do 4755 as 9870pa 9765pa
0900 1000 mtwhf	Nigeria, VO Nigeria		17/50
0900 1000 0900 1000	Palau, T8WH/World Harve		17650as
0900 1000	Papua New Guinea, R Fly Russia, VO Russia		15745as
0900 1000	21800va 21820va	9023eU	1374305
0900 1000 DRM	Russia, VO Russia	9625eu	
0900 1000 mtwhf	South Africa, Channel Africa		9625af
0900 1000	UK, BBC World Service		
	9740as 11895as		
	15310as 15400af		
	17790as 17830af		
0900 1000	USA, AFN/AFRTS	4319usb	5765usb
	12759usb 13362usb		
0900 1000 0900 1000	USA, Overcomer Ministry	3185na	5890na
0900 1000	USA, WBCQ Monticello ME		
0900 1000	USA, WEWN/EWTN Irond	ale AL	11520af
0900 1000	USA, WHRI Cypress Creek	SC	9930as
	11565ра		
0900 1000	USA, WTWW Lebanon TN		
0900 1000	USA, WWCR Nashville TN	3215eu	4840af
	5890va 5935af		
	USA, WWRB Manchester T		3185na
0905 0910	Pakistan, R Pakistan Externa	I SVC	15725eu
0930 1000 fs	17700eu China, VO the Strait	6115do	
0/00 1000 13		011500	

### 1000 UTC - 5AM EST / 4AM CST / 2AM PST

1000 1018 mtwhf 1000 1030 Sat	Guam, KTWR/TWR Asia 11840pc Guam, KTWR/TWR Asia 11840pc	
1000 1030	Japan, R Japan/NHK World 11740as	9625as
1000 1030	Vietnam, VO Vietnam/Overseas Svc 12020as	9840as
1000 1057	China, China R International 7215as 11640as 13590as 15190as 15210pa 15350as 17690va	
1000 1057	North Korea, VO Korea 6170va 9850as	9335sa
1000 1058 1000 1100 1000 1100	New Zealand, R New Zealand Intl Anguilla, University Network Australia, ABC/R Australia 6020pa 11945pa	9765pa 11775na 9580pa
1000 1100 Sat/Sun 1000 1100 1000 1100 1000 1100 1000 1100 1000 1100 1000 1100 1000 1100	Australia, ABC/R Australia 9475pa Australia, NT VL8A Alice Springs Australia, NT VL8K Katherine Australia, NT VL8T Tennant Creek Bahrain, R Bahrain 6010me Canada, CFRX Toronto ON 6070do Canada, CFVP Calgary AB 6030do	2310do 2485do 2325do
1000 1100 1000 1100 1000 1100 1000 1100	Canada, CKZN St Johns NF6160do Canada, CKZU Vancouver BC Germany, Mighty KBC Radio Germany, R 6150 6070eu	6160do 6095eu
1000 1100	India, AİR/External Svc 7270as 13695pa 15030as 15410as 17895pa	13605as 17510pa
1000 1100 1000 1100 1000 1100 1000 1100 DRM 1000 1100 mtwhf 1000 1100	Indonesia, VO Indonesia 9526va Malaysia, RTM Kajang/Traxx FM Micronesia, V6MP/Cross R/Pohnpei New Zealand, R New Zealand Intl Nigeria, VO Nigeria 9690af Russia, VO Russia 7260as	7295do 4755as 9870pa 9625eu
1000 1100 DRM 1000 1100 1000 1100 mtwhf 1000 1100	15745as Russia, VO Russia 9625eu Saudi Arabia, BSKSA/European Pgm South Africa, Channel Africa UK, BBC World Service 6190af 9740as 11760va 12095af	9625af 6195as 15285as
1000 1100 Sat/Sun 1000 1100	15310as 15575eu 17790as UK, BBC World Service 17830af USA, AFN/AFRTS 4319usb 12759usb 13362usb	5765usb

I.

1000 1100 1000 1100	USA, KNLS Anchor Point AK USA, Overcomer Ministry 3185na	9615as 5890na
1000 1100 1000 1100	USA, WBCQ Monticello ME9330am USA, WEWN/EWTN Irondale AL	11520af
1000 1100	USA, WHRI Cypress Creek SC 9930as 11565pa	7315sa
1000 1100	USA, WTWW Lebanon TN 5830na	
1000 1100	USA, WWCR Nashville TN 4840na 5935af 6875af	5890va
1000 1100	USA, WWRB Manchester TN	3185na
1030 1100	Iran, VO Islamic Rep of Iran 21575va	21610va
1030 1100 Sun	Italy, IRRS Shortwave 9510va	
1030 1100	Mongolia, Voice of Mongolia	12085as
1059 1100	New Zealand, R New Zealand Intl	17675pa

#### 1100 UTC - 6AM EST / 5AM CST / 3AM PST

1100 1105	Pakistan, R Pakistan External Svc 17700eu	15725eu
1100 1127 1100 1130 Sat/Sun 1100 1130 f/DRM 1100 1130 Sat/DRM 1100 1130 mtwhf	Iran, VO Islamic Rep of Iran 21575va Canada, Bible Voice Broadcasting Japan, R Japan/NHK World South Korea, KBS World R 9760eu UK, BBC World Service 15400af	21610va 15390as 9760eu
1100 1130 1100 11 <i>57</i>	Vietnam, VO Vietnam/Overseas Svc China, China R International 9570as 11650as 11795as 13645as 13665as 13720as	7285as 5955as 13590as 17490va
1100 1158 DRM 1100 1200 1100 1200	New Zealand, R New Zealand Intl Anguilla, University Network Australia, ABC/R Australia 5995pa 6080as 6140as 9580as	9870pa 11775na 6020pa 11945pa
1100 1200 DRM 1100 1200 1100 1200 1100 1200 1100 1200	Australia, ABC/R Australia 12080pa Australia, NT VL8A Alice Springs Australia, NT VL8K Katherine Australia, NT VL8T Tennant Creek	2310do 2485do 2325do
1100 1200 1100 1200 1100 1200 1100 1200 1100 1200	Bahrain, R Bahrain 6010me Canada, CFRX Toronto ON 6070do Canada, CFVP Calgary AB 6030do Canada, CKZN St Johns NF6160do	
1100 1200 1100 1200 Sat/Sun 1100 1200 1100 1200 Sun	Canada, CKZU Vancouver BC Germany, Mighty KBC Radio Germany, R 6150 6070eu Italy, IRRS Shortwave 9510va	6160do 6095eu
1100 1200 1100 1200 1100 1200 mtwhf	New Zealand, R New Zealand Intl Nigeria, VO Nigeria 9690af	7295do 17675pa
1100 1200	Russia, VO Russia 7260as 9625eu	9560as
1100 1200 DRM 1100 1200 1100 1200 mtwhf 1100 1200 1100 1200	Russia, VO Russia 9625eu Saudi Arabia, BSKSA/European Pgm South Africa, Channel Africa Taiwan, R Taiwan Intl 7445as UK, BBC World Service 6190af 9740as 11760va 11895as	9625af 9465as 6195as
1100 1200	9740as 11760va 11895as 15285as 15310as 17790as USA, AFN/AFRTS 4319usb 12759usb 13362usb	17830af 5765usb
1100 1200 1100 1200 1100 1200	USA, Overcomer Ministry 3185na USA, Overcomer Ministry 13570as USA, WBCQ Monticello ME9330am	5890na
1100 1200 1100 1200	USA, WEWN/EWTN Irondale AL USA, WHRI Cypress Creek SC 9930as 11565pa	11520af 7315ca
1100 1200 1100 1200	USA, WTWW Lebanon TN 5830na USA, WWCR Nashville TN 5890af 6875af 9880va	5935af
1100 1200 1115 1130 f 1130 1200 f 1130 1200	USA, WWRB Manchester TN Canada, Bible Voice Broadcasting Vatican City State, Vatican R17590va Vietnam, VO Vietnam/Overseas Svc 12020as	3185na 15390as 21650va 9840as

#### 1200 UTC - 7AM EST / 6AM CST / 4AM PST

1200 1230	Japan, R Japan/NHK World	11740as
	15190na	
1200 1230	Saudi Arabia, BSKSA/European Pgm	15250as

1200 1230asmtwh 1200 1256	USA, WHRI Cypress Creek Romania, R Romania Intl 17765af 21570af	SC 15460eu	9930as 17530eu
1200 1257	China, China R Internationa 7250as 9460as	9600as 11760as	17490eu
1200 1258 1200 1300 1200 1300	New Zealand, R New Zeala Anguilla, University Network Australia, ABC/R Australia 9580as 11945pa	and Intl k	17675pa 11775na 6140as
1200 1300 DRM 1200 1300 1200 1300 1200 1300 1200 1300 1200 1300 1200 1300 1200 1300	Australia, ABC/R Australia Australia, NT VL8A Alice Sp Australia, NT VL8K Katherin Australia, NT VL8T Tennant	orings e Creek 6010me 6070do 6030do	2310do 2485do 2325do
1200 1300 1200 1300 1200 1300 Sat/Sun 1200 1300 1200 1300 Sun	Canada, CKZU Vancouver I Ethiopia, R Ethiopia/Natl Sv Germany, Mighty KBC Radi Germany, R 6150 Italy, IRRS Shortwave	3C /c	6160do 9705do 6095eu
1200 1300 1200 1300 mtwhf 1200 1300 DRM 1200 1300	Malaysia, RTM Kajang/Traz Nigeria, VO Nigeria Russia, VO Russia Russia, VO Russia	cx FM	7295do
1200 1300	9560as 9625eu UK, BBC World Service 6195as 9740as	12075as 5875as 11760va 17640af	6190af 11895as
1200 1300	USA, AFN/AFRTS	4319usb	5765usb
1200 1300	12759usb 13362usb USA, BBG/VO America 11750va 12150va	7520va	9640va
1200 1300 1200 1300 1200 1300 mtwhf 1200 1300 1200 1300 1200 1300	USA, KNLS Anchor Point Ak USA, Overcomer Ministry USA, Overcomer Ministry USA, Overcomer Ministry USA, WBCQ Monticello ME	3185na 5890na 13570as 9330am	9615as 11520af
1200 1300	USA, WEWN/EWTN Irond USA, WHRI Cypress Creek 11565pa	SC	9840na
1200 1300 1200 1300	USA, WTWW Lebanon TN USA, WWCR Nashville TN 15825eu	5830na 5935na	9980va
1200 1300 1215 1300 1230 1300	USA, WWRB Manchester TI Egypt, R Cairo 17870as Bangladesh, Bangladesh Be 15105as		3185na
1230 1300 1230 1300 1230 1300 1230 1300 1230 1300	South Korea, KBS World R Thailand, R Thailand World USA, WHRI Cypress Creek Vietnam, VO Vietnam/Over 12020as	Svc SC	9720pa 9930as 9840as

#### 1300 UTC - 8AM EST / 7AM CST / 5AM PST

		st R	11925as
Japan, R Japan China, China R	n/NHK World Internationa		11730as 5995as 9730va
9765as	9870as	1176'0as	
		7570eu	9335na
Anguilla, Unive	ersity Networ	k	11775na
Australia, ABC	/R Áustralia		6020ра
Australia, ABC	/R Australia	5995pa	
Australia, NT V	L8A Alice Sp	orings '	2310do
			2485do
Canada, CFRX	Toronto ON	6070do	
	Egypt, R Cairo Japan, R Japar China, China R 7300na 9765as 11980as North Korea, N 11710na Anguilla, Unive Australia, ABC 9580pa Australia, NT N Australia, NT N Bahrain, R Bah Canada, CFRX	Egypt, R Cairo 17870as Japan, R Japan/NHK World China, China R Internationa 7300na 9570as 9765as 9870as 11980as 13670eu North Korea, VO Korea 11710na 12015eu Anguilla, University Networl Australia, ABC/R Australia 9580pa 11945pa Australia, ABC/R Australia Australia, NT VL8A Alice Sp Australia, NT VL8A Alice Sp Australia, NT VL8K Katherin Bahrain, R Bahrain Canada, CFRX Toronto ON	Japan, R Japan/NHK World China, China R International 7300na 9570as 9655pa 9765as 9870as 11760as 11980as 13670eu 13790eu North Korea, VO Korea 7570eu 11710na 12015eu Anguilla, University Network Australia, ABC/R Australia 5940as

1300 1400 1300 1400 1300 1400 Sat/Sur 1300 1400 1300 1400	Canada, CKZN St Johns NF6160do Canada, CKZU Vancouver BC 6160do Germany, Mighty KBC Radio 6095eu Germany, R 6150 6070eu Indonesia, VO Indonesia 9526va
1300 1400 1300 1400	Malaysia, RTM Kajang/Traxx FM 7295do New Zealand, R New Zealand Intl 5950pa
1300 1400 mtwhf 1300 1400 DRM 1300 1400	Nigeria, VO Nigeria 9690af Russia, VO Russia 9625eu Russia, VO Russia 7260as 9560as 12075as
1300 1400 1300 1400 1300 1400	South Korea, KBS World R 15575as Tajikistan, VO Tajik 7245va UK, BBC World Service 5875as 6190af
1000 1400	6195as 9410as 9740as 11760as 11890as 12095af 15310as 15400as 17790as 17830af 21470af
1300 1400	USA, AFN/AFRTS 4319usb 5765usb 12759usb 13362usb
1300 1400 Sat/Sur	
1300 1400 1300 1400 mtwhf 1300 1400 1300 1400	USA, KJES Vado NM 11715na USA, Overcomer Ministry 9980na USA, Overcomer Ministry 13570na USA, WBCQ Monticello ME9330am
1300 1400 1300 1400 1300 1400	USA, WEWN/EWTN Irondale AL 15610eu USA, WHRI Cypress Creek SC 9930as 11565pa
1300 1400 Sat/Sur 1300 1400 1300 1400 1300 1400	
1300 1400	USA, WWCR Nashville TN 7490af 9980va 13845eu 15825eu
1300 1400 1315 1345	USA, WWRB Manchester TN 9370na Bangladesh, Bangladesh Betar/Ext Svc 7250as
1330 1400 f	Clandestine, JSR/Shiokaze/Sea Breeze 5910as 5985as 6135as
1330 1400	India, AIR/External Svc 9690as 11620as 13710as
1330 1400 1330 1400	Turkey, VO Turkey 12035eu Vietnam, VO Vietnam/Overseas Svc 9840as 12020as

#### 1400 UTC - 9AM EST / 8AM CST / 6AM PST

400 1415 Sun 400 1425 mthf 400 1430 f	USA, Pan Amer Broadcasting Guam, KTWR/TWR Asia 15225as Clandestine, JSR/Shiokaze/Sea Breez	15205as .e
400 1430	5910as 5985as 6135as Japan, R Japan/NHK World 11705al 11925as	11695as
400 1430 400 1430 400 1430 400 1430	Laos, LNR Natl Svc/Vientane Serbia, International R Serbia Thailand, R Thailand World Svc Turkey, VO Turkey 12035eu	6130do 9635eu 9950va
400 1430 400 1435 swa 400 1445 Sat	USA, WHRI Cypress Creek SC Guam, KTWR/TWR Asia 15225as Guam, KTWR/TWR Asia 11580as	9950as
400 1457	China, China R International 7300na 9460as 9765pa 9870as 11665eu 13625as 13740va 17630va	
400 1500 400 1500	Anguilla, University Network Australia, ABC/R Australia 5940as 9580pa 11945pa	11775na 5995pa
400 1500 400 1500 400 1500 400 1500	Australia, NT VL8A Alice Springs Australia, NT VL8K Katherine Australia, NT VL8T Tennant Creek Bahrain, R Bahrain 6010me	2310do 2485do 2325do
400 1500 Sun 400 1500 400 1500 400 1500	Canada, Bible Voice Broadcasting Canada, CFRX Toronto ON 6070do Canada, CFVP Calgary AB 6030do Canada, CKZN St Johns NF6160do	15470as
400 1500 400 1500 400 1500 Sat/Sun 400 1500	Canada, CKZU Vancouver BC Eqt Guinea, Pan Am BC/R Africa Germany, Mighty KBC Radio Germany, R 6150 6070eu	6160do 15190af 6095eu
400 1500	India, AÍR/External Svc 9690as 13710as	11620as

1400 1500 1400 1500	Malaysia, RTM Kajang/Traxx FM New Zealand, R New Zealand Intl	7295do 5950pa
1400 1500 mtwhf 1400 1500 1400 1500	Nigeria, VO Nigeria 9690af Oman, R Sultanate of Oman Russia, VO Russia 4960va 7260as 9560as 12075as	15560af 6235as
1400 1500 1400 1500	South Korea, KBS World R         9640as           UK, BBC World Service         5845as           6190af         11760as         11890as           15310as         15400as         17640af           21470af         1         17640af	
1400 1500		5765usb
1400 1500 mtwhf	USA, BBG/VO America 7520va 12150va	9760va
1400 1500	USA, BBG/VO America 4930af 15580af 17530af 17725af	6080af
1400 1500 1400 1500 mtwhf	USA, KJES Vado NM 11715nc USA, Overcomer Ministry 9980na 13810me	13570ca
1400 1500 1400 1500	USA, Overcomer Ministry 9370va USA, WBCQ Monticello ME9330am	9460eu
1400 1500 1400 1500 Sat/Sun	USA, WEWN/EWTN Irondale AL USA, WHRI Cypress Creek SC 21600af	15610eu 9840na
1400 1500 1400 1500 1400 1500 1400 1500	USA, WINB Red Lion PA 13570ca USA, WJHR Intl Milton FL 15550 USA, WRNO New Orleans LA USA, WTWW Lebanon TN 9479na	lsb 7505na
1400 1500	USA, WWCR Nashville TN 7490af 13845eu 15825eu	9980va
1400 1500 1415 1427	USA, WWRB Manchester TN Nepal, R Nepal 5005do	9370na
1415 1427 1415 1430 1425 1455	USA, Pan Amer Broadcasting Swaziland, TWR Africa 6025af	15205as
1425 1455 1430 1445 Sun 1430 1500 1430 1500 Sat 1430 1500 1430 1500	Swazilana, IVVK Africa 0023ar USA, Pan Amer Broadcasting Australia, ABC/R Australia 9475as Canada, Bible Voice Broadcasting China, China Business R 6190do China, China Natl R/CNR11 4920do 6130do	15205as 11660as 15470as 7220do 4905do
1430 1500 1430 1500	Palau, T8WH/World Harvest R USA, WHRI Cypress Creek SC	11925as 9965as
1430 1500 1445 1500	USA, WRMI/R Prague relay 9955ca Australia, HCJB Global Australia	15340as

#### 1500 UTC - 10AM EST / 9AM CST / 7AM PST

1500 1530 1500 1530 1500 1530 Sun 1500 1530 Sun 1500 1530 Sun	Australia, ABC/R Australia 11945pc Australia, HCJB Global Australia Canada, Bible Voice Broadcasting Germany, R Santec 15190as Italy, IRRS Shortwave 15190va	15340as 13740as
1500 1530	Vietnam, VO Vietnam/Overseas Svc 9840as 12020as	7285as
1500 1550 1500 1557		9785eu
1500 1557	North Korea, VO Korea 7570eu 11710ng 12015eu	
1500 1600 1500 1600	Anguilla, University Network Australia, ABC/R Australia 5940as 7240pa 9475as 11660as	11775na 5995pa
1500 1600 1500 1600 1500 1600 1500 1600 1500 1600 1500 1600	Australia, NT VL8A Alice Springs Australia, NT VL8K Katherine Bahrain, R Bahrain 6010me Canada, CFRX Toronto ON 6070do Canada, CFVP Calgary AB 6030do Canada, CKZN St Johns NF 6160do	2310do 2485do
1500 1600 1500 1600 1500 1600 Sat/Sun 1500 1600	Canada, CKZU Vancouver BC Eqt Guinea, Pan Am BC/R Africa Germany, Mighty KBC Radio Germany, R 6150 6070eu	6160do 15190af 6095eu
1500 1600 1500 1600 mtwhf	Malaysia, RTM Kajang/Traxx FM Nigeria, VO Nigeria 15120af	7295do
1500 1600 1500 1600	Palau, T8WH/World Harvest R Russia, VO Russia 4960va 11985me	15680as 5900as

1500 1600 mtwhf 1500 1600	South Africa, Channel Africa UK, BBC World Service 5845as 5975as 6190af 6195as 9490af 9740as 9505af 12095af 15400af 17640af 21470af	11760eu
1500 1600		5765usb
1500 1600	USA, BBG/VO America 4930af	6080af 12150va
1500 1600	USA, KJES Vado NM 11715na	
1500 1600	USA, KNLS Anchor Point AK	9655as
1500 1600 mtwhf	USA, Overcomer Ministry 9980na 13810me	
1500 1600 Sat	USA, Overcomer Ministry 15420na	
1500 1600	USA, WBCQ Monticello ME9330am	
1500 1600	USA, WEWN/EWTN Irondale AL	15610eu
1500 1600 Sat	USA, WHRI Cypress Creek SC	21630af
1500 1600 Sun	USA, WHRI Cypress Creek SC	17570eu
1500 1600 Sat/Sun	USA, WHRI Cypress Creek SC	9840na
1500 1600 1500 1600	USA, WINB Red Lion PA 13570ca USA, WJHR Intl Milton FL 15550	lsb
1500 1600		150 7505na
1500 1600	USA, WRNO New Orleans LA USA, WTWW Lebanon TN 9479na	/ 505110
1500 1600	USA, WWCR Nashville TN 7490af	9980va
1300 1000	13845eu 15825eu	//0044
1500 1600	USA, WWRB Manchester TN	9370na
1515 1530 Sat	Canada, Bible Voice Broadcasting	13740as
1525 1555 Sat/Sun	Swaziland, TWR Africa 6025af	
1530 1545	India, AIR/External Svc 9910as	
1530 1549 smtwhf	Vatican City State, Vatican R7485as	
1530 1550 smtwhf	Vatican City State, Vatican R7485as Vatican City State, Vatican R15595as	
1530 1550 smtwhf/D	RM Vatican City State, Vatican R	15775as
1530 1600	Afghanistan, R Afghanistan 7200as	
1530 1600	Australia, ABC/R Australia 11880pa	
1530 1600 DRM	Belgium, The Disco Palace 12115as	
1530 1600 h		13740as
1530 1600	Iran, VO Islamic Rep of Iran 13785va 15525va	13/83/0
1530 1600	Mongolia, Voice of Mongolia	12015as
1530 1600 smtwa	Sri Lanka, AWR Asia 15255as	1201000
1530 1600 Sat	Vatican City State, Vatican R7585as	15595as
1530 1600 Sat	Vatican City State, Vatican R15775as	
1551 1600	New Zealand, R New Zealand Intl	9765pa
1551 1600 DRM	New Zealand, R New Zealand Intl	7440 <sup>'</sup> pa

#### 1600 UTC - 11AM EST / 10AM CST / 8AM PST

1600 1627 1600 1630	Iran, VO Islamic Rep of Iran 13785vc Australia, ABC/R Australia 9580as	
1600 1630 DRM 1600 1630	Belgium, The Disco Palace 12115as Indonesia, AWR Asia/Pacific 15660as	s 15215as
1600 1650 DRM 1600 1657	New Zealand, R New Zealand Intl China, China R International 6155as 7235af 7255af 7435eu 9435eu 9460eu 9600eu 9875as	7440pa 6060as 7420af 9570eu
1600 1657	North Korea, VO Korea 9990va	
1600 1657	Vietnam, VO Vietnam/Overseas Svc 7280eu 9550me 9730eu	7216me
1600 1658	Taiwan, R Taiwan Intl 9440as	15485as
1600 1700	Anguilla, University Network	11775na
1600 1700	Australia, ABC/R Australia 5940as	5995pa
	7240pa 9475as 11660pa	
1600 1700	Australia, NT VL8A Alice Springs	2310do
1600 1700	Australia, NT VL8K Katherine	2485do
1600 1700	Bahrain, R Bahrain 6010me	
1600 1700	Canada, CFRX Toronto ON 6070do	
1600 1700 1600 1700	Canada, CFVP Calgary AB 6030do	
1600 1700	Canada, CKZN St Johns NF6160do Canada, CKZU Vancouver BC	6160do
1600 1700	Egypt, R Cairo 15345af	010000
1600 1700	Egt Guinea, Pan Am BC/R Africa	15190af
1600 1700	Ethiopia, R Ethiopia/External Svc	7235af
1000 1700	9558af	/ 20001
1600 1700 wa	Germany, Hamburger Lokalradio	7265eu
1600 1700 DRM	Germany, Mighty KBC Radio	9755eu
1600 1700	Germany, R 6150 6070eu	

1600 1700 1600 1700 1600 1700 1600 1700	Malaysia, RTM Kajang/Traxx FM New Zealand, R New Zealand Intl Palau, T8WH/World Harvest R Russia, VO Russia 4960va 5900as 5995as 7390as	7295do 9765pa 15680as 5885as
1600 1700 1600 1700	South Korea, KBS World R         9515eu           UK, BBC World Service         3255af           5975as         6190af         9410va           9915eu         12095af         15400af           17830af         21470af         21660af	9505as 17640af
1600 1700		5765usb
1600 1700	USA, BBG/VO America 4930af 15580af 17895af	6080af
1600 1700 mtwhf 1600 1700 1600 1700	USA, Overcomer Ministry 9980na USA, Overcomer Ministry 9370va USA, WBCQ Monticello ME9330am	
1600 1700 Sat 1600 1700 1600 1700	USA, WBCQ Monticello ME15420ar USA, WEWN/EWTN Irondale AL USA, WHRI Cypress Creek SC 21630af	
1600 1700 1600 1700 1600 1700 1600 1700	USA, WINB Red Lion PA 13570cc USA, WJHR Intl Milton FL 15550 USA, WRNO New Orleans LA USA, WTWW Lebanon TN 9479na	lsb 7505na
1600 1700	USA, WWCR Nashville TN 9980va 13845eu 15825eu	12160af
1600 1700 1630 1700 1630 1700 m	USA, WWRB Manchester TN Indonesia, AWR Asia/Pacific South Africa, R Mirror Intl 4895af	9370na 15660as
1645 1700 mw 1645 1700 thfas 1651 1700	Canada, Bible Voice Broadcasting Canada, Bible Voice Broadcasting New Zealand, R New Zealand Intl	9715me 9715me 9890pa

#### 1700 UTC - 12PM EST / 11AM CST / 9AM PST

1700 1710 1700 1710	Pakistan, Azad Kashmir R 3975do Pakistan, R Pakistan External Svc	4790do 15725eu
1700 1715 f 1700 1730 1700 1730 DRM 1700 1730 m	17700eu Canada, Bible Voice Broadcasting Australia, ABC/R Australia 11660as Germany, AWR Europe 9755eu South Africa, R Mirror Intl 4895af	9715me
1700 1745 h 1700 1750 DRM 1700 1750 1700 1757	Canada, Bible Voice Broadcasting New Zealand, R New Zealand Intl New Zealand, R New Zealand Intl China, China R International 6100as 6140as 6155eu 7205af 7255as 7410as 7425eu 7435af 9460eu	9715me 9890pa 9765pa 6090as 6165as 7420af 9570eu
1700 1758	Taiwan, R Taiwan Intl 15690af	11775ng
1700 1800 1700 1800	Anguilla, University Network Australia, ABC/R Australia 5995pa	9475as
	9500pa 9580pa 11880pc	
1700 1800 1700 1800	Australia, NT VL8A Alice Springs Australia, NT VL8K Katherine	2310do 2485do
1700 1800	Bahrain, R Bahrain 6010me	240000
1700 1800 tas 1700 1800 1700 1800 1700 1800	Canada, Bible Voice Broadcasting Canada, CFRX Toronto ON 6070do Canada, CFVP Calgary AB 6030do Canada, CKZN St Johns NF6160do	9715me
1700 1800 1700 1800	Canada, CKZU Vancouver BC	6160do
1700 1800 1700 1800 1700 1800	Egypt, R Cairo 15345af Eqt Guinea, Pan Am BC/R Africa Germany, R 6150 6070eu	15190af
1700 1800 1700 1800 1700 1800	Malaysia, RTM Kajang/Traxx FM Palau, T8WH/World Harvest R Russia, VO Russia 4960va 5955as 7390as	7295do 15680as 5900as
1700 1800 mtwhf 1700 1800 1700 1800 Sat/Sun	South Africa, Channel Africa Swaziland, TWR Africa 3200af Swaziland, TWR Africa 3200af	15235af
1700 1800	UK, BBC World Service 3255af 5975as 6190af 12095af	5845as 15400af 21660af
1700 1800	USA, AFN/AFRTS 4319usb	5765usb
1700 1800	12759usb 13362usb USA, BBG/VO America 6080af 15580af 17895af	13755af
1700 1800 mtwhf	USA, Overcomer Ministry 9980na	

1700 1800 Sat 1700 1800	USA, Overcomer Ministry 15420nd USA, Overcomer Ministry 9370va	
1700 1800 1700 1800 1700 1800	USA, WBCQ Monticello ME9330am USA, WEWN/EWTN Irondale AL USA, WHRI Cypress Creek SC 21630af	15610me 9840na
1700 1800	USA, WINB Red Lion PA 13570cc	
1700 1800 1700 1800	USA, WJHR Intl Milton FL 15550 USA, WRNO New Orleans LA	isb 7505na
1700 1800 1700 1800	USA, WTWW Lebanon TN 9479na USA, WWCR Nashville TN 9980va 13845eu 15825eu	12160af
1700 1800	USA, WWRB Manchester TN	
1715 1729	Vatican City State, Vatican R11935vc	I
1730 1757	Vatican City State, Vatican R11625af 15570af	13765af
1730 1800	Australia, ABC/R Australia 6080pa	
1730 1800	Turkey, VO Turkey 11730vc	I
1745 1800	Bangladesh, Bangladesh Betar/Ext Sv 7250eu	
1745 1800	India, AIR/External Svc 7550eu 9950eu 11580af 11670eu 13695af 17670af	
1751 1800	New Zealand, R New Zealand Intl	11725pa
1751 1800 DRM	New Zealand, R New Zealand Intl	11675ра

#### 1800 UTC - 1PM EST / 12PM CST / 10AM PST

1800 1815 Sat 1800 1830 1800 1830 irreg 1800 1830 1800 1830 1800 1830	Canada, Bible Voice Broadcasting Japan, R Japan/NHK World Tanzania, Zanzibar BC/VO Tanzania Turkey, VO Turkey 11730va UK, BBC World Service 5975as USA, BBG/VO America 6080af	
1800 1830 Sat/Sun 1800 1830 1800 1850 DRM 1800 1856 DRM 1800 1856 1800 1857	15580af USA, BBG/VO America 4930af Vietnam, VO Vietnam/Overseas Svc New Zealand, R New Zealand Intl Romania, R Romania Intl 9780eu Romania, R Romania Intl 7300eu China, China R International	5955еи 11675ра 6100еи
1800 1857	7405eu North Korea, VO Korea 7570eu	12015eu
1800 1858 1800 1900	Taiwan, R Taiwan Intl 3965eu Anguilla, University Network	11775na
1800 1900 mtwhf 1800 1900	Argentina, RAE 15345eu Australia, ABC/R Australia 6080pa 9500pa 9580as 11880pa	
1800 1900 Sat/Sun 1800 1900 1800 1900 1800 1900 1800 1900	Australia, ABC/R Australia 9710as Australia, NT VL8A Alice Springs Australia, NT VL8K Katherine Bahrain, R Bahrain 6010me Bangladesh, Bangladesh Betar/Ext Sv 7250eu	2310do 2485do c
1800 1900 Sat/Sun 1800 1900 Sat	Canada, Bible Voice Broadcasting Canada, Bible Voice Broadcasting	9715me
1800 1900 Sun 1800 1900 1800 1900	Canada, Bible Voice Broadcasting Canada, CFRX Toronto ON 6070do Canada, CFVP Calgary AB 6030do	9470me 6030eu
1800 1900 Sun 1800 1900 1800 1900 1800 1900 1800 1900 1800 1900	Canada, Bible Voice Broadcasting Canada, CFRX Toronto ON 6070do Canada, CFVP Calgary AB 6030do Canada, CKZN St Johns NF 6160do Canada, CKZU Vancouver BC Fat Guinea, Pan Am BC /R Africa	
1800 1900 Sun 1800 1900 1800 1900 1800 1900 1800 1900	Canada, Bible Voice Broadcasting Canada, CFRX Toronto ON 6070do Canada, CFVP Calgary AB 6030do Canada, CKZN St Johns NF 6160do Canada, CKZU Vancouver BC Eqt Guinea, Pan Am BC/R Africa Germany, R 6150 6070eu India, AlR/External Svc 7550eu 9950eu 11580af 11670eu	6030eu 6160do 15190af
1800 1900 Sun 1800 1900 1800 1900 1800 1900 1800 1900 1800 1900 1800 1900 1800 1900 1800 1900 1800 1900 1800 1900	Canada, Bible Voice Broadcasting Canada, CFRX Toronto ON 6070do Canada, CFVP Calgary AB 6030do Canada, CKZN St Johns NF 6160do Canada, CKZU Vancouver BC Eqt Guinea, Pan Am BC/R Africa Germany, R 6150 6070eu India, AIR/External Svc 7550eu 9950eu 11580af 11670eu 13695af 17670af Kuwait, R Kuwait 15540eu Malaysia, RTM Kajang/Traxx FM New Zealand, R New Zealand Intl	6030eu 6160do 15190af
1800 1900 Sun 1800 1900 1800 1900	Canada, Bible Voice Broadcasting Canada, CFRX Toronto ON 6070do Canada, CFRX Toronto ON 6070do Canada, CFRX Toronto ON 6070do Canada, CKZN St Johns NF 6160do Canada, CKZU Vancouver BC Eqt Guinea, Pan Am BC/R Africa Germany, R 6150 6070eu India, AIR/External Svc 7550eu 9950eu 11580af 11670eu 13695af 17670af Kuwait, R Kuwait 15540eu Malaysia, RTM Kajang/Traxx FM New Zealand, R New Zealand Intl Nigeria, VO Nigeria 15120af Palau, T8WH/World Harvest R Russia, VO Russia 4960va	6030eu 6160do 15190af 9445va 11935af 7295do
1800 1900 Sun 1800 1900 1800 1900	Canada, Bible Voice Broadcasting Canada, CFRX Toronto ON 6070do Canada, CFVP Calgary AB 6030do Canada, CKZN St Johns NF 6160do Canada, CKZU Vancouver BC Eqt Guinea, Pan Am BC/R Africa Germany, R 6150 6070eu India, AIR/External Svc 7550eu 9950eu 11580af 11670eu 13695af 17670af Kuwait, R Kuwait 15540eu Malaysia, RTM Kajang/Traxx FM New Zealand, R New Zealand Intl Nigeria, VO Nigeria 15120af Palau, T8WH/World Harvest R Russia, VO Russia 4960va South Korea, KBS World R 7275eu Swaziland, TWR Africa 3200af	6030eu 6160do 15190af 9445va 11935af 7295do 11725pa 15680as
1800 1900 Sun 1800 1900 1800 1900	Canada, Bible Voice Broadcasting Canada, CFRX Toronto ON 6070do Canada, CFXX Toronto ON 6070do Canada, CFVP Calgary AB 6030do Canada, CKZN St Johns NF 6160do Canada, CKZU Vancouver BC Eqt Guinea, Pan Am BC/R Africa Germany, R 6150 6070eu India, AIR/External Svc 7550eu 9950eu 11580af 11670eu 13695af 17670af Kuwait, R Kuwait 15540eu Malaysia, RTM Kajang/Traxx FM New Zealand, R New Zealand Intl Nigeria, VO Nigeria 15120af Palau, T8WH/World Harvest R Russia, VO Russia 4960va South Korea, KBS World R 7275eu	6030eu 6160do 15190af 9445va 11935af 7295do 11725pa 15680as 11985va

1800 1900	USA, KJES Vado NM		
1800 1900 mtwhf	USA, Overcomer Ministry	9980na	
1800 1900	USA, Overcomer Ministry	9370va	9625me
1800 1900	USA, WBCQ Monticello MI	59330am	15420am
1800 1900	USA, WEWN/EWTN Irond	lale AL	15610me
1800 1900	USA, WHRI Cypress Creek	SC	9840na
	9930as 21630af		
1800 1900	USA, WINB Red Lion PA	13570ca	
1800 1900	USA, WTWW Lebanon TN	9479na	
1800 1900	USA, WWCR Nashville TN	9980va	12160af
	13845eu 15825eu		
1800 1900	USA, WWRB Manchester T	N	9370na
1815 1845 Sat	Canada, Bible Voice Broad	casting	6030eu
1815 1845 Sun	Canada, Bible Voice Broad	casting	9470me
1830 1845	Rwanda, R Rep Rwandaise		
1830 1900 mtwhf/DR	MNigeria, VO Nigeria		
1830 1900	South Africa, AWR Africa	11830af	
1830 1900	UK, BBC World Service		9410af
1830 1900	USA, BBG/VO America		6080af
1000 1700	13755af 15580af	-,,,,,,,,,,,,,,,,,,,,,,,,,,,,,,,,,,,,,,	00000
1851 1900 DRM	New Zealand, R New Zeal	and Intl	15720pa
1851 1900	New Zealand, R New Zeal		11725pa
			- 1
1900 UTC	- 2PM EST / 1PM CST /	11AM D	ST.
1300 010	- ZFM LST / IFM CST /		

1900 1930	Germany, Deutsche Well	le 11800af	12070af
1900 1930	15275af Vietnam, VO Vietnam/C 9730eu	Overseas Svc	7280eu
1900 1945	India, AIR/External Svc	7550eu af 11670eu	9445eu 11935af
1900 1950 1900 1957	New Zealand, R New Ze	ealand Intl	11725pa 7295va
1900 1957	North Korea, VO Korea 11535va 11910	7219eu	9975va
1900 2000 1900 2000	Anguilla, University Netv Australia, ABC/R Austra 9580pa 11660	work lia 6080pa las 11880pa	11775na 9500as
1900 2000 Sat/ 1900 2000 1900 2000 1900 2000 1900 2000 1900 2000 1900 2000	Sun Australia, ABC/R Austra Australia, NT VL8A Alice Australia, NT VL8K Kath Bahrain, R Bahrain Canada, CFRX Toronto C Canada, CFVP Calgary Canada, CKZN St Johns	e Springs erine 6010me ON 6070do AB 6030do	2310do 2485do
1900 2000 1900 2000	Canada, CKZU Vancouv Egypt, R Cairo 15290	ver BC	6160do
1900 2000 1900 2000 1900 2000 1900 2000 fas 1900 2000	Eqt Guinea, Pan Am BC, Germany, R 6150 Indonesia, VO Indonesia Italy, IRRS Shortwave Kuwait, R Kuwait 15540	/R Africa 6070eu 9526va 7290va	15190af
1900 2000 1900 2000 1900 2000 DRM 1900 2000 mtwł	Malaysia, RTM Kajang/ Micronesia, V6MP/Cros New Zealand, R New Ze	Traxx FM s R/Pohnpei	7295do 4755as 15720pa
1900 2000 1900 2000 mtwł 1900 2000 1900 2000 Sat/	Palau, T8WH/World Ha of Spain, R Exterior de Espa Swaziland, TWR Africa	arvest R	15680as 9665eu
1900 2000 1900 2000	Thailand, R Thailand Wo UK, BBC World Service 5945eu 6190a 11810af 12095	orld Svc 3255af f 9410af	9585eu 5875eu 9430af
1900 2000	USA, AFN/AFRTS 12759usb 13362	4319usb	5765usb
1900 2000	USA, BBG/VO America 15580af		6080af
1900 2000 mtwł 1900 2000		y 9370va	13570ca 9625me
1900 2000 Sat/ 1900 2000 1900 2000 1900 2000		y 9980na ME9330am ondale AL	15420am 15610me 9840na
1900 2000 1900 2000	USA, WINB Red Lion PA USA, WTWW Lebanon		

1900 2000	USA, WWCR Nashville TN 9980va 13845eu 15825eu	12160af
1900 2000	USA, WWRB Manchester TN	9370na
1905 1920 Sat	Mali, ORTM/R Mali 9635do	
1930 1957	Germany, Deutsche Welle 12070af	15275af
1930 2000	Eqt Guinea, Pan Am BC/R Africa	9515af
1930 2000	Iran, VO Islamic Rep of Iran 6040eu 12670af 15450af	7345eu
1930 2000	Serbia, International R Serbia	6100eu
1930 2000	Turkey, VO Turkey 6050eu	
1930 2000 Sun	USA, Pan Amer Broadcasting	6040af
1951 2000	New Zealand, R New Zealand Intl	17675pa

#### 2000 UTC - 3PM EST / 2PM CST / 12PM PST

2000 2027	Iran, VO Islamic Rep of Iran 6040eu 12670af 15450af	7345eu
2000 2027 2000 2030 2000 2030	Vatican City State, Vatican R11625af Australia, ABC/R Australia 6080pa	13765af 500as
2000 2030 2000 2030 2000 2030 Sat/Sun	Egypt, R Cairo 15290af Eqt Guinea, Pan Am BC/R Africa Swaziland, TWR Africa 3200af	9515af
2000 2030 2000 2030	Turkey, VO Turkey 6050eu USA, BBG/VO America 4930af 15580af	6080af
2000 2030 mtwhf 2000 2057	USA, Overcomer Ministry 13570ca China, China R International 5985af 7285eu 7295va 9440af 9600eu 11640eu	5960eu 7415eu
2000 2057	Germany, Deutsche Welle 9655af	
2000 2100 2000 2100	Anguilla, University Network Australia, ABC/R Australia 9580pa 11660pa 12080pa 15515pc	11775na 11650pa
2000 2100	Australia, NT VL8A Alice Springs	2310do
2000 2100	Australia, NT VL8K Katherine	2485do
2000 2100 2000 2100	Australia, NT VL8T Tennant Creek Bahrain, R Bahrain 6010me	2325do
2000 2100	Belarus, R Belarus 6155eu	11730eu
2000 2100 DRM	Belgium, The Disco Palace 17875nc	
2000 2100	Canada, CFRX Toronto ON 6070do	
2000 2100	Canada, CFVP Calgary AB 6030do	
2000 2100 2000 2100	Canada, CKZN St Johns NF6160do Canada, CKZU Vancouver BC	6160do
2000 2100 f	Clandestine, JSR/Shiokaze/Sea Breez	
	5910as 5985as 6135as	
2000 2100	Cuba, R Havana Cuba 11760ar	
2000 2100	Eqt Guinea, Pan Am BC/R Africa	15190af
2000 2100 2000 2100	Germany, R 6150 6070eu Italy, IRRS Shortwave 7290va	
2000 2100	Kuwait, R Kuwait 15540eu	
2000 2100	Malaysia, RTM Kajang/Traxx FM	7295do
2000 2100	Micronesia, V6MP/Cross R/Pohnpei	4755as
2000 2100 DRM 2000 2100	New Zealand, R New Zealand Intl	15720pa
2000 2100	New Zealand, R New Zealand Intl Palau, T8WH/World Harvest R	17675pa 15680as
2000 2100	UK, BBC World Service 3255af	
	UK, BBC World Service 3255af 9410af 9430af 11810af	12095af
2000 2100		5765usb
2000 2100 mtwhf	12759usb 13362usb USA, BBG/VO America 9480va	
2000 2100		9370va
2000 2100	9980na USA, WBCQ Monticello ME7490am 15420am	9330am
2000 2100	USA, WEWN/EWTN Irondale AL	15610me
2000 2100	USA, WHRI Cypress Creek SC 21630af	9505eu
2000 2100	USA, WINB Red Lion PA 13570co	
2000 2100 2000 2100	USA, WTWW Lebanon TN 9479na USA, WWCR Nashville TN 9980va	9905af 12160af
2000 2100	13845eu 15825eu	. 2 1 0 0 01
2000 2100	USA, WWRB Manchester TN	9370na
2030 2045	Thailand, R Thailand World Svc	9535eu
2030 2100 2030 2100	Australia, ABC/R Australia 9500pa USA, BBG/VO America 4930af	11695as 6080af
2000 2100	7560as 15580af	00000
2030 2100 Sat/Sun	USA, BBG/VO America 4930af	

2030 2100	Vietnam, VO Vi	ietnam/Ove	rseas Svc	7216me
	7280eu	9550me	9730eu	
2045 2100	India, AIR/Exte			
	9910pa	11620pa	11670eu	11740pa
2045 2100 DRM	India, ÁIR/Exte	rnal Svc	9950eu	

#### 2100 UTC - 4PM EST / 3PM CST / 1PM PST

	- 4FM EST / SFM CST / TFM FS	
2100 2115 mtwhf 2100 2130 mtwhfa	Moldova, R PMR/Pridnestrovye Albania, R Tirana 7465eu	7290eu
2100 2130 2100 2130 2100 2130 2100 2130 2100 2130	Australia, NT VL8A Alice Springs Australia, NT VL8K Katherine Australia, NT VL8K Katherine Australia, NT VL8T Tennant Creek Austria, AWR Europe 9830af	2310do 2485do 2325do
2100 2150 2100 2150 DRM 2100 21 <i>5</i> 7	New Zealand, R New Zealand Intl New Zealand, R New Zealand Intl New Zealand, R New Zealand Intl China, China R International 7205af 7285eu 7405af 9600eu	17675ра 15720ра 5960eu 7415eu
2100 21 <i>57</i> 2100 2200 2100 2200 2100 2200	North Korea, VO Korea 7570eu Angola, R Nac de Angola/Intl Svc Anguilla, University Network Australia, ABC/R Australia 9500pa 11650pa 11695pa 12080pa 15515pa 21740pa	12015eu 7217af 11775na 9660as 13630pa
2100 2200 2100 2200 2100 2200 2100 2200	Bahrain, R Bahrain6010meBelarus, R Belarus6155euCanada, CFRX Toronto ON6070doCanada, CFVP Calgary AB6030do	11730eu
2100 2200 2100 2200 2100 2200	Canada, CKZN St Johns NF6160do Canada, CKZU Vancouver BC	6160do
2100 2200 2100 2200 2100 2200 2100 2200	Egypt, R Cairo 11890eu 12050al Eqt Guinea, Pan Am BC/R Africa Germany, Deutsche Welle 11800af Germany, R 6150 6070eu	15190af 12070af
2100 2200	India, AlR/External Svc 7550eu 9910pa 11620pa 11670eu	9445eu 11740pa
2100 2200 DRM 2100 2200 2100 2200	India, AIR/External Svc 9950eu Malaysia, RTM Kajang/Traxx FM Micronesia, V6MP/Cross R/Pohnpei	7295do 4755 as
2100 2200 2100 2200	Palau, T8WH/World Harvest R Syria, R Damascus 9330va	15680as
2100 2200	UK, BBC World Service 3255af	3915as 6190af
2100 2200		12095af 5765usb
2100 2200 2100 2200 2100 2200 Sat/Sun	12759usb 13362usb USA, BBG/VO America 6080af USA, Overcomer Ministry 5900eu USA, Overcomer Ministry 9980na	15580af 9370va
2100 2200 307 307	USA, WBCQ Monticello ME7490am 15420am	9330am
2100 2200 2100 2200	USA, WEWN/EWTN Irondale AL USA, WHRI Cypress Creek SC 21630af	15610me 9490eu
2100 2200 2100 2200 2100 2200	USA, WINB Red Lion PA 13570ca USA, WTWW Lebanon TN 9479na USA, WWCR Nashville TN 6875eu	9905af 9350af
2100 2200	9980va 13845eu USA, WWRB Manchester TN 9370na	3215na
2130 2156 DRM 2130 2156	Romania, R Romania Intl 6030eu Romania, R Romania Intl 7310na 9435na	7380eu
2130 2200 2130 2200 2130 2200 2130 2200 2130 2200	Australia, NT VL8A Alice Springs Australia, NT VL8K Katherine Australia, NT VL8T Tennant Creek Turkey, VO Turkey 9610va	4835do 5025do 4910do
2145 2200 mtwhf 2151 2200 2151 2200 DRM	Moldova, R PMR/Pridnestrovye New Zealand, R New Zealand Intl New Zealand, R New Zealand Intl	7290eu 15720pa 17675pa

#### 2200 UTC - 5PM EST / 4PM CST / 2PM PST

2200 2230 2200 2230 DRM India, AIR/External Svc 11670eu 11740pa 9910pa 11620pa India, AIR/External Svc 9950eu

2200 2200 2200	2230 2230	Serbia, International R Serbia South Korea, KBS World R 3955eu Turkey, VO Turkey 9610va	6100eu
2200 2200 2200 2200	2257 2300	Egypf, R Cairo 11890eu 12050al China, China R International Anguilla, University Network Australia, ABC/R Australia 9660as 12080pa 13630pa 15230pa 15515pa 21740pa	5915eu 6090na 9855as 15415pa
2200 2200 2200 2200 2200 2200 2200	2300 2300 2300 2300 2300	Australia, NT VL8A Alice Springs Australia, NT VL8K Katherine Australia, NT VL8T Tennant Creek Bahrain, R Bahrain 6010me Canada, CFRX Toronto ON 6070do Canada, CFVP Calgary AB 6030do Canada, CKZN St Johns NF6160do	4835do 5025do 4910do
2200 2200	2300	Canada, CKZU Vancouver BC Cuba, R Havana Cuba 11880af	6160do
2200 2200	2300	Eqt Guinea, Pan Am BC/R Africa Germany, R 6150 6070eu	15190af
2200 2200	2300	Malaysia, RTM Kajang/Traxx FM Micronesia, V6MP/Cross R/Pohnpei	7295do 4755 as
	2300 2300 DRM 2300	New Zealand, R New Zealand Intl New Zealand, R New Zealand Intl Palau, T8WH/World Harvest R 15680as	15720pa 17675pa 15180na
		Russia, VO Russia 9395ca Spain, R Exterior de Espana 6125eu Taiwan, R Taiwan Intl 6115na UK, BBC World Service 3915as 5885af 5905as 6135as 7490as	15440na 5875as 6195as
2200	2300	USA, AFN/AFRTS 4319usb 12759usb 13362usb	5765usb
2200	2300 smtwhf	USA, BBG/VO America 5895va 7425va 7480va 11860va	7365va
2200	2300	USA, Overcomer Ministry 5900eu 9980na	9370va
2200 2200 2200		USA, WBCQ Monticello ME7490am USA, WEWN/EWTN Irondale AL USA, WHRI Cypress Creek SC 9505eu	9330am 15610me 9490eu
2200 2200 2200	2300	USA, WINB Red Lion PA 9265ca USA, WTWW Lebanon TN 9479na USA, WWCR Nashville TN 6875eu 9980va 13845eu	9905af 9350af
2200	2300	USA, WWRB Manchester TN 9370na	3215na
2230	2300	China, Xizang PBS 4905do	
2230		Indonesia, AWR Asia/Pacific	15320as
2245	2300	India, AIR/External Svc 9690as 11710as 13605as	9705as
2245	2300 DRM	India, AIR/External Svc 11645as	

#### 2300 UTC - 6PM EST / 5PM CST / 3PM PST

2300 0000 2300 0000	Anguilla, University Network Australia, ABC/R Australia 12080pa 15230pa 15415pa 17795pa	9660as 15415pa	6090na 9855as 15230pa 21740pa
2300 0000	Australia, NT VL8A Alice Sp	rings	4835do
2300 0000	Australia, NT VL8K Katherin	е	5025do
2300 0000	Australia, NT VL8T Tennant	Creek	4910do
2300 0000	Bahrain, R Bahrain	6010me	
2300 0000	Canada, CFRX Toronto ON	6070do	
2300 0000	Canada, CFVP Calgary AB	6030do	
2300 0000	Canada, CKZN St Johns NF		
2300 0000	Canada, CKZU Vancouver E	3C	6160do
2300 0000	Egypt, R Cairo 9965am	11510al	
2300 0000	Germany, R 6150	6070eu	
2300 0000	India, AIR/External Svc		9690as
	9705as 11710as	13605as	
2300 0000 DRM	India, AIR/External Svc	11645as	
2300 0000	Malaysia, RTM Kajang/Trax	x FM	7295do
2300 0000	Micronesia, V6MP/Cross R/		
2300 0000	New Zealand, R New Zeala	ind Intl	15720pa

2300 0000 DRM 2300 0000	New Zealand, R New Zealand Intl Palau, T8WH/World Harvest R 15680as	17675pa 7385na
2300 0000	Romania, R Romania Intl 6015eu 9530as 11810as	7220eu
2300 0000 2300 0000 2300 0000	Russia, VO Russia 9395ca	
2300 0000	Turkey, VO Turkey 5960va	
2300 0000	UK, BBC World Service 3915as	5875as
	5980as 6135as 6195as 9740as 11955as	7490as
2300 0000		5765usb
	12759usb 13362usb	
2300 0000	USA, BBG/VO America 5830va 7480va 11860va	7365va
2300 0000	USA, Overcomer Ministry 9370va	
2300 0000 mtwhf	USA, Overcomer Ministry 9980na	
2300 0000	USA, WBCQ Monticello ME7490am	
2300 0000	USA, WEWN/EWTN Irondale AL	
2300 0000 smtwhf	USA, WHRI Cypress Creek SC 9490eu	7315ca
2300 0000 Sat	USA, WHRI Cypress Creek SC 9505eu	7315ca
2300 0000 smtwhf	USA, WHRI Cypress Creek SC	9490eu
2300 0000	USA, WINB Red Lion PA 9265ca	
2300 0000	USA, WTWW Lebanon TN 9479na	9905af
2300 0000	USA, WWCR Nashville TN 3195eu 9980va 13845eu	5070af
2300 0000	USA, WWRB Manchester TN 9370na	3215na
2300 2357	China, China R International 5990ca 6145na 7350eu 9535as 11790as	5915as 7415as
2330 0000	Australia, ABC/R Australia 17750pc	1
2330 0000 tw		17700as
2330 0000 2330 0000	USA, WYFR/Family R 6115na Vietnam, VO Vietnam/Overseas Svc 12020as	

#### **NOW AVAILABLE**


Radio hobbyists interested in receiving and identifying radio stations in the HF/VHF/UHF radio spectrums now have a new whopping 1414 page CD-ROM publication to aid them.



**International Callsign Handbook** is a concise world directory of various types of radio station identifications covering the military,

government, maritime, aeronautical, and fixed radio stations on CD-ROM. Thousands of callsigns and other types of identifiers have been collected from our own personal log book, official sources and dedicated hobbyists who contributed their material.

World QSL Book - Radio hobbyists interested in receiving verifications from radio station now have a new CD-ROM publication to aid them in the art of QSLing. This 528-page eBook covers every aspect of collecting QSL cards and other acknowledgments from stations heard in the HF spectrum.



"I'm impressed. This is a comprehensive collection of worldwide radio identifiers likely (and even some less likely) to be heard on the air. Over the years the Van Horns have earned the well-deserved respect of the monitoring community. Accurately assembling a collection like this is a mammoth undertaking. Congratulations on a job well done."

Bob Grove - December 2008 What's New Column, Monitoring Times magazine

Both books may be ordered directly from Teak Publishing via email at teakpub@brmemc.net or via our two main dealers, Grove Enterprises, www.grove-ent.com, and Universal Radio, www.universal-radio.com.



From Teak Publishing either book is \$19.95 plus \$3.00 (US) and \$5.00 (Int'l) first class mail. Paypal, Cash, Check or Money Order accepted. NC residents add state sales tax. **Dealer inquiries/orders welcomed.** 

#### **MTXTRA SHORTWAVE BROADCAST RESOURCE GUIDE (I-Z)**

India, AIR/Aizawl......www.allindiaradio.org/ India, AIR/Bhopal......www.allindiaradio.org/ India, AIR/Chennai India, AIR/Chennai India, AIR/Chennai/FM Gold India, AIR/External Svc/Haj Season.....www.allindiaradio.org/ India, AIR/Gangkok...... India, AIR/Imphal ......www.allindiaradio.org/ India, AIR/Itanagar.....www.allindiaradio.org/ India, AIR/Jaipur ......www.allindiaradio.org/ India, AIR/Jeypore.....www.allindiaradio.org/ India, AIR/Kohima......www.allindiaradio.org/ India, AIR/Kolkata ......www.allindiaradio.org/ India, AIR/Kuresong......www.allindiaradio.org/ India, AIR/Lucknow......www.allindiaradio.org/ India, AIR/Mumbai......www.allindiaradio.org/ India, AIR/Natl Channel.....www.allindiaradio.org/ India, AIR/Port Blair.....www.allindiaradio.org/ India, AIR/Shillong......www.allindiaradio.org/ India, AIR/Srinagar India, AIR/Thiruvananthapuram India, AIR/Thiruvananthapuram India, AIR/Uttaranchal Prg India, AIR/Vivdh Bharati ......www.allindiaradio.org/ India, Athmeeya Yatra R/GFA .....www.ayasia.org India, TWR India......www.radio882.com Indonesia, RRI Makassar......www.rrimakassar.com/ Indonesia, VO Indonesia ......www.voi.co.id Iran, VO Íslamic Palestinian Revol......www.irib.ir Iran, VO Islamic Rep of Iran/Mashad Prg ......www.irib.ir Iran, VO Islamic Rep of Iran/VO Justice.....www.irib.ir Israel, Kol Israel ......www.intkolisrael.com Japan, R Nikkei/Pgm 2 .....www.radionikkei.jp Jordan, R Jordan......www.jrtv.jo/rj Kuwait, R Kuwait/Holy Qur'an Svc.....www.media.gov.kw/ Kyrgyzstan, Kyrgyz Radiosu.....www.ktr.kg Laos, LNR Natl Svc/Vientane ......www.lnr.org.la/ Mali, ORTM/R Mali......ml Mauritania, R Mauritanie.....www.mauritania.mr Moldova, R PMR/Pridnestrovye ......www.radiopmr.org Mongolia, Mongolian R/Pgm 2.....www.mnb.mn Mongolia, Voice of Mongolia......www.vom.mn/ Nepal, R Nepal......www.radionepal.org/ New Zealand, R New Zealand Intl ......www.rnzi.com Nigeria, VO Nigeria......www.voiceofnigeria.org North Korea, VO Korea ......www.vok.rep.kp Peru, R Altura ......www.radioalturatv.com Peru, R Ancash .....www.ancash.org Peru, R Bethel......www.bethelradio.fm/ Peru, R del Pacifico.....www.grupopacifico.org/radio.html Peru, R JPJ del Peru ......www.radiojpj.com Peru, R Logos.....www.ethnicradio.org Peru, R Quillabamba.....http://quillabambanoticias.org Peru, R Voz Cristiana......com www.radiovozcristianaperu.com

Philippines, FEBC Philippines......www.febc.ph Philippines, R Pilipinas Overseas Svc ......www.pbs.gov.ph/ Romania, R Romania Intl.....vww.rri.ro/ Russia, GTRK/Adygeya.....www.rri.ro/ Serbia, International R Serbia.....http://voiceofserbia.org Solomon Islands, SIBC ......b South Africa, CVC 1 Africa R.....www.1africa.tv South Africa, R Sonder Grense......www.rsg.co.za South Africa, RTE R Worldwide .....www.rte.ie/radio1/ South Korea, KBS World R Spain, R Exterior de Espana.....www.rtve.es/ Sri Lanka, AWR Asia......www.awr2.org/ Swaziland, TWR Africa ...... Switzerland, Stimme Des Trostes ......www.missionswerk-arche.ch Syria, R Damascus ...... Taiwan, AWR Asia ...... Taiwan, R Taiwan Intl..... Tunisia, RTV/R Tunisia......tn/ UK, BBC World Service......www.bbc.co.uk/worldservice/ UK, FEBA Radio......www.febaradio.net USA, AFN/AFRTS......http://myafn.dodmedia.osd.mil/ USA, BBG/R Free Asia......www.rfa.org/english/ USA, BBG/R Free Europe/R Liberty.....www.rferl.org/ USA, BBG/R Marti.....www.martinoticias.com USA, BBG/RFE/RL/R Farda.....www.radiofarda.com USA, BBG/RFE/RL/R Free Afghanistan.....www.azadiradio.org/ USA, BBG/VOA USA, BBG/VOA/Aap Ki Dunyaa......www.voanews.com/urdu/news USA, BBG/VOA/Afia Darfur R......www.afiadarfur.com USA, BBG/VOA/Deewa R ......www.voanews.com USA, WHRI Cypress Creek SC ......www.whr.org/ USA, WINB Red Lion PA.....www.winb.com USA, WRMI Miami FL......www.wrmi.net/ USA, WRNO New Orleans LA.....www.wrnoradio.com USA, WTWW Lebanon TN ......www.wtww.us/ USA, WWCR Nashville TN ......www.wwcr.com USA, WWRB Manchester TN......www.wwrb.org/ USA, WYFR/Family R Worldwide .....www.familyradio.com/ Uzbekistan, CVC/The Voice Asia ......www.christianvision.com/ Vatican City State, Vatican R ......www.vaticanradio.org/ Vietnam, VO Vietnam 1/Buon Ma Thuot......www.vov.org.vn Vietnam, VO Vietnam 1/Hanoi......www.vov.org.vn Vietnam, VO Vietnam 1/Son Tay ......www.vov.org.vn Vietnam, VO Vietnam 1/Xuan Mai ......www.vov.org.vn Vietnam, VO Vietnam 2/Xuan Mai ......www.vov.org.vn Vietnam, VO Vietnam 4/Buon Ma Thuot......www.vov.org.vn Vietnam, VO Vietnam 4/Xuan Mai .....www.vov.org.vn Yemen, Rep of Yemen R/R Sana'a .....www.adenradio.net Zambia, Christian Voice ...... Zambia, CVC Intl/1 Africa ......www.1africa.tv Zimbabwe, Zimbabwe BC.....www.zbc.co.zw

larryvanhorn@monitoringtimes.com Blog: http://mt-milcom.blogspot.com Twitter: MilcomMP

#### MONITORING MILITARY COMMUNICATIONS

# **Monitoring Foreign Military and Civilian Air Show Teams**

s I mentioned in this month's lead feature, air show monitoring is a lot of fun and a fascinating aspect of the Milcom monitoring hobby. Monitoring Department of Defense flight teams make up the bulk of what you are likely to hear at any U.S. air show. You should also keep in mind that the U.S. military doesn't have an exclusive when it comes to military demonstration teams. Several countries have teams and some of those teams have even performed here in the United States.

Below are some of the teams which perform at air shows worldwide and their known frequencies.

- Belgium: Swallows Belgian Air Force Display Team 130.725
- Brazil: Equadrilha da Funcça (The Smoke Squadron) Brazilian Air Force Air Demon-stration Squadron 127.050 130.450 130.550 130.650 132.250
- Canada: 15 Wing, Moose Jaw, CT-156 Havard II Trainers, Call sign: Viking #
- 275.800 Chile: Escuadrilla de Alta Acrobacia Halcones (Falcons High Aerobatics Squad) – Chilean Air Force 136.175
- Finland: Midnight Hawks Finnish AF Academy Demo Team 140.625
- France: Patrouille Acrobatique de France French Air Force Military Flight Team
- 121.850 123.600 138.450 141.825 (Main formation) 143.100 (Main formation) 143.850 242.650 (Solos) 242.850 (Solos) 243.850 (Team Transport) 263.350
  - 266.175
- Ireland: Silver Swallows Irish Air Corps
- 130.550 Italy: Frecce Tricolori – Italian Military Flight Team 123.475 140.600 263.250 (Displays) 307.800 362.625 387.525 (Displays) 440.450 (NBFM) (Ground Support Team/Commentator)
- Jordan: Le Royal Jordanian Falcons Sponsored by Royal Jordanian Airlines and Air Force 123.500 126.800 456.4625 (NBFM) Ground Crews
- Morocco: Marche Verte [Green March] Royal Moroccan Air Force 135.000 (Ground) 135.500 (Air/Air) 135.925 (Ground) 135.975
- Netherlands: Dutch Air Force F-16 142.475 281.800 (Air/Air)
- Netherlands: Grasshoppers Royal Air Force Helicopter Team 281.100
- Netherlands: Team Apache 128.450 130.000 135.925 138.325 138.450 Poland: Team Iskry – Polish Air Force Team 123.600
- Poland: Team Orlik Polish Air Force Team Frequency reports are requested
- Portugal: Asas de Portugal, Esquadra 103 (Wings of Portugal 103 Squadron) Flight Team (Note: This team was deactivated in 2010 before the start of the air show season.
- Future activity unknown.) Slovak Republic: Biele Albatrosy or White Albatroses Display Team - Slovakian Air Force
- Aerobatic Team (Frequency reports are requested) Spain: La Patrulla Aguila – Spanish Fixed Military Flight Team
- 130.300 130.500 241.950 (ex-252.500) 337.975
- Spain: La Patrulla Aspa Spanish Military Helicopter Flight Team Spain: PAPEA Military Team 250.240 350.240 310.800 119.000
- Spain: PAPEA Military Team
- Sweden: Team 60 Śwedish Air Force Aerobatic Team (requency reports are requested) Switzerland: Patrouille de Suisse – Swiss Military Flight Team
- 244.300 266.175 288.850 312.350 359.450 375.450 388.075
- Switzerland: Swiss PC-7 Display Team Swiss Air Force (Frequency reports are requested) Turkey: Turkish Stars Display Team – Turkish Air Force 141.475 142.325 225.750 235.250 243.450 264.400 279.600
- United Kingdom: Army Air Corps Historic Aircraft Flight (AHAF) 380.200 United Kingdom: Battle of Britain Memorial Flight (BBMF) 120.800 122.700 380.200 United Kingdom: Black Cats – Royal Navy Helicopter Display Team 280.475
- United Kingdom: Blue Eagles Royal Army Air Corps Helicopter Flight Team, Call sign: 44.650 (NBFM) 135.950 135.975 136.975 [VHF-1] 143.600 Blue Eagles 237.800 252.000 259.600 275.350 284.250 305.500 382.800 [UHF-1]
- United Kingdom: Falcons Royal Air Force Parachute Jump Team
- 255.1000 (Drop Zone Air/Ground) 256.9000 445.3375 (NBFM) 465.1000 (NBFM) United Kingdom: Red Arrows – Royal Air Force Flight Team, Call sign: Red # 120.800 242.000 242.050 (Primary) 242.200 243.450 253.450 370.600
- United Kingdom: Red Devils British Army Parachute Team
- 462.6250 (Ground Support) 462.925 [Ch 3 Ground Support] 464.250 [Ch 1 Drop Zone A/G] 464.550 [Ch 2 Drop Zone A/G]
- United Kingdom: Royal Navy Historic Flight (Frequency reports are requested) United Kingdom: The Great War Display Team (GWDT) (Frequency reports are requested)

#### Canadian Flight and Parachute **Demonstration Units**

The Royal Canadian Forces flight demonstration team, the 431 Air Demonstration Squadron Snowbirds, is based with the 15 Wing at RCAF Moose Jaw and are regulars on the U.S./Canada air show circuit.

The following frequencies have been recently reported for this popular aerial demonstration team: 123.150 (Solos) 123.325 (Air-to-Air Off Show Center) 227.600 242.600 [13] 243.400 245.500 245.750 272.100 (Primary) [11] 284.900 299.500 333.300 [14] 340.100 MHz. A strange VHF frequency in the navaids segment of the civilian aircraft band has been reportedly used by this team's solo aircraft in recent years -116.000 MHz.

Some additional Snowbird frequencies that have been reported and need further confirmation by field reports include: 227.650 236.800 239.900 240.500 245.000 245.700 266.300 316.500 321.700 378.500 MHz.

The Canadian Forces also has a CF-18 flight demonstration team. Several years ago Brian "Check your Six" Topolski in Connecticut passed along the frequencies below for this team.

128.975 129.025 130.075 245.500 263.500 263.700 264.600 (East Ops) 274.450 285.975 312.550 (Air/Air) 316.550 323.300 333.300 335.600 340.200 (West Ops) 341.700

The Canadians also have a parachute jump team – the Skyhawks. Frequencies that have been reported for them include 123.000 and 294.700 MHz.

#### Civilian Air/Parachute Demonstration Teams

At most air shows, the military flight demonstration units aren't the only aerial performers. Civilian organizations, companies, and individuals sponsor a host of aerobatics teams and parachutist teams. A wide variety of civilian aeronautical frequencies are used by these organizations. Load your scanner with the following frequencies and you should be able to catch most of the communications used by the civilian aero acts.

Aircraft (air carrier and private) 122.825 122.875	
Aircraft (air carrier and private)/Aviation support 122.775 123.300 123.500	
Aircraft (air carrier and private)/Fliaht test 123.125 123.150 123.175	5
123.200 123.225 123.275 123.325 123.350 123.375 123.400 123.425	5
123.450 123.475 123.525 123.550 123.575	
MULTICOM 122.850 122.900 122.925	
Private aircraft helicopter 123.025	
Private fixed wing aircraft air/air communications 122.750	
UNICOM 122.725 122.800	)
122.950 122.975 123.000 123.050 123.075	

Some specific frequencies recently reported to us for select foreign and U.S. civilian demonstration teams are listed below.

#### Civilian Flight Demonstration Teams and Air Show Companies

Aeroshell Aerobatics Team (AT-6 Texans) Aerostars CJ-6/YAK-52 Flight Formation Team (UK)	122.775 123.150
· · · · · · · · · · · · · · · · · · ·	118.700 122.475 122.775
	122.950 123.150 123.350
	124.450 129.925
Breitling Jet Team (France)	118.325 127.350 129.050
<b>G 1 1</b>	130.200
Breitling Wingwalkers (ex-Team Guinot) – AeroSupe	rBatics Ltd (UK) Call sign:
Wingwalk	118.000
Civilian Air Show Discrete Common	123.150
Dave Schultz Air Shows	118.700 (Ground Ops) 132.950
	(Operations) 135.650 (Airboss)
	238.150 (Airboss) 350.300
Falcon Flight Formation Flying Team	123.150
Flight for Diabetes (Michael Hunter)	123.425
Firebirds X-Treme Team	122.125

Firecat (Rich Perkins) Flying Colors Hang Glider Aerobatic (Dan Buchanan) Geico Extra 300 (Tim Weber) Geico Skytypers Team	123.150 123.300 123.450 123.150
	(Formation) 122.775 122.925 123.150 123.425 123.450 (Solos)
Hamster Biplane (Ed Hamill) Heavy Metal Jet Aerobatics Team	122.475
Herb and Ditto (T-28 Aircraft) (Herb Baker) Iron Eagles Aerobatic Team	
John Klatt Air Shows	
Julie Clark's (T-34) American Aerobatics	
Lima Lima Flight Team	123 575
Manfred Radius Glider Aerobatics Team	
Matt Chapman/Michel Mancuso Aerobatics	136.975
Oreck Vacuum Cleaners Aerobatic Demo (Frank Ryder). Otto the Helicopter	122.825 123.425 123.450
Patty Wagstaff Air Shows Inc	122 750 123 475
Red Bull Air Force	123.450
Red Eagles Aerobatic Team	122 125 122 925 123 150
Ritchie's Pyro Robosaurus – World's First CAR-NIVOROUS Monster Sp	123.425 123.475
Ritchie's Pyro	467.6375 (NBFM 233.6 Hz PL)
Robosaurus – World's First CAR-NIVOROUS Monster Sp	
SIAI Marchetti SF260 (Debbie Gary)	402.7123 (INDEM DC3404) 123 150
Showcopters	123.150
Super Decathlon (Greg Koontz)	123.150
Swift Magic Aerobatic Team	122.775 122.925
Team Oracle (Sean Tucker)	
T D	123.450 123.475 133.000
Team Red Texas T-Cart Aerobatic Aircraft (Randy Henderson)	123.350
The Blades Aerobatic Display Team (LIK)	121 175 136 175
The Blades Aerobatic Display Team (UK) The Horseman P-51 Aerobatic Team	122.475 122.925 136.675
The Patriots (L39) Jet Team	127.300
The Red Star Formation	
The Tumbling Bear (Rob Harrison)	
Tora Tora Tora Warbirds Team (Commemorative Air For	
122.850 122.875 123.150 123.425 123.450 469. Tuskegee Flight Motor Gliders	
Vans RV Aerobatics (Team RV)	
Vintage Thunderbird (T-33) Aerobatics (Fowler Cary)	
Yakovlevs Team (UK)	

#### **\* GMRS Frequencies**

Several years ago I received several reports that the Golden Knights were using GMRS (General Mobile Radio Service) frequencies 462.6250, 467.5625 and 467.6125 MHz NBFM. In addition to hearing air show demo crews, monitors have found vendors, exhibitors, air show companies, and military ground units using GMRS frequencies. You should make these frequencies part of your scanner load-out prior to the air show. The frequency pair of 462.675/467.675 MHz NBFM are allocated as a national emergency frequency pair for the GMRS service.

A	В	С
462.550	467.550	462.5625
462.575	467.575	462.5875
462.600	467.600	462.6125
462.625	467.625	462.6375
462.650	467.650	462.6625
462.675	467.675	462.6875
462.700	467.700	462.7125
462.725	467.725	

Legend:

A Base station, mobile relay, fixed station, or mobile station

B Mobile station, control station, fixed station operating in duplex mode.

C Interstitial frequencies, base and portable simplex

#### Family Radio Service and Intra-Squad Radio Frequencies

Ground pyrotechnics personnel from the Tora Tora Tora and Warbirds flight demonstration teams have been monitored at air shows using FRS or Family Radio Service handhelds for communications during shows. In fact, quite a few people and organizations use FRS at air shows. So load up FRS frequencies below (NBFM mode) in your scanner or better yet, carry a FRS radio to the show. If you are lucky, one of these FRS frequencies might help you make a new milcom monitoring friend or give you a



chance to meet one of those high tech radio enthusiasts dragging around one of those fancy radio wagons at the show.

462.5625 [Ch 1]	462.5875 [Ch 2]	462.6125 [Ch 3]	462.6375 [Ch 4]
		462.7125 [Ch 7]	
		467.6375 [Ch 11]	467.6625 [Ch 12]
467.6875 [Ch 13]	467.7125 [Ch 14]		

The government version of the Family Radio Service is known as the Inter-Squad Radio or ISR. There have been numerous reports over the last few years of military units, including the Civil Air Patrol (CAP), using ISR frequencies at air shows. I highly recommend programming these frequencies (NBFM mode) into your scanner and also making them a permanent part of your regular monitoring frequency load out.

In the last year I have confirmed that there are now only 12 ISR frequencies, instead of the 14 that were originally allocated by DoD several years ago. So ISR channels 13/14 (399.925/399.975 MHz) can be removed from your scanner load out.

396.875 [Ch 1] 397.125 [Ch 2] 397.175 [Ch 3] 397.375 [Ch 4] 397.425 [Ch 5] 397.475 [Ch 6] 397.550 [Ch 7] 397.950 [Ch 8] 398.050 [Ch 9] 399.425 [Ch 10] 399.475 [Ch 11] 399.725 [Ch 12]

#### **& U.S. Civil Air Patrol Frequencies**

Finally, you should also program U.S. Air Force Civil Air Patrol frequencies in your scanner. We have received field reports of CAP frequencies (repeater and simplex) being used for ground support at several air shows. Below is the latest listings of nationwide CAP VHF frequencies.

Repeater out/in	PL Tone	Usage [Channel]
141.5750 Simplex	127.3 Hz	Command control 1 [CC1]
141.0000 Simplex	131.8 Hz	Command control 2 [CC2]
149.2750 Simplex	141.3 Hz	Air/Air [Air 1]
150.5625 Simplex	151.4 Hz	Air/Air [Air 2]
150.2250 Simplex	162.2 Hz	Back up guard channel [Guard 1]
139.8750 Simplex	173.8 Hz	Tactical use (Miscellaneous use) [TAC 1]
148.1250 Simplex	100.0 Hz	Primary talk-around [PA TA]
148.1500 Simplex	100.0 Hz	Secondary talk-around [PB TA]
148.1375/143.6250	203.5 Hz	Airborne/Tactical repeater
148.1375/143.6250	192.8 Hz	Airborne/Tactical repeater
148.1375/143.6250	131.8 Hz	Airborne/Tactical repeater
148.1375/143.6250	162.2 Hz	Airborne/Tactical repeater
148.1250/143.5500	Various PLs	National repeater pair
148.1500/143.7000	Various PLs	National repeater pair

There are more frequency designators built around the nationwide repeater pairs mentioned above. That list of nationwide repeater pairs and private line (PL) tones were published in this column in the May 2010 issue *of Monitoring Times*.

#### **\* Finally** . . .

This year I'm dedicating our entire air show guide to one of the finest milcom monitors I have ever known that we lost in 2012 - Don Edwards. Don was a dedicated milcom monitor and air show enthusiast. He filled my email inbox over the years with great field reports on various air show events he attended. I was proud to call Don my friend. I will miss his reports and I really miss him. Rest in peace my friend. Until next time, 73 and good hunting.

## **Can You Hear Me Now?** More Federal Interoperability Troubles

he public safety communications world has been obsessing over the concept of "interoperability" for many years now. Although the concept goes back much further, it seemed to make it to the forefront of discussions after the terror attacks in New York City and Washington, D.C. in 2001. In the aftermath of these disasters, the concept of various agencies being able to effectively communicate via radio with each other has been at the core of the interoperability discussion.

GOVERNMENT COMMUNICATIONS

However, the goal of seamless communications between local, state and federal agencies continues to elude most areas of the country. While some suggest that the problem is money, hardware or available radio spectrum, there continues to be evidence that simply training personnel to utilize the communications resources that are already in place may be the key to achieving their goal.

Over recent years, *Monitoring Times* has presented several articles concerning public safety communications and the issues of interoperability. A terrific presentation by our own Larry Van Horn in the February 2006 issue of *Monitoring Times* showed there is no shortage of available radio frequencies for various agencies to use for communications between themselves and other agencies. In fact, most of these frequencies are probably already in the radios these



agencies use every day, but are rarely used and field personnel don't know they are there.

While the radio is an important tool to the law enforcement officer, the truth is that many of them know less about their radios and their radio systems than some radio monitoring hobbyists. Many police officers, fire personnel and federal agents alike know how to turn the radio on and select channels, but really don't know what goes on behind that sound coming out of the radio speaker. I have personally monitored surveillance operations that were carried out over a repeater channel, but then, as the agents moved further away from the repeater service area, were unable to all select a common simplex channel to continue with their communications.

In late 2012, there were several news stories concerning a report issued by the Department of Homeland Security (DHS) Office of the Inspector General (OIG) that stated there were problems with the ability of DHS personnel to communicate using their issued radio equipment. The OIG report explained that personnel of the various component agencies of DHS were unable to properly find and use the common radio channels that had been provided in their radios. You can find a copy of the OIG report here:

#### http://www.oig.dhs.gov/assets/Mgmt/2013/ OIG\_13-06\_Nov12.pdf

The news reporting generated much debate on the Internet. Many on-line pontificators took the opportunity to slam not only the DHS, but also federal agencies in general for their wasteful spending on these new-fangled, encrypted, digital radio systems that we can't listen to any more, as well as incompetence by the federal agency employees. But in reality, this report did accurately show that in most cases, training and communications management, not the radio hardware could be the key to reliable interagency communications.

In the preparation of this report, the OIG audited the communications capabilities of some of the DHS component agencies, including Customs and Border Protection, Transportation Security Administration, Coast Guard, Immigration and Customs Enforcement, Secret Service, Federal Protective Service, Federal Emergency Management Agency and the Federal Law Enforcement Training Center.

In this auditing process, they looked at agency radio programming and radio users abilities to find and communicate on specific DHS "common" channels meant for interagency use. In most cases, the radios they examined had the incorrect name or frequency information programmed, preventing the users from finding or using this channel. In other cases the radio users were unaware of these common channels or how to find them in their radios.

One attempt was made to standardize these various frequencies and channel names and the

result is the DHS National Interoperability Field Operations Guide, or NIFOG. This guide is a must-have resource for anyone using a radio or even a scanner to monitor public safety communications. This publication is available in printed form or as a downloadable PDF file. You can download your own copy of the NIFOG here: http://www.safecomprogram.gov/nifog/ Default.aspx

But the OIG report mentioned that the DHS themselves were not consistently utilizing the information contained in the NIFOG in their own radio equipment. The OIG reported that DHS personnel were unable to correctly select the radio channels designated as "DHS Common" and "Federal Common" from the many radio channels available. But which DHS common where they referring to? Unfortunately, there have been several changes to the "common" channels used by several federal agencies over the years, so I can understand some of the confusion suffered by radio users out there.

When the Department of Homeland Security was formed back in late 2002, it took components of existing agencies and combined them under one title. These agencies sometimes brought some of their existing radio frequencies with them, some moved to new frequencies altogether. Prior to DHS, the U.S. Customs Patrol was part of the Department of the Treasury, and often utilized the frequency of 166.4625 MHz, which was then known as "Treasury Common." The name indicated that this was a common frequency amongst all agencies under the Treasury Department. Once Customs became part of Customs & Border Protection under DHS, they continued utilizing this channel, and the name simply changed to "DHS Common."

However, the frequency was still utilized by not only Treasury agencies, but began to show up in Justice Department radios as well. Finally the frequency started to be identified as "Federal Common," since so different many agencies had access to the channel. But, since apparently many federal agencies are very protective of their turf, it was decided that each component agency within DHS also needed their own "common" channel. So now, we have a Federal Common, DHS Common, and ICE Common channels. (I am fairly certain that there is a CBP Common somewhere, but I haven't yet identified it.)

The DHS Common frequency now is 165.8375 MHz. The Federal Common frequency is now 166.4625 MHz. Both of these channels are available in all DHS radios in both analog and P-25 digital mode. In addition to these common channels, there is a known ICE Common frequency of 168.3500 MHz. Sharpeyed readers will notice that this frequency is one of several "common" federal VHF frequencies that are available to any federal agency. And, 170.0000 MHz has been referred to as Secret Service Common in some material I have seen. Over the years there have been some other frequencies that have been referred to in hobbyist circles as "DHS Common," but I have not yet confirmed these from any official sources. Here are a few to put in your scanners and see if anything pops up:

166.5875, 168.5875, 170.7875, 408.2875, 412.4375, 417.3875

One can conclude that no matter how many channels, frequencies or talk groups an agency has available for its use, they won't do anyone much good if not everyone is trained to utilize the channels that they have.

#### FLETC, The Federal Law Enforcement Training Center

Speaking of federal agents and training, it is time to take a closer look at the Federal Law Enforcement Training Center in Brunswick, Georgia. The FLETC was specifically identified in the OIG report mentioned earlier in this column.

The Federal Law Enforcement Training Center began life in its current location in September of 1975. The FLETC operates as an interagency law enforcement training organization for nearly 90 different federal agencies. The FLETC also provides training for state, local, campus, tribal, and international law enforcement agencies as well. It started out as part of the U.S. Treasury Department, but was transferred to the DHS family of agencies in Mach of 2003. You can read more about FLETC and its history here:

#### http://www.fletc.gov

#### http://en.wikipedia.org/wiki/Federal\_Law\_ Enforcement\_Training\_Center

The FLETC operates a multi-site, P-25 VHF trunked radio system to cover their facilities in southeast Georgia. Site 102 appears to cover the property overall, and Site 103 appears to be providing additional coverage in the campus buildings, but appears to be a low-power or perhaps using leaky coax inside the buildings. Outside the campus area, Site 103 is barely readable. Interestingly, no one has reported hearing Site 101 of this system yet. There is some speculation that Site 101 might exist at some other FLETC operating facility, but so far it has eluded listeners. Here is the trunked system information as we have it now:

Federal Law Enforcement Training Center, Bruns-

wick, Georgia System Type – APCO P25

System ID – 4C1

WACN - BE000

- Site 102 162.7500, 163.0125, 164.1875, 164.5375, 164.9375
- Site 103 162.6500, 162.9125, 164.7375, 166.0625, 166.7375

Listeners report several dozen active talk groups on this system, with a majority of them being (obviously) training. Only one talk group is reportedly used by facility security.

#### Tennessee Valley Authority Trunked System

In late 2012, some folks near Nashville, Tennessee reported hearing some P-25 trunking control channels in the federal UHF land mobile band and wondered what was up. A lot of speculation about federal prisons, VA Medical Centers and others proved to be dead ends, but finally someone came up with some hard-core data that helped solve the mystery. These UHF channels are part of a new wide-area, digital trunked radio system being built for the Tennessee Valley Authority.

The Tennessee Valley Authority (TVA) is a federally owned, but independent corporation that provides flood control, navigation and power generation for the area around the Tennessee Valley. It began in the 1930s as a response to the Great Depression, but its creation and continued operation has been controversial.

The TVA radio system currently uses a number of VHF conventional channels for operations, maintenance and security. The TVA also is one of a few federal agencies that continue to utilize VHF low-band frequencies for power maintenance operations. TVA frequency allocations are included to the right.

The new P-25 digital trunked system site heard in the Nashville, Tennessee reveals the following information:

Tennessee Valley Authority Trunked Radio System System Type – APCO P25 System ID – 372 WACN – 00001

Site 005 - 406.9125, 407.3125, 408.1125, 410.5125, 410.9125

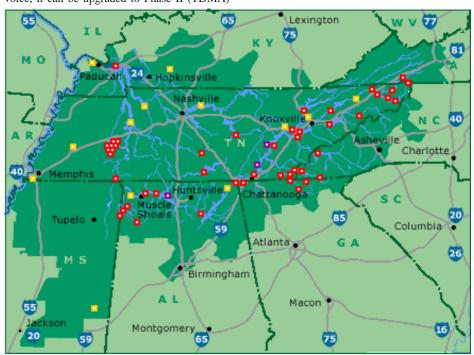
Additional information indicates that this system is being designed and built by the Harris Corporation and, although the system appears to be currently using APCO P-25 Phase I digital voice, it can be upgraded to Phase II (TDMA)



mode, which is not monitorable on most digital scanners.

That is all for this installment of the Fed Files. The  $57^{\text{th}}$  Presidential Inauguration and Super Bowl XLVII are ramping up as this column is being written. I will be back with more federal monitoring information from both events in the May column, so check back then!

40.3100	164.5750	169.4000
40.3700	164.7250	169.6250
40.4300	164.7500	169.6750
40.4900	166.2250	169.7250
40.5300	166.2500	170.0250
40.5700	166.2750	170.0500
40.6100	166.3250	170.0750
40.6500	166.3750	170,1500
40.6900	166.6375	171.3875
40.7300	166.8250	171.6500
40.7700	166.8750	171,7000
40.8300	167.0250	171.7500
40.8700	167.0750	172.0250
40.07 00	167,1000	172.4250
162.0250	167.1250	172.4500
163.0500	167.1500	172.4750
163.1250	167.1750	172.5750
163.1500	168.2250	172.6250
163.1750	168.2750	172.6500
	168.3250	172.7500
163.3750		
164.2500	168.4750	173.0500
164.4750	168.5750	173.7625



## **Events Large and Small**

hile I generally dislike events with large crowds–something that goes back to my early days of general news coverage when I frequently had no choice in attending such events (and dealing with their hassles, like traffic congestion)–I do make an exception for most railroad events.

Aside from the fact that I obviously like railroads and their equipment, there are two other main factors at work here: being able to touch base with railroad employees and officials, and seeing the face that railroads offer to the general public.

Having produced many dozens of railroad news stories and features, I've managed to build a list of railroad contacts, most of whom will get back to me when I need a quick answer. However, I hate to bother these officials when I don't need an immediate response to a specific question.

So, when I encounter these officials at events their railroad is sponsoring or participating in, I always look forward to a quick informal chat that can provide useful background information for the future. Of course, you don't have to be a journalist to get an opportunity for such chats at these events.

And, often it's not just the top officials who can be helpful. At the media preview day for the huge Norfolk Southern (NS) heritage locomotive event at the North Carolina Transportation Museum in mid 2012 (that made national headlines even outside the railroad press), I had an interesting discussion with an NS locomotive engineer about electro-pneumatic (EP) brakes.

#### \* EP brakes

If you have followed railroads for a while, you know that trains use air brakes, with an air line (also called the trainline) running the length of the train. For long trains, a change in brake line pressure initiated on the locomotive at the front of the train can take a while to get to the back of the train. And, that can be a problem with different parts of the train braking (or not) at different



The event also provided an opportunity to get a close-up look at the new locomotives. Here, the rear of one of these new units has the EP (electro-pneumatic) braking equipment mounted just to the right of the coupler. rates

Yes, emergency brake applications can be initiated at the back of the train, via the brake line telemetry box (called an EOT or FRED), but that still results in uneven braking and works only for emergencies. Remote-controlled slave locomotives spaced throughout a train can also distribute the brake application. But, not all trains have additional locomotives back in the train.

EP brakes are the solution to this problem. When a train is equipped for EP braking (all cars have to have EP equipment and the locomotives also have to be equipped for EP control)braking is uniform throughout the train. EP controls are issued via an extra cable that runs from the locomotives through all the cars in an EP train. With EP braking, the brakes on the individual cars still get their force for application from air pressure in the brake line (which is stored in individual reservoirs on each car) but the control of the application is done electrically. And, it's simultaneous throughout the train, as the electrical control signals are, for all practical purposes, instantaneous.

EP-equipped cars can still be moved in conventional trains, if needed, though in that case the EP equipment is cut out and not func-



But, the event also provided an opportunity to photograph a rare North Carolina light engine move, as the "City of Durham" and a sister engine returned to the state maintenance base in Raleigh after the ceremonies.

tional.

Overall, EP braking provides much better train handling, and, with crew-initiated emergency braking, a much shorter stopping distance, because all cars begin braking immediately, which is also true in a normal brake application.

#### Runaway trains

EP has another big advantage. Locomotive engineers have a limited amount of air pressure on the train and, if they don't handle it correctly they can have a runaway train. Yes, really.

With the standard air brakes, a reduction in the brake line air pressure causes air to be sent from the reservoirs on the cars to the brake cylinders. Repeated reductions in brake line pressure eventually use up all the air in the reservoirs.

These can be recharged, but remember, an increase in the trainline air pressure releases the brakes. So trains that have used up too much air have to stop at some point to replenish the air supply. In that case, once the train is stopped, hopefully at a level location, it can be held in place with the independent brakes on the engines while the air in the rest of the train is



The display of the parade of Norfolk Southern locomotives in special heritage paint schemes got most of the attention at the three-day special event at the N.C. transportation museum at Spencer, North Carolina last year



replenished.

You can hear this when a stopped train revs up its engines to get the compressors to run faster. With EP brakes, the engineer can replenish the air in the train while applying brakes electrically at the same time.

The EP system is redundant on top of the normal air brakes, and any failure in the EP equipment still allows the brakes to be applied via a reduction in the trainline. Any sudden reduction in pressure, such as would be caused if the train breaks apart, would still initiate an emergency brake application.

As noted above, EP can only be used if the entire train is equipped for this system. EP braking has been used on some passenger trains for a number of years. Of course, passenger trains are much shorter and it's much easier to have it consist of entirely EP-equipped cars.


EP is now finding its way into freight service, such as on coal trains. Unit coal trains typically consist of cars of the same type, often ordered and built at the same time. Though many unit coal trains consist of cars owned by an electric utility, it's also easy for the railroads to work with the utilities to have them supply EP-equipped cars, particularly once they are convinced that the EP equipment will result in better handling of their freight.

Look for EP to also make inroads in intermodal service, particularly when a railroad operates an entire intermodal train for a single customer. Many intermodal trains also use pool equipment from a company called TTX, which in turn is owned jointly by the major freight railroads. So, TTX is likely to add EP-equipped cars to its fleet.

#### Smaller Events

Another, much smaller event in my hometown back in 2011 also provided an opportunity for photos and to talk to railroad and state officials. North Carolina owns a growing fleet of passenger locomotives for its in-state services (operated by Amtrak under contract, as part of Amtrak's total network). All of the locomotives carry the name of a major North Carolina city, with the locomotive number reflecting the incorporation date of that city.

When it came time for the formal dedication of the "City of Durham" locomotive in my hometown of Durham, I set aside time for the event. The locomotive and a sister engine ran light from the state's railroad maintenance base in Raleigh to the dedication ceremony at the



At a much smaller event back in 2011 for the official dedication of one of North Carolina's new passenger locomotives, no. 1869, "City of Durham," Congressman David Price was among the speakers. The event was at the Durham, my hometown, passenger station. The number 1869 is the date of incorporation for Durham; other North Carolina passenger locomotives are also named after major cities in the state, with the numbers reflecting the incorporation date of those cities. Durham passenger station.

When the events were over, I was able to photograph a rare light engine move of the two state engines, which would normally only operate on the points of passenger trains.

And, yes, I do keep my scanner on at these events to help keep aware of what's moving and what moves are planned. It does get turned down (or I switch to an earphone) during the formal programs.





Universal Radio 6830 Americana Pkwy. Reynoldsburg, OH 43068 ♦ Orders: 800 431-3939 ♦ Info: 614 866-4267 www.universal-radio.com

# ELOW 500 kHz

DXING THE BASEMENT BAND

# **Aviation NDBs**

istorically, the main focus of longwave DXing has been in chasing aviation beacons. NDBs (non-directional beacons) first became operational in the 1920s to help guide pilots to their destinations and to determine their own positions in the air. While declining in number today, the 190 to 535 kHz band remains well populated with beacons, and they are still a popular DXing target. Why? For starters, they transmit a continuous ID in slow Morse code (CW) that can be used to determine a beacon's location (see online resources later in this article). Also, most use antenna systems that are essentially omni-directional and these stations operate 24 hours a day.

While power outputs are typically low (less than 50 watts), beacons are often heard hundreds of miles away. In the case of high-powered beacons, the range could be several thousand miles! If there ever was a class of stations meant for DXing, it would have to be beacons.

This month we'll cover some essential facts for radio beacons. If you've never tried this facet of radio monitoring, I hope you'll take a spin in radio's "basement band" to see what you've been missing. The right antenna can make all the difference, with LF loops and active antennas being the prime choice in most urban/suburban environments. Wire antennas can work well if noise is not an issue in your area.

#### Facts for Non-Directional Beacons

- Frequencies of Operation: 190-535 kHz, excep 285-325 kHz, which is populated by DGPS stations.
- Frequency Increments: Most commonly on "whole" frequencies such as 260, 344, and 400 kHz; check for beacons every 1 kHz.
- Transmission Modes: Morse code, most commonly with a constant carrier and sideband keying; a few are keyed carrier A1 emission (mostly found outside North America). A few beacons carry recorded weather or aviation information.
- Antenna Types: Omni-Directional; typically 60 foot vertical top hat type, or flat top "T" wire
- Power Levels: Many operate at 25-50 Watts, some higher, especially in remote areas of Canada.
- ID Format: Typically 2-3 Morse code characters (may include a number), cycling several times per minute.
- ID Pitch: Typically 1020 Hz in U.S., 400 Hz in Canada, but exceptions exist where the opposite is true.
- Transmission Range: Typically intended for use up to a hundred miles or so, but often heard by DXers at ten times that range, especially at night. Loggings in excess of 4,000 miles have been reported.
- Transmission Anomalies: Keying errors are possible, including negative keying (dash where there should be a



Typical NDB, MDE/379 kHz in Cincinnati, Ohio, this site uses one of the newer "tophat" style antennas. (File Photo)

dot, and vice-versa), constant tone, no ID, or mixed-up characters. These instances are rare, but a few reports are received per year.

Online ID Resources: www.classaxe.com/dx/ndb/rna, www.airnav.com/navaids, http://worldaerodata.com

Online Airport Data: www.airport-data.com

Online NDB Info (general): http://en.wikipedia. org/wiki/Non-directional\_beacon

#### Mailbag

Herb Raemsch WA3HGT (Pennsylvania) writes: "I wanted to drop a line or two to let you know I enjoy your many articles. I have been a ham since the early 1960s and must admit I never took any interest in anything below the AM broadcast band and now must admit that is a shame on me. Actually, my interest came about with my getting a subscription to *Monitoring Times* a couple of years ago.

"I am able to tune to some degree below 500 kHz with my two ham transceivers. What I would like to know is whether or not any company still makes LF converters. I have built several kits and scratch projects in my time so building does not scare me but I have limited use of my hands now. I would appreciate any info and will be looking forward to your next issue."

Hello Herb, I'm thrilled that you've discovered the fun of longwave. Welcome aboard! Nowhere else in the radio spectrum will you find so much variety in just 500 kHz of spectrum. You inquired about LF converters that are still being offered today. LF Engineering Co. (www.lfengineering.com) still makes its L-111-C - PCB LF Converter, which you can mount inside an enclosure of your choice. It is a well-regarded unit. This might be a good choice if you still want some part in the construction process, but don't want to deal with small PC board components. You can also buy the converter enclosed and combined with an active antenna (see L-111 - LF/VLF Converter/ Antenna System). K1EL Ham Radio Kits also advertises a new version of the classic Palomar Engineers VLF converter. You can find full information at http://k1el.tripod.com/VLF. html. Thanks again for writing, and we hope to hear from as your loggings grow.

Jim Pedersen writes: "Several days ago I ordered a plastic coated 28 inch ferrite bar from Stormwize.com. This Ferrite material has a Mu rating of 2000 and should be usable from 0 Hz to 500 kHz. It looks like it's time to wind some antenna coils! I have read most everything on the Stormwize web site, which has great information and ideas. Also, the site 'Radio Waves below 22 kHz' (http://www.vlf. it) has many excellent articles. Do you have a favorite site for ferrite antennas, and does anyone have a formula to estimate the antenna aperture of a ferrite antenna compared to, say a 1 square yard loop antenna?"

Hello Jim, and thanks for the update on your work with ferrite antenna coils. I have not personally built any ferrite antennas, but in addition to Stormwize site, another place I suggest checking is Amidon Corporation (http://www.amidoncorp.com). They are a long time supplier of ferrite materials and their website has some useful reference material. The undisputed "king" of ferrite technical info was Jerry Sevick W2FMI (SK), and you can do a search on his name for his many articles and books. As for pre-built ferrite antennas, you might check out the offerings from Palomar Engineers. It's unclear whether they still actively make these antennas, but I do see them at online auctions from time to time, along with raw ferrite materials. Good luck with your experiments; Ferrite is a good way to go if you are looking for a compact antenna with the benefits of directionality.

Jim also wrote to report an interesting finding when using a Frequency Selective Voltmeter as an LF receiver. He connected the receiver to several metal objects such as a garage door, metal storage locker, refrigerator etc., and noted that the best reception came from connecting the input of the receiver to a 2 x 3 foot plate lying on the cement floor of his garage. The signal-to -noise ratio was much better than the 25 foot length of wire that runs along his fence. When tuning to 344 kHz for a beacon in Fresno, he had the strongest signal on the 25 foot wire, but it was noisy, so he could not hear the Morse code ID. Using the metal plate on the floor dropped the signal level by 5 dB, but the ID was fully readable. Lifting the plate off the floor several inches caused the signal to drop 15 dB or more, and he got a similar reduction by connecting the antenna lead to ground. All of this has raised several questions that Jim asks for input on:

- 1) Is this a variation on the buried long wire?
- 2) Am I receiving the ground wave?
- 3) Am I capacitive-coupling into/onto the Earth?

This is a very interesting finding, indeed, Jim. I believe you are seeing the effects of ground coupling. Wire antennas for LF receive typically act as "noise collectors" in urban/ suburban environments where man-made noise prevails. Even natural static (QRN) can play havoc with wire antennas. They may deliver a strong signal, but the noise is also strong, and the desired content may be lost in the mix, as you saw with 344/FCH in Fresno.

With a small aperture antenna, particularly one tuned for LF, the signal-to-noise ratio is going to be much higher. In your case, with the plate on the floor, I believe you are capacitively coupling to the ground, but there must also be a resistive component if the metal is sitting on a concrete floor, and it appears to me that you have struck a combination of "R" and "C" coupling that is agreeable to your receiver. It would be interesting to try a pre-amp in line to see if you could make up for the signal loss that is occurring. If so, you might have a very effective (and quiet) antenna.

Today, there are extremely small antennas used for WWVB (60 kHz) reception, some of these can even fit inside a wrist watch. While no one is suggesting this type of antenna for general DXing use, it points out just how effective a compact, tuned antenna can be.

Our loggings this month are from new contributor Marc Tarplee N4UFP (SC). Marc uses an Elecraft K3 transceiver for longwave reception, along with a homebrew upconverter and preselector. His antenna is a 460-foot inverted L resonant at 530 kHz. Many thanks for the loggings, Marc, and welcome aboard to *Below 500 kHz*!

#### Selected Loggings from SC

<u>kHz</u>	ID	<u>ST/PR</u>	City
221	BJT	GA	Athens
224	BH	AL	Birmingham
227	CPC	NC	Whiteville
230	BES	SC	Bennettsville
233	HEM	TN	Sparta
236	VJ	VA	Abingdon
239	GIW	SC	Greenwood
239	HKF	ОН	Middletown
242	MMI	TN	Athens
245	JYL	GA	Sylvania
257	CEU	SC	Clemson
257	SQT	FL	Melbourne
326	ZEF	NC	Elkin
329	rvn	TN	Rogersville
329	YHN	ON	Algoma
332	FIS	FL	Key west
332	ΗK	NC	Hickory
335	YLD	ON	Coniston

344 350 365 379 394 415 426 510 512	JA BEP DYB BRA DTE FDW FTP HMY OS	FL GA SC NC TN SC AL OH	Jacksonville Perry Summerville Asheville Dayton Fairfield Fort Payne Muldrow Columbus
516	YWA	ON	Petawawa

#### \* SAQ 17.2 kHz

The annual Christmas Eve broadcast of historic station SAQ 17.2 kHz (Grimeton, Sweden) was heard by many people, perhaps the most ever reported. While most listeners were in Europe, several reports came in from other regions, including the U.S. By the way, are you wondering how to pronounce "Grimeton?" I was, until I attended a radio conference some time ago, where a native Swedish speaker presented a program covering SAQ. I learned there that the proper pronunciation sounds similar to "Grimm-eh-ton." SAQ's holiday message this timewas as follows:

CQ CQ CQ DE SAQ SAQ AQ — THIS IS GRIMETON RADIO/SAQ IN A TRANSMIS-SION USING THE ALEXANDERSON 200 KW ALTERNATOR ON 17.2 KHZ — WE WISH YOU ALL A MERRY CHRISTMAS AND A HAPPY NEW YEAR — SIGNED: THE WORLD HERITAGE AT GRIMETON AND THE ALEXANDER-GRIMETON VETERAN RA-DIOS VAENNER ASSOCIATION + — FOR QSL INFO PLEASE READ OUR WEBSITE : WWW.ALEXANDER.N.SE — DE SAQ SAQ SAQ @

Be sure to check our next month's issue, where a copy of Ken Cornell's Low and Medium Frequency Radio Scrapbook will be given away to a lucky reader! We'll be looking for brief write-ups on how you got started in longwave, and what makes this part of the spectrum special to you. Everyone submitting an essay will be entered in the drawing for the book. A second drawing will be made for a copy of my VLF Radio! Sounds of Longwave CD. That's it for this month. Please stay in touch with what you are doing in the radio hobby, and keep those loggings and photos coming. I'd especially like to see some shack photos, along with the operators in the picture. We'll run them here as space allows.



SAQ, Grimeton, Sweden (17.2 kHz) uses a 1920s General Electric RF alternator to send its powerful CW signals (Source: Wikipedia; Author, Gunther Tschuch)



#### MONITORING TIMES EXPRESS

**Every Month for One** Full Year you'll get **MTXpress:** Full Color, Interactive links, delivered to your iPad, laptop, desktop or smartphone. Now, tune in to the whole spectrum from longwave to super UHF. Learn about the frequencies, the rigs, and the antennas that make it all happen from the writers who know their stuff. Not sure? Go to www.monitoringtimes.com to download a free sample or call 800-438-8155.



# ADIO RESTORATIONS

**BRINGING OLD RADIOS BACK TO LIFE** 

# The S-38D Alignment Hits a Snag

n last Month's column we introduced the latest restoration project: a Hallicrafters S-38D "starter" type communications receiver. Introduced about 1954, this was the next-to-last model to be released in the popular S-38 line and was preceded by the S-38 and S-38 A through C. In the S-38D, Hallicrafters abandoned the classic Raymond Loewy cabinet design, with its half-moon main tuning and bandspread dials, in favor of a design having a single rectangular dial incorporationg slide rule style scales for its four bands and bandspread control.

In most other respects, however, the S-38D is almost identical electrically to the previous S-38 models. It's an AC-DC set utilizing the familiar "All American Five" tube complement, with the exception of substituting a 12SG7 IF amplifier for the usual 12SK7. Like the previous S-38s, it covers the frequency range 540-32,000 kHz in four bands. The final S-38 model, the "E," introduced about 1956, was a little more of a departure from its predecessors. It was still a 5-tube AC-DC radio, but the tubes were now miniatures instead of the octals used in all earlier models. In addition, the size of the dial window was expanded and the length of the dial scales was increased, giving the set a fresh modern appearance.

In our initial survey of the S-38D, we noted that the cabinet looked almost factory fresh, including the composition back, a feature often found broken or missing in most small AC-DC radios. Inside there was a thin layer of fine dust covering the top surface of the chassis. Some discoloration was revealed when it was removed, but there was no sign of corrosion. The underside of the chassis was not only dust free but notable in that everything looked factory mint. Obviously this set had been stored where there was good environmental control; not in a shed or garage.

I was particularly struck by the artistic job that had been done on the lead dress. I don't know if the wiring technique had been a matter of company policy or if the person who had done the wiring was expressing his or her own aesthetic sense. But the work that was done on this radio was unlike anything I'd seen before.



A couple of sprays with contact cleaner smoothed out the bandswitch operation.

It's hard to describe. But where straight pointto-point wiring would have sufficed, often there would be a little extra bend in a wire to make it parallel with a neighboring wire or to create some extra space around it

Several months back I had taken on another restoration project, a small Magnavox AC-DC as I recall, that also looked mint under the chassis. At that time, I deviated from my long-standing policy of completely recapping every radio to be restored. Applying power slowly, the radio came to life and is still operating well today. With that as an example, I thought I'd try the same thing with the Hallicrafters. If it worked, this would be more of a reawakening than a restoration!

#### Powering up the Halli

It is so rare for me to power up a set with the original capacitors, with its attendant need for bringing up the line voltage slowly, that I've somehow never quite gotten around to putting together a Variac supply. I do have the Variac, as well as the meters I would like to use with it, but right now they're just loose parts. If I begin working with many other sets this way, however, that project will need to be moved to a much higher spot in my priorities list! For now, though, I do have a small switched autotransformer that provides voltages between about 60 and 100, in three steps, from the AC line.

Before I could begin to fire up this radio, I needed to install a new line cord. The old one, for whatever reason, had been cut off flush with the chassis rear apron. The tubes had been tested last month and found good, so I reinstalled those. The speaker, still mounted in the cabinet, was temporarily reconnected. I now plugged the set into the autotransformer and plugged the latter into the obligatory isolation transformer that should be used, for safety's sake, when working on any AC-DC radio.

Connecting a meter across the B plus line to make sure that the DC voltage would rise normally, I set the autotransformer for the lowest voltage and held my breath as I watched the meter and also kept my eyes open for signs of smoke. In a few minutes, the B plus was starting to come up nicely and there were no signs of smoke. Then the speaker began to emit slightly odd sounds, not the static crashes that one might expect, but rather something that sounded like popcorn popping.

At first I assumed that this might be interference from a lamp dimmer or some digital appliance and took it as a sign that the radio was coming to life. Indeed, lightly scratching the antenna terminal produced more static-another good sign!

After running the voltage up to 100 with no sign of smoke or other failure, I removed the autotransformer and plugged the radio directly into

the isolation transformer, where it would receive the full 117 volts. Connecting a short length of antenna wire. I was able to receive stations all over the broadcast band. The band switch did operate erratically at first, but a quick spray with contact cleaner on each of its two wafers took care of the problem. The set now seemed to be airworthy and ready for alignment.

#### Preparing for Alignment

To carry out a receiver alignment, one needs a modulated signal generator and some sort of receiver output indicating device to monitor the effect of the alignment adjustments. The easiest way of monitoring output is simply to connect a sensitive AC voltmeter across the voice coil of the loudspeaker. However, the output at this point is relatively low and readings on ordinary multimeters tend to be inadequate. This is especially true because the signal input must be kept as low as possible to avoid engaging the receiver's automatic volume control. However, I get away with this method because I have a very sensitive laboratory grade AC vacuum tube voltmeter.



For IF alignment, the signal generator is connected between the antenna capacitor stator and ground.

Higher output can be obtained by connecting the instrument across the primary of the output transformer in series with a blocking capacitor (perhaps .01 or .05 uF) to keep the DC out of the meter. A more sophisticated method is to use a vacuum tube voltmeter (VTVM) to measure the receiver's AVC voltage. In this case a stronger test signal is used so as to deliberately engage the AVC The stronger the signal the greater the voltage indication. The VTVM is used because it has enough sensitivity to measure the very small voltages involved without overloading the AVC circuits.

To align the IF transformers, a modulated test signal at the IF frequency (455 kHz) is injected into the front end of the receiver and the IF trimmers are adjusted for maximum receiver output. The Hallicrafters service notes specify that the modulated test signal be injected at the front end of the receiver; specifically through the stator plates of the antenna section of the two-gang tuning capacitor.

The receiver is to be switched to the broadcast band (band 1) and set at 1,000 kHz. The AM/CW switch is to be set to AM and the antenna and ground posts shorted together to minimize interference from broadcast stations.

#### IF Alignment Problem

With everything set up as described, I prepared to settle back and enjoy touching up the IF alignment on this S-38D. Normally, adjusting the IFs is the first, and one of the easiest and most rewarding parts of a receiver alignment. The receiver output peaks are very sharp and, especially if the set has not been aligned in some time, each adjustment boosts the output significantly higher and higher so that one has to

continually attenuate the signal from the generator to save one's eardrums, not to mention avoid engaging the AVC.

But none of that happened on this particular alignment job. For one thing, the peaks were quite flattened out, so that the adjusting screws had to be rotated quite far to get to, and through, an output peak. For another, there was no significant increase in output as I progressed from one adjusting screw to the next. Even worse, as I repeated the adjustments to try to get more output, the peaks



Attempting an IF adjustment using a non metallic tool.


disappeared entirely and then no amount of twisting on an adjustment screw had the slightest effect on the receiver output.

This effect had me stumped! At first I thought that maybe a capacitor had failed somewhere and I spent a lot of time studying the schematic to try to figure out which one might have caused that particular effect. I got nowhere with that and nothing else I could think of made much sense. Finally I Googled "S-38" and "IF transformer," which led me to what seems to be the answer. And, the odd popping noise I had heard when first firing up the radio is what gave me the clue.

A couple of people had posted descriptions of the noise on line, including a recording of it on YouTube, pointing out that the noise did indeed suggest a capacitor failure, but not of the type of capacitor one might imagine. The coils in an IF

> transformer, like any other coils, must have a capacitor across them if they are to resonate at a particular frequency. Often these capacitors are screwdriver adjustable for the fine frequency adjustments one makes during alignment.

> But sometimes, as in the S-38D, the adjustment is made by screwing powdered iron cores in and out of the transformer primary and secondary. A capacitor is still needed for each, but now it is fixed. Sometimes these capacitors are discrete units, either installed within the IF can or outside it; soldered across the transformer's connection lugs. These give no particular trouble. However, in what looks to be my case, the capacitors



The bottom of an IF can, where we will attempt surgery next month.

are built into the structure of the base as sandwiches of thin silver plates and mica wafers.

Apparently, under some environmental and electrical conditions, silver particles can migrate between the plates. This apparently can cause barrages of miniature short circuits resulting in that popping noise and degrading the performance of the transformer. Seemingly, the effect began as soon as I first applied power to the radio and continued throughout my adjustment efforts until the transformer could not function normally.

If this is the problem, as I hope to find out next time, it can be resolved by dismantling the tricky built-in capacitors and replacing them with standard silver micas installed across the transformer's connection lugs.



# Understanding the Vertical: It's A Dipole Stuck In The Ground!

elcome back, my friends. We've discussed here the workings of dipoles and verticals, which form a sort of foundation for all the other designs. This month, let's examine another level in antenna evolution; the array. At VHF/UHF and higher, wavelengths are so small that some remarkable "arrays" are possible; I'll let Kent tell you about those! Down here in the HF spectrum, the necessary sizes due to wavelength generally limit us to dipole-derived arrays, and a few vertical-derived ones. These come in two basic flavors: *driven arrays*, and *parasitic arrays*.

NTENNA TOPICS

BUYING, BUILDING AND UNDERSTANDING ANTENNAS

#### **\* Reflection Direction**


Let's look at the parasitic array first, since the most prominent version of it is immensely popular and successful, and is easily perceived visually as an "array." I speak, of course, of the beam, or Yagi, or more properly the Yagi-Uda antenna.

Drs. Uda and Yagi, experimenting in Japan in the 1920s, discovered that an additional element placed parallel to a dipole had definite effects on the directivity, and therefore the gain, of the original dipole. It was seen that the extra element did not need to be driven with RF current like the dipole, but rather was activated by the fact that it was located in parallel with the radiating dipole and fairly close to it in terms of wavelength. This is the essence of the *parasitic effect*; the near-resonance of nearby conductors that aren't wired directly to any signal source.



Cushcraft A3S: classic Yagi 3-element beam antenna has 8 dB forward gain. (Courtesy: Universal Radio)

Some more experimenting showed the good doctors that an added element *longer* than the driven dipole would, at the right length and spacing, bounce the signal back toward the dipole. This in effect is roughly like pointing the two bidirectional lobes of a dipole in the same direction, with a resulting increase in gain. An element *shorter* than the driven dipole, on the other hand, tended to focus the pattern more sharply forward, that is, in the same direction



Two-band Cubex MKII cubical quad antenna. (Courtesy: Cubex Quad Antennas)

it was traveling when it reached the added element. The longer elements, that bounced the signal back toward the dipole, came to be called *reflectors;* and the shorter elements on the other side of the dipole, that focused the signal more sharply, came to be called *directors*.

More research revealed that additional reflectors and/or directors could be added, increasing gain and directivity, as long as each additional element was the proper amount longer or shorter than the previous one. In other words, an added reflector is longer than the first reflector, and added directors are shorter and shorter. Viewed from above or below, we begin

to see the unmistakable outline of an arrowhead, pointing the way we want to send and receive.

The accepted practice for a long time is to stick with a single reflector, and add multiple directors if desired. This makes sense from a weight management as well as a turning radius viewpoint. Here in the HF spectrum, we rarely exceed one or two directors due to the huge size and weight the assembly begins to assume. At VHF and UHF, where wavelengths are much shorter, beams with 20 or 30 or more directors are not at all

uncommon. As you might guess, these highelement-count arrays provide tremendous gain and directivity, often crucial in the success of QSOs at these extremely high frequencies.

One interesting sidebar of the Yagi story is the various ways in which modifying the dimensions of the array alters different performance concerns. A good example is the fact that the Yagi's maximum gain is optimum at some definite spacing of the array's elements. There is also an ideal spacing that will yield a maximum frontto-back ratio. They rarely if ever are the same spacing. So most Yagi designs make some best-case compromise, or else go for maximum gain. A huge step forward was the realization that all the elements can be made of metal tubing and clamped solidly to the metal boom, most likely more metal tubing, which of course greatly simplifies grounding the assembly from a lightning standpoint.

Quads use the same basic concept of a reflector element slightly longer than the

driven element, but don't have a lot in common with their cousin Yagis otherwise. Quads by the nature of their construction tend to be less robust and weatherproof than the typical Yagi, and almost certainly have less elements; the two-element quad, driven element and reflector, is probably by far the most common arrangement. On the other hand, they can be adapted to multiband design more readily, since higher bands merely need smaller loops inside the first loop.

#### **\* Driven to Distraction**

As you might have guessed, friends, the other major class of arrays we'll talk about is the *driven array*. There are no parasitic elements; all portions of the antenna are fed RF from a feedline. A dipole can be thought of as an array; two elements of equal length and arranged end to end, in line—*collinear*—with each other. A particular *phase relationship* is thus set up which produces the dipole's characteristic "gain" and directionality.

However, in common usage, I think most of us tend to equate a term like "array" with some special advantage in gain or directivity or both. Of course, this becomes real for a long enough dipole; my 102 foot dipole has impressive gain on ten and six meters due to the 51 foot element lengths versus the short wavelength on those bands. This definitely constitutes an array! Some proponents of this sort of array go in for a very particular elements length: 0.64 wavelengths. This is the classic *extended double Zepp*, which has about twice the gain of two half-wave elements, an easy enough increase to attain.

The venerable "lazy H" we've discussed here before is another example, with basically



two one-wavelength long dipoles a half-wave apart and fed in phase. A variation of this theme is the "ZL Special," which is actually two 20 meter folded dipoles about an eighth-wavelength apart and fed together via a balanced line connecting the two.

One of the most elegant driven array arrangements, though, has to be the array of three in-line vertical antennas, fed in phase. This one seems awfully busy to me, what with all that coaxial cable to be routed, but its proponents swear by its results. The interesting aspect here is that the "array" is a group of separate antennas, not a group of elements of one antenna. And, the system is touted to have 5.7 dB forward gain, with a bidirectional pattern.

The array is certainly a powerful concept for increasing the gain and directivity of an antenna. Once again we see the familiar building blocks of dipole and vertical providing the foundation on which we've built these improved performance aspects. The real epiphany comes when you learn to see long dipoles and even longwires as *arrays*, discrete sections working together to generate the needed gain, in principle no different from the vaunted beam above a tall tower.

# Want a full year of MTXpress for FREE?

# Now is THE time to act!

Get four of your friends to subscribe to MTXpress at \$19.95 and they'll receive 15 radio-packed issues (a 3-issue bonus for them) and you'll get an extra 3 issues per subscribing friend added to your current subscription! Everybody wins! Just have them mention your name when they subscribe and you BOTH get 3 extra issues for FREE!

## 800-438-8155 www.monitoringtimes.com

The WiNRADiO WR-G33EM is a high-performance receiver specially developed for marine applications. It covers the HF frequency range to 30 MHz, and contains a number of decoding facilities including HF Fax, NAVTEX, DSC and TELEX, as well as classical AM, SSB and CW radio modes.

A GPS option is also available which integrates the receiver with a high-resolution global mapping facility.

This high-performance marine receiver is extremely sensitive and optimized to work with relatively short antennas, typically found in a marine environment, yet featuring a respectable dynamic range making the receiver resistant to strong signal overload.



\* plus \$25.95 UPS Ground shipping

Frequency range 9kHz to 30MHz AM, LSB, USB, DSB, CW conventional modes DSC, HF Fax, NAVTEX, TELEX marine modes High sensitivity Excellent dynamic range Real-time spectrum analyzer Spot-on tuning in 1Hz steps Continuously variable bandwidth Automatic scheduling, recording and playback GPS option

800-438-8155 828-837-9200 fax: 828-837-2216 www.grove-ent.com

order@grove-ent.com 7540 Highway 64 West Brasstown, NC 28902

# Join the FUNcube Fun!

n *MT* reader and Navspasurmeteor monitor, Dennis KOLGI, recently tipped me off to a receiver capable of tuning from approximately 60 to 1700 MHz. The FUNCube is not much larger than a memory stick. Developed in the UK for amateur use to listen to Cube Satellites, the little SDR (Software Defined Receiver) can be adapted easily for other uses. I did the usual web searches to check it out. I ordered one from the UK folks and had one delivered to New Mexico in two days, all for \$150.00 Per

**KY SURFING** 

**RADIO FROM THE OUTER REACHES** 

Mexico in two days, all for \$150.00. Part of that cost is donated to the Cube Satellite program.

With an additional project in mind, a recent check on the availability of the FUNcube indicates there is a waiting time. However, Dennis K0LGI again tipped me off that a ham wanted to sell an unused one. I bought that at a considerable savings.

In September 2012 it was announced an improved FUNcube is coming out with nearly double the amount of parts, improved stability, wider frequency coverage, etc. Their web site indicates it will sell for about \$200.00 U.S.

What you get in the small package is a SDR with a miniature SMA connector on one end and the usual USB plug on the other. Below, shows my FCD in operation. Note the jumper is plugged into the speaker and microphone jacks. It is a cheap way to get the audio from SDR-Radio's software to the Argo software which listens to the microphone input.



The FUNcubeDongle, often called a FCD for short, sets up when plugged into a PC USB port. In order to program the FCD, a free application is available from the folks in the UKat http://www.funcubedongle. com/?page\_id=313.

Below is a screen shot of the FCD application. I entered 216979 kHz (216.980 MHz) for the NAVSPASUR frequency I use to monitor meteor activity. You can make parameter changes to the FCD system. Again, there's no demodulation; that occurs using other software. *SDR-Radio* or *SpectraVue* can handle the usual demodulation schemes. I use USB (Upper Side Band) for the NAVSPASUR frequency on 216.980 MHz for monitoring echoes using the

TP Server address	ftp.RoswellMeteor	(e.g. ftp.myserver.com, or	
User Name Password	stan	the user account you use to it won't be shown in clear	login to the server
Directory	, Kolgi	the remote directory where	to upload files
Auto enable upload	l at program startup		
Server messages	Enable upload	Upload is disabled	Close

#### Doppler shift.

You can download the free *SDR-Radio* software package at **http://www.sdr-radio. com/Software/FUNcubeDongle/tabid/475/ language/en-GB/Default.aspx.** With it, you can change the parameters in the FCD and you can also use SpectraVue's software that works with the FCD. This program allows you to use some or all of the 90 kHz bandwidth delivered by the FCD. Keep in mind the FCD does not demodulate. It delivers the bandwidth as I&Q data that can be decoded. Both programs recognize the FCD as a sound card microphone input.

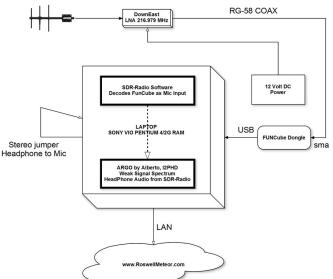
Here's a list of web resources that will give you a good start on using the FUNCube: http://funcube.org.uk/

http://www.funcubedongle.com/?page\_ id=313 Software for FUNcube Dongle http://www.sdr-radio.com/Software/FUNcubeDongle/tabid/475/language/en-GB/ Default.aspx

#### Testing the FCD

The following sketch shows my test setup to get familiar with the FCD. Nothing here is ideal. I grabbed a 5 dB Yagi antenna that oper-





ates in the 217 MHz range and loaded the SDR-Radio and Argo software. The latest version of Argo supports FTP (File Transport Protocol). It allows you to send the latest image to a remote FTP server while Argo continues to log. The logs can be saved to any accessible location. I save mine to a high capacity 3 terabyte external network hard drive. Each file can be in the order of 85 to 110 kilobytes and the recordings happen about once a minute. Though this creates a lot of

data, it allows for quick retrieval of an image for a specific time.

Setting the correct frequency is a minor problem since the FCD is not dead-on when you program the frequency. There is a way to compensate for the difference. Next to FCD's frequency entry box is a correction box. Here you can correct the frequency which is different for each unit. Rather than mess with the adjustment at this time, I simply tuned the software in SDR-Radio until I got a 1000 Hz trace using Argo software with the SDR-Radio set to demodulate Upper-Side-Band (USB).

FCD Frequency Test Comparisons

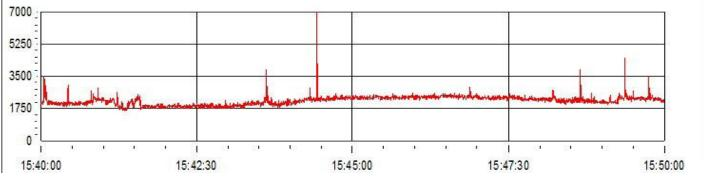
T CD TTCQUCITCY	ical companiations		
SN: 0006415	216.976832 MHz	1000 Hz USB	
SN: 0003080	216.978700 MHz	1000 Hz USB	
Icom R-8500	216.979440 MHz	1000 Hz. USB	
TheFUNcubes drift some until warmed up.			

#### \* FM Band Meteor Detection

Another more accessible meteor activity is to listen to distant FM stations which you cannot normally hear. Meteor activity reflects the distant signal that you can detect as a sud-

den enhancement. I used this technique some time ago but always found it hard to find a clean channel. Recently I decided to give it another try. I found 97.5 MHz without a local signal. Tuning the Marantz FM receiver to 97.5 MHz with the narrow band filter on. I was able to hear the echoes. I quickly installed an FM antenna beam pointing north-east to improve the signal. To log the received echoes, I use Radio Sky's SkyPipeII.

Update: I have retuned the FM receiver to 107.5 and finally to 104.3 MHz due to adjacent channel interference.



Though I have a narrow band option, one of the problems using FM stations for meteor burst detection is finding a clear channel within several hundred miles of your receiver site. I start with the normal filter and if I hear nothing but noise, I try the narrow band mode. Unfortunately, that condition changes with weather, etc.

Above is a SkyPipe II 10 minute chart of echoes on the FM channel 104.3 MHz. The vertical scale is not calibrated. The horizontal scale is in UTC. When working with a variety of logs it helps to keep everything in UTC, especially when sharing the files with folks in different time zones.

I decided to try the FCD on other signals to detect meteor echoes. I had used TV carriers in the past but they recently disappeared with the advent of digital TV. However, with the FCD hooked up and monitoring TV channel 3's carrier frequency 61.25 MHz, to my surprise, I saw echoes.Using Argo's software, I began logging the echoes, saving the capture image every minute or so. The echoes are most likely from Mexican stations which still are using analog TV. I live about 250 miles north of the border. I quickly built a simple two element beam tuned to 61.25 MHz.

The echoes charts are uploaded to my web site, **www.RoswellMeteor.com**, where you can view them. One of the Argo images below is from November 1, 2012. Note the wild echo returns from what appear to be two TV carriers.

The specifications for the FCD suggest the lower frequency limit of operation is about 60 MHz. This unit appears to work well on 61.25 MHz.If you can receive the TV carrier signals from Mexico, be aware they plan to convert to digital TV in the near future.

As mentioned earlier, there is some noticeable frequency drift when the FCD is first turned on or when it experiences temperature changes. I covered it with a small length of PVC and stuffed some insulation inside the tube to control the temperature. It stabilized the temperature drift.

Are you're interested in using the FCD to build a simple radio telescope? Here's a link with experimental details for the FCD's use on 1420 MHz using a 10 foot dish.

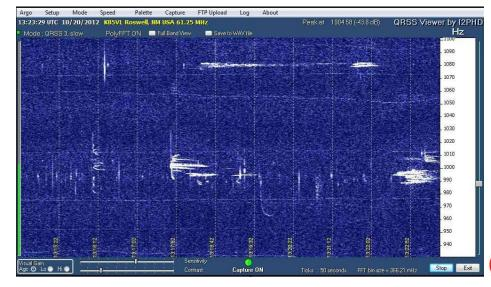
www.britastro.org/radio/projects/An\_SDR\_ Radio\_Telescope.pdf

#### Radio Astronomy in the Movies

The only radio telescope I saw in a movie recently was actually part of a 2012 New Mexico political ad that showed various scenery clips from around the state. I searched for other possibilities and discovered a couple of links that showed 'movies' made from radio telescope data gathered by the VLA in Socorro, New Mexico. Here's one link showing solar flares observed in 1992 at 5 and 15 GHz, using all 27 dishes divided in to two sub-arrays. Check it out at: http://www.astro.umd.edu/~white/ images/VLA\_flare.html.

#### Correction

Dennis, K0LGI, noted I mentioned he lived in Indiana in the December 2012 issue of



my column. He quickly got out his GPS and confirmed he still lives in Iowa. Dennis is an *MT* reader and an active meteor NAVSPASUR listener. Keep Listening Up!

#### Links used in article:

http://www.funcubedongle.com/?page\_ id=313

http://funcube.org.uk/

http://www.funcubedongle.com/?page\_ id=313 Software for FUNcube Dongle.

http://www.sdr-radio.com/Software/FUNcubeDongle/tabid/475/language/en-GB/ Default.aspx

www.britastro.org/radio/projects/An\_SDR\_ Radio\_Telescope.pdf

http://www.astro.umd.edu/~white/images/ VLA\_flare.html



# WiNRADiO G33EM Marine Receiver

By Bob Grove W8JHD

t's hard to believe that several years have gone by since Radixon's WiNRADiO division released the advanced G31 Excalibur software defined radio (SDR) receiver. It was designed to appeal to serious shortwave hobbyists, and it still does.

Next in production was an advanced model for the same frequency range, but with improved specifications. The G33 Excalibur Pro continues to amaze its owners and is a very popular product for both shortwave listeners and agencies with special interest in the high frequency (HF) spectrum.

Since the under-30 MHz frequency range is loaded with digital modes of interest to the shipping industry, it seemed reasonable to produce a receiver specially designed for that application. Thus was born the G33EM marine receiver (Figure 1).

#### So, What's the Difference?

Since both the G33DDC Pro and G33EM share similar design architecture, how can the listener decide which one is best suited for his application? First of all, the Pro covers 9 kHz to 50 MHz, while the 33EM cuts off at 30 MHz since all of the global marine digital communications are conducted below that frequency. Savvy readers will point out that there are satel-



Figure 1: The rugged case of the WiNRADiO G33EM has three ports for 12 VDC power, antenna, and USB interconnect.

lite shipboard comms to be heard as well, but those specialized systems are much higher in frequency, well out of reach of these two models.

Reception modes on the G33DDC Pro are the standard cluster of AM, SSB, FM, FSK, and CW signals. The G33EM deletes the FM (which is rarely heard below 30 MHz) and adds DSC, NAVTEX, HF FAX, and TELEX for the more popular digital HF marine modes.

A real-time spectrum analyzer offers continuously variable bandwidth, a graphical notch filter, and IF recording capability. But while the G33DDC can simultaneously display all the signals in its entire 50 MHz-wide spectrum, the G33EM is intentionally confined to a 20 kHz span. It is important, therefore, to differentiate

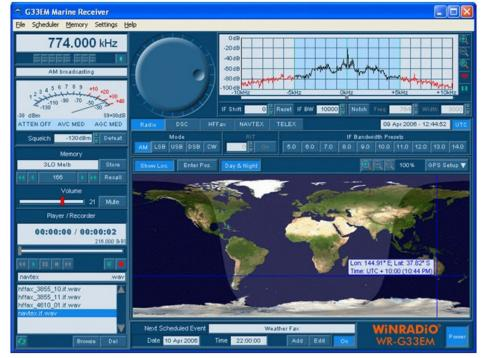


Figure 2: The upper-right screen displays the signal contents with adjustable bandwidth and notch filter. The zoomable world map shows the area of Earth currently illuminated by the Sun.

between the two basic applications for these receivers.

Simply put, the G33DDC is ideal for signal hunting and identification, and spectrum surveillance, while the G33EM is designed for single-signal monitoring and analysis, specifically marine navigation and telecommunications (Figure 2).

#### **\* Features**

The SMA antenna connector has +12 VDC on it for powering a remote amplified antenna like the popular WiNRADiO AX81S marine whip antenna.

A world map displays day/night boundaries for the continents along with a position indicator and time zone information as shown in figure 2; adding the optional GPS function provides a high-detail zoom-able map.

The screen image may be expanded or reduced both horizontally and vertically to suit the computer screen, and without distorting the proportions of fixed images like the tuning knob, S-meter, and panel legends.

Frequency entry may be accomplished by direct keyboard typing, by rotating the on-screen tuning knob with the mouse, or by clicking on the up/down arrow buttons in steps as fine as 1 Hz.

Offering high sensitivity and wide dynamic range to avoid strong-signal overload, the rugged G33EM connects to a PC (desktop or laptop) via its supplied USB cable. A GPS option is available to enable the receiver to produce high-resolution global mapping.

Up to 10,000 frequencies and respective modes can be stored in a memory file, and multiple files may be stored on the host computer. Factory-preinstalled memories for international Fax, NAVTEX, and DSC are included.

The recorder/playback function features a task scheduler which controls the receiver to automatically tune to preset frequencies and times for later playback. The signal may be selected to record at the intermediate frequency (IF) in order to signal-process the recording later for optimum adjustments of filters.

A notch filter can be selected in the radio mode for any frequency in the passband, and its width adjusted as well for suitable rejection of unwanted interference.

The IF passband can be adjusted continuously in width to include or exclude sideband signals and the IF center may also be offset continuously for shifting the passband.

Digital selective calling (DSC) auto-records safety messages transmitted on distress frequencies (Figure 3). Those messages can be scrolled and read later or even printed out. The same capabilities are provided in the NAVTEX mode, extensively monitored at sea for maritime safety, weather, positioning information, search and rescue, and pirate alerts.

For decades, facsimile transmissions have been popularly monitored by maritime interests and radio hobbyists. Oceanographic fleet weather broadcasts are regularly updated and widely available as shown in Figure 4.

The FAX imaging can be adjusted for color, contrast, brightness, and gamma and allows name, date, and frequency tagging as well.

The G33EM can receive, display, and record these transmissions, then zoomed, rotated, and printed automatically or manually as desired.

TELEX is a radio teletype (RTTY) mode for sending text, in this case marine messages. Baudot and SITOR B modes are supported, read, stored, and may be printed. Code filters like Buoy (buoy observations), MAFOR (shipping forecasts), Ship (sea surface reports from ships), SYNOP (sea surface reports from land stations), Syn.Mobile (sea surface observations from a mobile station), and plain text are all available. Fixed frequency shift offsets are 85, 170, 425, and 850 Hz.

#### Operation

The signal strength indicator (S meter) is calibrated both in S units and dBm. It also reveals the manual setting of the squelch level as a color bar.

Automatic gain control (AGC) is a method of self-adjusting a receiver's sensitivity to incoming signal strength to avoid overloading. Settings of none, slow, medium and fast response times may be selected either from legends beneath the S meter or from the settings menu. Medium is always a good start.

Automatic volume control (AVC) is a method of self-adjusting a receiver's audio gain to accommodate variations in the audio content level of a received signal. Like the AGC feature, AVC also has the manual settings of none, slow, medium and fast response times.

All receivers, no matter how good they are, have a maximum received signal strength above which they develop "ghost" signals in the tuning range on frequencies where there are no actual received signals. Repeated presses of the attenuator button allow successive levels of signal level suppression up to 18 dB.

#### **\* The Spectrum Analyzer**

While oscilloscopes operate in the time domain to show what a single signal does in amplitude over a period of time, spectrum analyzers operate in the frequency domain, examining the contents of a specific frequency or band of frequencies.

The purpose of a spectrum analysis function in the G33EM is to assist perfect tuning of a desired signal by centering on its exam frequency, attenuating interference above and below that frequency, and nulling any interference within the passband of that channel.

The passband, also known as the sweep span, is the spectrum width displayed, in this case up to 20 kHz wide. It is limited by a roofing filter. The roofing filter is, in turn, assisted by a



Figure 3: Digital selective calling (DSC) logs and records distress messages for later playback or printout

variable IF (intermediate frequency) bandwidth filter which can be manually adjusted from 100 Hz to 15 kHz.

Although normally centered right in the middle of the received signal window, the variable IF filter can be moved anywhere within the 20 kHz span of the signal in order to select only a part of the signal bandwidth.

A peak-finder button immediately tracks the highest amplitudes in a crowded or complex channel at that point in time. This works very well to determine the offset in frequency-shift keying, especially invoking the zoom feature for precise measurement.

A colorful spectrogram function permits the trace to flow continuously up the window showing the signal contents over time for detailed signal analysis.

#### Memory Memory

Files of retrievable frequencies have an unlimited capacity since they are stored on the

host computer hard drive. Along with the frequency, additional attributes may be written including IF shift, IF bandwidth, call sign, hotkey, squelch, mode, and user comment. The settings will command the receiver when recalled. Memory entries may be edited, deleted, and stepped through sequentially.

Factory installed presets DSC, NAVEX, HF FAX, TELEX, and marine distress frequencies may be modified by the user as desired. Printing files can be manual or automatic.

#### Recorder

The built-in recorder digitally memorizes audio files at a 16 kHz sam-

pling rate in 16 bit mono, however, IF files are recorded at a 48 kHz sampling rate also in 16 bit mono. The output is formatted in a Window .wav file. Normal recorder functions like stop, pause, play, record, and skip back or forward are selectable.

#### **\* The Bottom Line**

We found the WiNRADiO G33EM marine receiver extraordinarily versatile in signal processing for best reception. Of course, you need to have some idea of what you're doing in the digital modes. The instruction manual provides some guidelines for successful monitoring.

This receiver is well designed and well suited for its specialized monitoring applications. It comes with application software, user's manual, test antenna, BNC/SMA adapter, USB interface cable, low-noise AD linear power supply, and a fused fly lead for a DC supply.

Contact Grove Enterprises for pricing: sales@grove-ent.com, or phone (800) 438-8155.

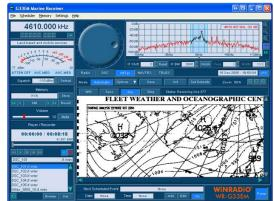


Figure 4: Weather fax (facsimile) is a prime target for digital reception.

## **Puerto Rico: A State of Streaming**

f you have been reading this column for any length of time, you probably know I have a fascination for the Latin American part of the world. Central America, South America, even into the Caribbean, the history and culture has captivated me since my childhood.

One part of this region though has always seemed elusive to me, almost hidden on the outskirts, just waiting for me to explore its sounds and sights: Puerto Rico.

As a landlocked mediumwave DXer, I have often dreamed of tuning in the sounds of Puerto Rico. For years, stations from the island have sat on my NRC AM Log pages, tantalizing prospects for Spanish-formatted audio coming through my headphones. Alas, these have usually turned out to be domestic or Cuban stations. With not much signal thrown my way from the island, and without the benefit of seawater between us, its stations have eluded me thus far.

However, my dreams of the sounds of the islands filling my ears no longer have to go unrealized. There are a number of stations to be found from Puerto Rico online. Since they fall under the jurisdiction of the FCC, being a U.S. territory, the stations here are assigned U.S. call letters. Most of the formatting is in Spanish, with a few English stations thrown in. There is a lot of music to be found, including some fantastic island salsa music. One great example of this format comes from WZNT - La Zeta 93 - 93.7 FM.



Another great option for salsa and calypso music is Cumbre 1470, WKCK in Orocovis. In my listening sessions, Cumbre played the type of music that comes immediately to mind when one thinks of Puerto Rico. Also, try Radio Sol, WSOL in San German. Their stream is through Ustream, so you will need to go directly to the station web site to access it.

One of my favorite Spanish music stations is Radio Casa Pueblo 1020, WOQI in Adjuntas. They don't play the super-high-energy technosalsa like so many stations do. Here you will find a more classic salsa and calypso sound. I have even heard music that borders on Ecuadorian/ Peruvian here. Casa Pueblo is a environmental



LA PRIMERA RADIOEMISORA COMUNITARIA DE PUERTO RICO WOQI 1020AM

watchdog group in Puerto Rico, focused on protecting the undeveloped areas of Puerto Rico. They have a lot of information on their Web site about the many topics and initiatives they are involved in.

Having a large Catholic community, there are several Catholic broadcast stations as well, both AM and FM. There are also a number of talk and news stations on AM, mostly in Spanish, but WOSO-1030 does offer English programming.

In addition to traditional broadcasts, you can also find other streaming audio options online coming from Puerto Rico. Still stuck in cold temperatures as winter is making it's final exit for the year? How about tuning in the local NOAA Weather Radio station (also in Spanish)? This will be a good one to keep handy when the tropical winds start blowing during hurricane season in a few months.

All told, Puerto Rico is a treasure trove of great listening opportunities. Even for those who don't speak the language, there is still plenty here to enjoy.

From the tropical music, to the spirited discussions on the talk stations, Puerto Rico's culture and sense of community leaps from your speakers in a way that is unique to the island.

#### Streaming the Friendly Skies

In honor of our annual air show issue, I always like to remind my readers that radio stations and scanners aren't the only streaming audio goodies lurking about on the Net. In the summer of 2012, I was able to move into a new home that put me within a very short distance from an airport here in upstate South Carolina. Coupled with my close proximity, which makes air traffic listening on my scanner quite easy, there are also a couple of fantastic viewing areas to watch planes take off and land which has always been among my favorite past times.

However, I'm not at home all of the time, able to take in the action directly with my eyes and ears. For those times when I am not near my scanner, or when

the LiveATC mobile app or Web site. The LiveATC app is available for download from both

the iOS App Store and Android Market for \$2.99. You can also tune in streams directly from the LiveATC Web site. There are a

I want to listen to air traffic from

around the world, I still can tune

in the communications through

ton of airports to be found here, including some of the busiest airports in the world. There are links to instantly see any airports where the weather may be problematic.

There is a slight delay when listening to the LiveATC streams, but nothing that should be discouraging during your listening session.

Normal approach/departure communications found in the 'air band' aren't the only things to be found here. You can also tune in HF communications from "Oceanic" flights (those crossing the Atlantic or Pacific). There is some fascinating listening on these streams, especially during times of inclement weather.

For the air show buffs reading this month's copy of MT, there is something to be found for you too online. For the past seven years, Phil W2LIE of w2lie.net has had a special feed of communications from the Jones Beach Air Show that runs in late May available from his web site. No official word yet from Phil as of press time if he will be bringing back the feed again this year, but be sure to check his web site for the latest details.

All told, air traffic enthusiasts have quite a bit to enjoy online, even if you are hundreds of miles from the nearest international airport. All you have to do is know where to look!

#### GlobalNet Links 
Pureto Rico at Tuneln - http://tunein.com/radio/ Puerto-Rico-r100013/?other=true

San Juan, Puerto Rico at Tuneln - http://tunein.com/ radio/San-Juan-r101050/

WZNT – San Juan, PR - http://zeta93.fm WKCK – Orocovis, PR - http://cumbre1470am. com/Portal/

WOQI - Adjuntas, PR - www.casapueblo.org NOAA Weather Radio Station WXJ69 - San Juan, PR -

http://tunein.com/radio/NOAA-Weather-Radio-1624-s88303/

LiveATC - www.liveatc.net W2LIE.net - www.w2lie.net/news.php





# hat's l Tell them you saw it in Monitoring Times

#### 2013 World Radio TV Handbook

The New Year brings many things to radio hobbyists, including new goals for a successful DX season. Ultimately, listeners always welcome the new edition of World Radio TV Handbook (WRTH), a stalwart in the industry for 67 years.



This year's edition is no exception, as WRTH continues their reputation as a comprehensive reference book for broadcast radio hobbyists.

The 2013 edition begins with a receiver review on the Newstar DR 111. This small and capable SDR (software-defined radio) continues to gain interest, and review leaves little doubt that high performance is now available at very affordable prices. The world of Internet radio continues to expand and WRTH reviews the best of the year in this category, the Roberts Stream 83i. This year's WRTH reviews also include a look back at classic DSP receivers.

The features section begins with Children's Radio Foundation (CRF), a non-profit organization in Cape Town. CRF provides tools and skills to make the voices of African youths, an outlet to tell their stories.

With the absence of broadcasting in the Netherlands Antilles, and unfortunately a decrease in tropical band stations, resourceful DXers have shifted to medium wave and FM transmissions. Listening on Curaçao, by DXer Max van Arnhem, reflects on the political and radio changes in the small island of Curaçao.

Digital Update revises the annual round-up of what has occurred in the world of digital radio and TV during last year.

Freelance writer Hans Johnson explains why newly-founded clandestine station Khmer Post Radio has chosen to send their message via shortwave radio.

George Jacobs updates his annual HF Broadcasting Reception Conditions Expected during 2013, with a prediction of improved grade of service for the worldwide HF listening audience.

The national radio section of the WRTH includes domestic radio stations which broadcast to a national listening audience on medium wave, shortwave and FM. Listings are arranged by country and include frequencies, transmitters, power, contact information and website if applicable.

The international radio section contains stations broadcasting to an international audience. Similar to the latter, this section includes frequencies, transmitters, power, contact information and website.

Clandestine and other target broadcasts

are stations broadcasting politically motivated programming, or those targeted at zones of local or regional conflicts. A one-page listing cross reference of religious broadcasters closes this section.

The by-frequency list covers medium wave. shortwave, DRM, and a by-hour listing of multilingual international and DRM broadcasters, plus an update on terrestrial television. Closing out this year's edition is an extensive reference section of global transmitting sites, radio clubs, standard time and frequency stations, and selected Internet Resources.

The World Radio TV Handbook 2013 is the ultimate directory of global broadcasting aimed at its worldwide radio and broadcast audience. WRTH continues their tradition of producing the very best, most comprehensive and authoritative radio reference book in the marketplace.

World Radio TV Handbook (BOK 03-13) is available from Grove Enterprises www.groveent.com for \$30 plus shipping and handling. For orders call 1-800-438-8155 or email order@ grove-ent.com Address: Grove Enterprises, 7540 Highway 64 West, Brasstown, NC 28902 USA. - Gayle Van Horn W4GVH.

#### **2013 Super Frequency** List on CD

Joerg Klingenfuss has released the 2013 edition of his popular Super Frequency List on CD. This is the only CD that includes all shortwave broadcast stations world-



wide, all HF utility stations from 0 to 30 MHz, and hundreds of digital data decoder screen shots from stations around the world.

The shortwave broadcast database includes 6.351 entries with the latest schedules of all clandestine, domestic and international broadcasting services on shortwave.

The utility database includes 7,597 special frequencies from his 2013/2014 Guide to Utility Radio Stations. This database also includes 930 abbreviations and 22,699 formerly active frequencies.

This compact disk is designed to operate on PCs with the Windows OS. You can either browse or search this CD in milliseconds for specific frequencies, countries, stations, languages, call signs, and times as well.

This Klingenfuss CD-ROM is available from Grove Enterprises for \$35 plus shipping and handling at the website/address mentioned above.

Larry Van Horn, New Products Editor

#### Sangean Releases a **New Stereo Headphone**

Sangean America, Inc. recently announced release of their new EU-55 full size stereo head-

phones. The new EU-55 is designed for spectacular highs and lows, has a soft cushion headband and adjustable full size ear cups to ensure comfortable



listening for hours on end.

A pair of powerful dynamic voice coils in the EU-55 are to provide rich and balanced full-range sound from your favorite music, podcasts and audio books. Delivering strong bass response with a low end reaching to 20Hz and a lightweight, but sturdy Mylar diaphragm for reduced headphone weight, the EU-55 is the perfect companion for listening to your music on the go.

The high density compressed ear cups allow for comfortable listening, long-term wear. and superior passive noise isolation. You can block out the outside world for hours with the supra-aural (on-ear) ear cups that feature plush, comfortable leatherette material to reduce pressure and ear fatigue during extended periods of listening.

These headphones also feature an adjustable soft cushion and flexible headband, and a tangle resistant cable.

#### **Specifications:**

Stile	On-ear
Style	
Driver Design	Dynamic Voice Coil
Driver Components	Mylar diaphragm, CCAW voice coil,
	NdFeB magnet
Driver Diameter	40mm
Rated Power	30 mW (0.98V)
Maximum Power	100 mW (1.79V)
Frequency Response	
Sensitivity	113db +/- 3db @ 1mW
Impedance	32 ohms
Input Connections	3.5mm
Weight	4.3 oz
Color	Black
Dimension	7.56-inches (L) by 6.38-inches (W)
	by 2.68-inches (H)

The Sangean EU-55 retails for \$40 and is available at many retail outlets including Amazon.com.

#### Etón Solarlink FR600B

The Etón Solarlink FR600 does more than keep you connected. This self-powered all-band radio boasts an impressive list of features that include AM/FM and shortwave radio reception, all seven NOAA weather band channels as well as Specific Area Message Encoding (S.A.M.E) for location based weather alerts specific to the area the user is currently in.

Added features include an easy to read digital display, hand-crank power generator, solar power, rechargeable Ni-MH batteries, built-in flashlight, flashing red LED light as well as built-in USB cell phone and MP3 charging capabilities.

The built-in rechargeable battery pack can be charged from the integrated dynamo hand crank, or from an optional USB adapter. An array of water resistant, shatterproof, high performance glass encapsulated amorphous solar cells can also run the Solarlink FR600. They are efficient enough to power the unit under direct sunlight. These multiple power supplies can also be used to recharge cell phones via USB charging cable (not included).

The Etón Solarlink FR600 is designed for rugged outdoor use, and is ready to operate with no additional plugs or wires needed. Its clever case design protects the analog controls from damage, while rubber gaskets and plugs help keep moisture out of the unit.

Product Features

- AM (520-1700 kHz), FM (88-108 MHz), SW (5800-12200 kHz) and all seven channels of NOAA weather radio
- Digital display with LED illuminated backlit
- Digital clock function with alarm snooze
- Power from the AC via USB adapter (not included) and solar power which charges the unit's Ni-MH battery
- USB cell phone charger (USB cable not included)
- Connectors with rubber gaskets/plugs to seal out moisture
  Dimensions: 7.75-inches (196.9 mm) by 8.5-inches (215.9 mm) by 2.5-inches (63.5 mm) (W x H x D) Weight: 1.9 lbs. (0.86 kg)

The Etón Solarlink FR600 retails for \$100 and is available from a wide variety of merchandisers nationwide.

#### Icom R-2500 Dual Watch, Digital Mode, **Diversity Black Box** Receiver

If you are looking for a wideband mobile rig black box receiver then the Icom R-2500 might be the answer.

The IC-R2500 has dual watch receive (two antennas are required) capability which allows you to receive two bands simultaneously. It covers a whopping 0.01 to 3299.999 MHz in AM, FM, WFM, SSB, CW, DV (optional UT-118 required) and P25 (optional UT-122 required) modes on the main receiver, while the subreceiver covers 50-1300MHz in AM, FM and WFM modes.

The diversity receive mode is useful for mobile operation where the received signal changes continuously. It compares the signal strength and chooses the antenna with the better signal to maintain good sound and receive quality.



The wide LCD display shows both main/ sub receiver settings in an easy-to-read symmetric side-by-side layout. The controller provides separate tuning, volume, squelch knobs and function buttons for the left (Main) and right (Sub) receivers. The LCD backlit color is selectable between amber and green for your preference.

The optional UT-118 D-STAR digital unit and UT-122 P25 digital unit provide the latest digital mode reception.

With Icom's Dynamic Memory Scan (DMS), you have a versatile memory channel management system at your command. The 1000 memory channels can be arranged by service or personal preference in the 21 memory banks. Selectively link the channels together to scan depending on your needs. Programming the memory channels and six character memory names is simple with your PC.

Other features include:

- Weather alert function (U.S.A. and Canada versions only)
- Optional DSP capability with UT-106
- VSC (Voice Squelch Control) ignores unmodulated signals or heterodynes
- IF filter selection for changing IF filter width
- Noise blanker eliminates pulse type noise (SSB, CW, AM mode only)
- FC function automatically follows an FM signal when the signal's frequency drifts BW: 6-kHz or 15-kHz • IF shift function (SSB, CW mode only)
- 30 min 2 hour auto power off timer
- Fast/slow AGC setting
- Short/long squelch delay • CTCSS/DTCS tones and duplex mode operation for
- monitoring a repeater • RF attenuator attenuates 20dB (approx.) below 1300MHz
- All IC-PCR2500 functions are available when connected to a PC
- Cloning function allows you to read/write memory contents from your PC. Sharing data with IC-PCR2500 is also possible.

This unit has now been discontinued by Icom, but Grove Enterprises still has a few units available at \$880 plus shipping and handling. Order soon before their inventory is sold out.


#### The Care and Feeding of Transmission Lines

Transmission lines are an integral part of the art of radio. Designed to carry RF power over short to medium distances with minimal loss, properly selected and installed transmission lines can be as important as radio equipment and antennas for a station's

success.

The Care and Feeding of Transmission Lines by Joe R. Hallas W1ZR, is a radio amateur's guide to understanding transmission lines. It includes an introduction to the various types of

transmission lines, key parameters of coaxial cable and balanced line types, as well as the different types of connectors. With this book, you'll learn how to select the most appropriate transmission line for an application, how to



install it, and maintenance techniques to help extend the useful life of the line.

Contents include:

- What is a Transmission Line and Why Do We Need One? What are the Types of Transmission Lines and Why So Many?
- Let's Examine Coaxial Transmission Line
- Other Types of Unbalanced Line
- Let's Examine Balanced Transmission Line
- Transmission Line Interconnections
- Determining Which Line is Best Suited for a Particular Application
- Application and Installation Notes
- Transmission Line Care and Maintenance


This soft cover, 112 pages, ARRL published book retails for \$28.00.

#### Antenna Modeling for **Beginners**

Over the last decade, computerized antenna modeling has advanced greatly with inexpensive and even free modeling software now available. Modeling, a powerful tool in amateur radio, can help you design antennas and optimize their performance.

Antenna Modeling for Beginners is an introductory guide to using modeling software for designing

and evaluating antennas. It provides a detailed introduction to EZNEC, the most popular antenna modeling program used by radio amateurs today. With this book, you'll set up basic modeling software,



evaluate and adjust pre-designed models, and create your own models. Step-by-step exercises and explanations will familiarize you with important functions and procedures along the way. As you progress, you'll discover antenna modeling is simple to learn and use!

Material in this book includes:

- Test Drive of EZNEC
- Patterns and Tables
- Building a Model From the Dipole to Inverted V
- Modifying a Model
- Building a Model Adding Ground
- Building a Model VHF Vertical Ground-plane
- Building a Model Design Examples
- Developing Reliable Models
- Testing the Model and a whole lot more.

This 176 page soft covered book from the ARRL retails for \$39. The two books mentioned above are both available from the ARRL, 225 Main Street, Newington, Connecticut 06111-1494, toll free 1-860-594-0200/ Fax:1-860-594-0259 or via their website at www.arrl.org.



When ordering or inquiring about the products mentioned in this column, be sure to tell them that you saw it in the pages of Monitoring Times magazine.

# The Best in Radio Communications

Essential Publications for Every Ham!

#### 90th Edition! It Just Keeps Getting Better!



DBOOK

NEW!

ING

th EDITIO

NEW

AN

NNA

BO

#### The ARRL Handbook—2013 Edition

The ARRL Handbook for Radio Communications is

widely recognized as being the standard reference among radio amateurs and other technologists—experimenters, engineers and students. It's filled with essential information from across the expanse of radio communication fundamentals, covering nearly every aspect of radio and antenna design, equipment construction, and station assembly. CD-ROM included!\*

#### Hardcover Book and CD-ROM. Retail \$59.95 Softcover Book and CD-ROM. Retail \$49.95

#### **Everything for the Active Ham Radio Operator!**



#### The ARRL Operating Manual—10th Edition *The ARRL Operating Manual for Radio Amateurs* is the most complete guide to Amateur Radio operating.

You'll find everything you need to know—from exploring the broad range of ham radio activities, to sharpening your on-air skills. Put your equipment to use!

#### Softcover Book. Retail \$34.95

# <complex-block><complex-block>

#### **Exciting Antenna Projects and Design!**



#### The ARRL Antenna Book—22nd Edition

The ARRL Antenna Book for Radio Communications

includes all of the information you need for complete antenna systems—from planning, to design and construction. It includes antennas from the HF low bands through VHF, UHF and microwave; fixed station, portable, mobile, maritime, satellite and more. CD-ROM included!\*

#### Softcover Book and CD-ROM. Retail \$49.95

\*System Requirements: Windows® 7, Windows Vista®, or Windows® XP, as well as Macintosh® systems, using Adobe® Acrobat® Reader® software. The Acrobat Reader is a free download at www.adobe.com. PDF files are Linux readable. The ARRL Antenna Book utility programs are Windows® compatible, only. Some utilities have additional limitations and may not be compatible with 64-bit operating systems.



# *Icom has the receivers for the experts...*

Official Amateur Radio Transceiver Supplier

BOY SCOUTS OF AMERICA®



### AND for those on the go!

# • RX: 0.150-3304.999MHz\* • AM, FM, WFM, SSB, CW • 1250 Alphanumeric

- 1250 Alphanumeric Memory Channels
- Dualwatch Receive
- 4-hour Digital Recorder

#### IC-RX7 Track Ready

- RX: 0.150-1300.0MHz\*
- AM, FM, WFM
- 1825 Alphanumeric Memory Channels
- 100 Ch/Second High Speed Scan
- Computer Programmable<sup>2</sup>
- Water Resistance Equivalent to IPX4

#### IC-R6 Pocket Compact

- RX: .100-1309.995MHz\*
- AM, FM, WFM
- 1300 Alphanumeric Memory Channels
- 100 Ch/Second High Speed Scan
- Computer Controllable<sup>1</sup>

#### **Information & Downloads**

RECEIVERS AMATEUR TOOL KIT COMIC BOOKS VIDEOS WWW.ICOMAMERICA.COM Electronic advertisements feature active links for each radio.



\*Frequency specs may vary. Refer to owner's manual for exact frequency specs. <sup>1</sup>Optional CT-17 required. <sup>2</sup>Optional CS-RX7 required. ©2013 Icom America Inc. The Icom Iogo is a registered trademark of Icom Inc. All specifications are subject to change without notice or obligation. 30807